




Idaho Weather and Climate Outlook IDWR Briefing, Mar 8th 2012 Troy Lindquist, NOAA National Weather Service

Snowpack Recent Temperature and Precipitation Anomalies La-Nina Status Three Month Climate Outlook Forecast for next 7 days

Visible Satellite

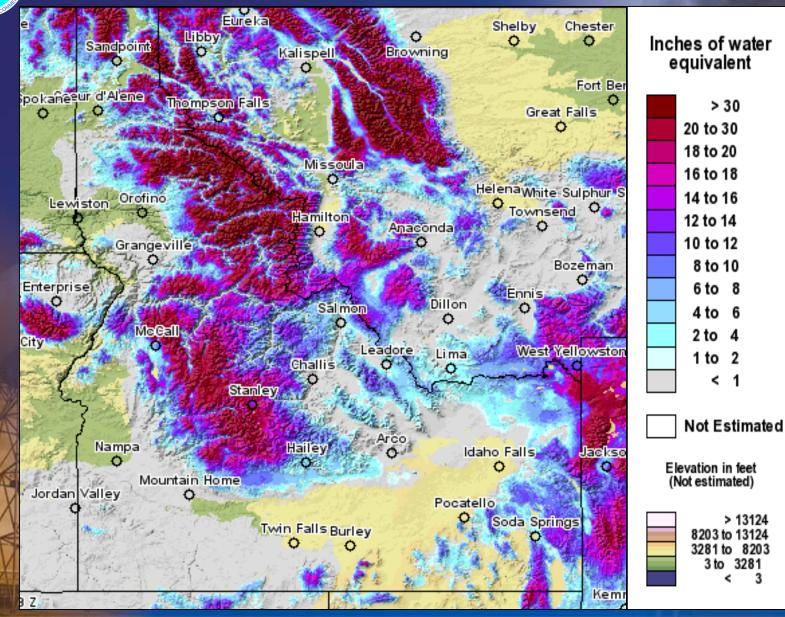


KBOI Skewt Thu 12:00Z 08-Mar-12

Snow Water Equivalent Mar 6th, 2012

INAA

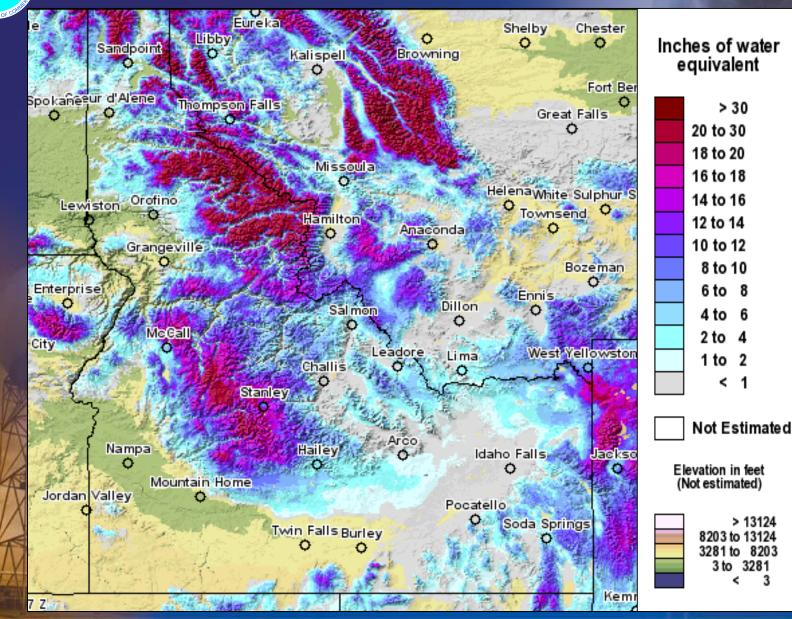




Snow Water Equivalent Feb 6th, 2012

1088

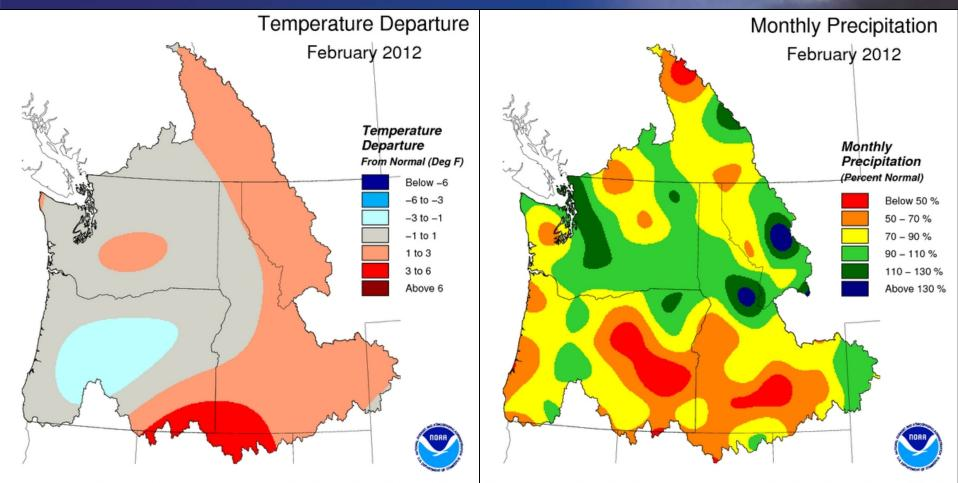






Temperature and Precipitation Anomalies February 2012





Creation Time: Wed, Mar 7, 2012

Northwest River Forecast Center Creation Time: Wed, Mar 7, 2012

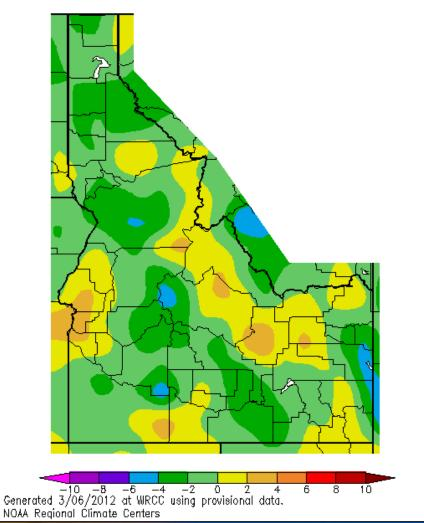
Northwest River Forecast Center



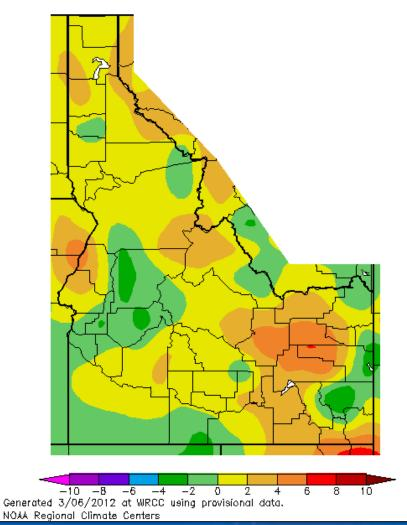
30 day Temperature Anomalies (February 5 through March 5)



Av. Max. Temperature dep from Ave (deg F) 2/5/2012 - 3/5/2012



Av. Min. Temperature dep from Ave (deg. F) 2/5/2012 - 3/5/2012

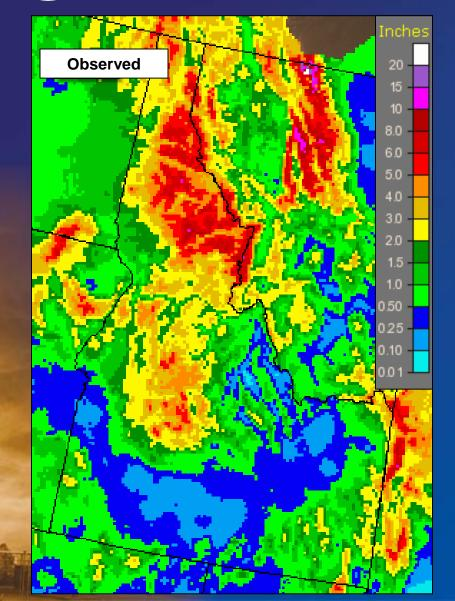


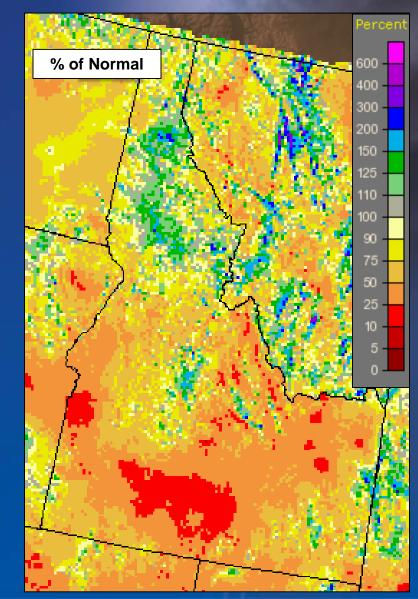


30 Day Precipitation

(February 5 through March 5)

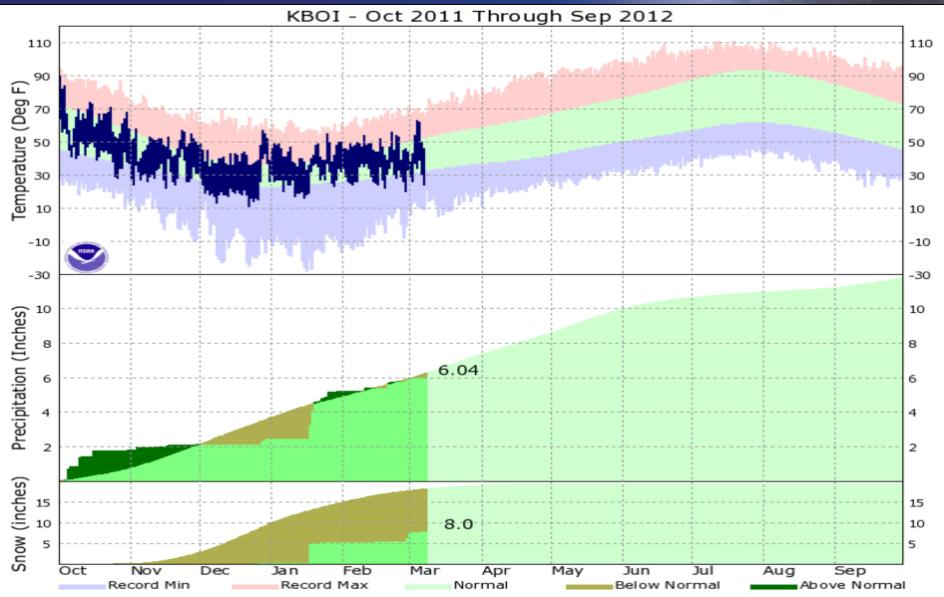






Temperature and Precipitation at Boise

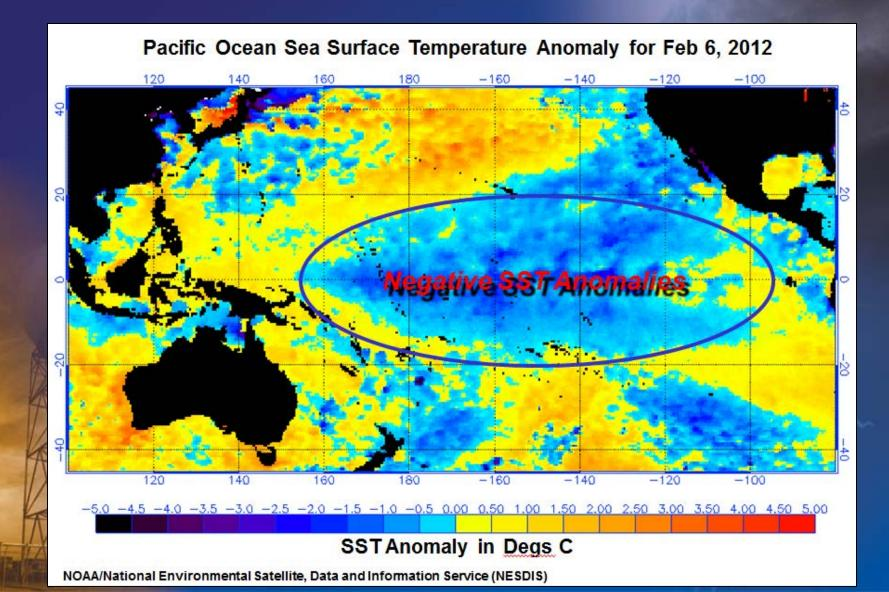






La-Nina Continues

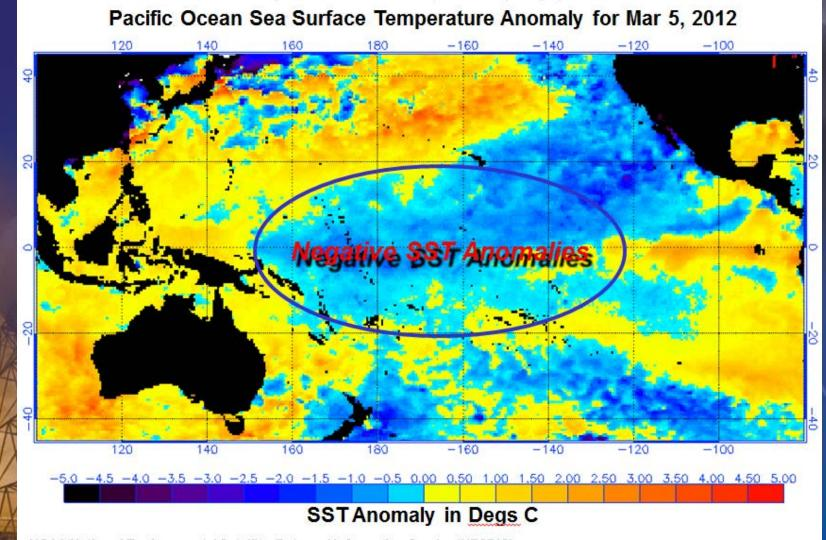






La-Nina Continues





NOAA/National Environmental Satellite, Data and Information Service (NESDIS)







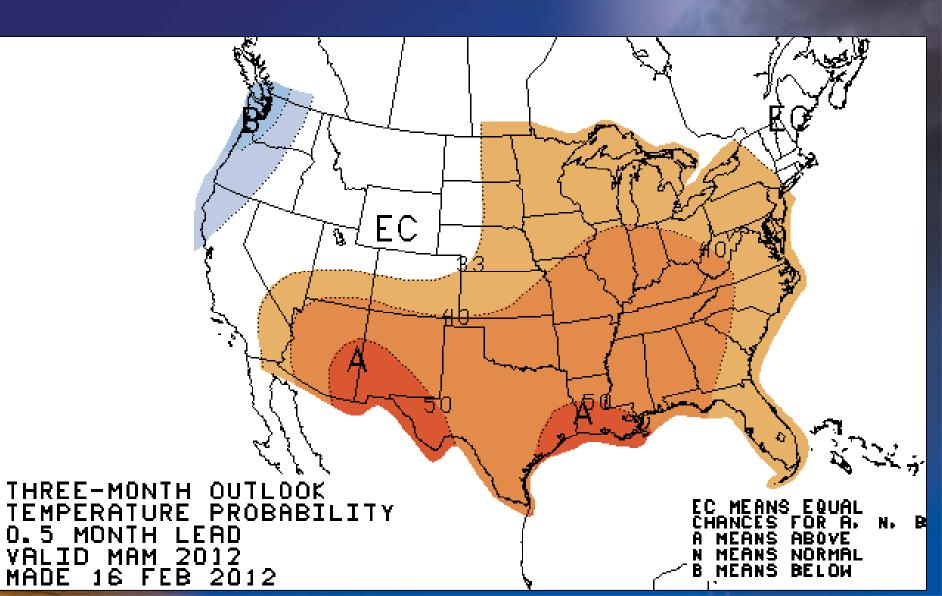
- La Nina has peaked across the equatorial Pacific
- Equatorial SST and atmospheric circulation anomalies remain consistent with La Nina
- SST have warmed considerably across the eastcentral and eastern Pacific Ocean in the last couple of weeks.

La Nina is expected to transition to ENSO-neutral conditions March through May.



Temperature Outlook Mar-Apr-May

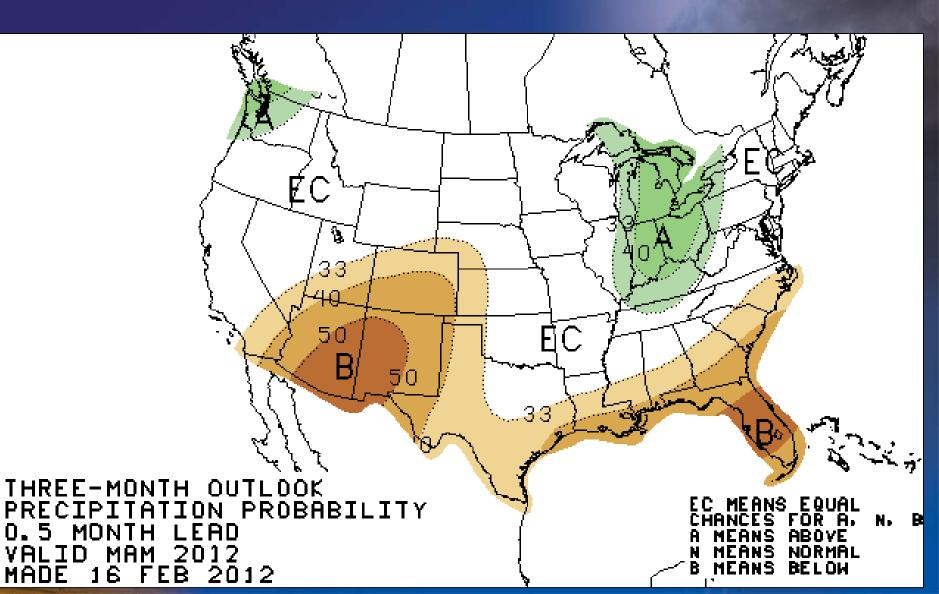




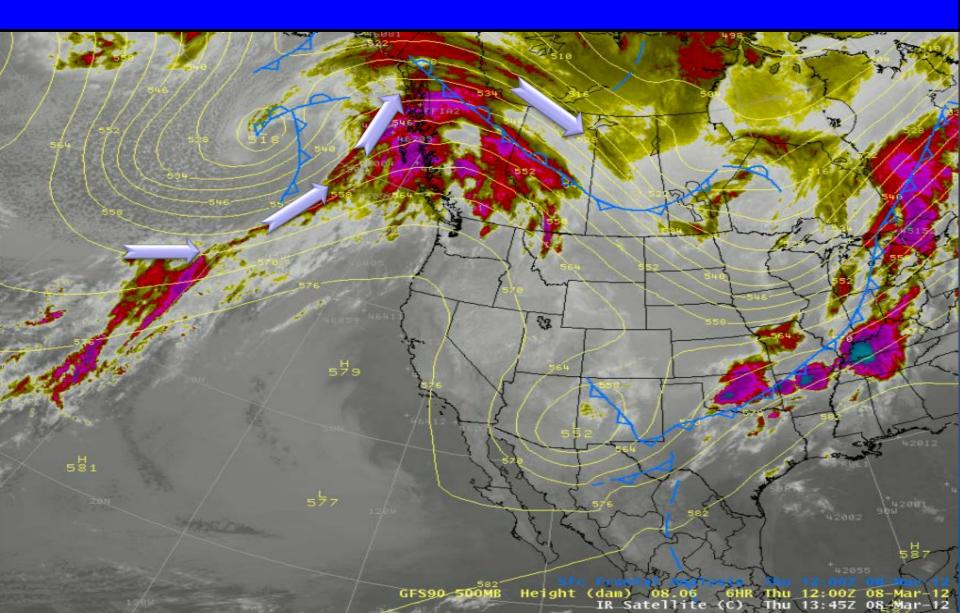


Precipitation Outlook Mar-Apr-May

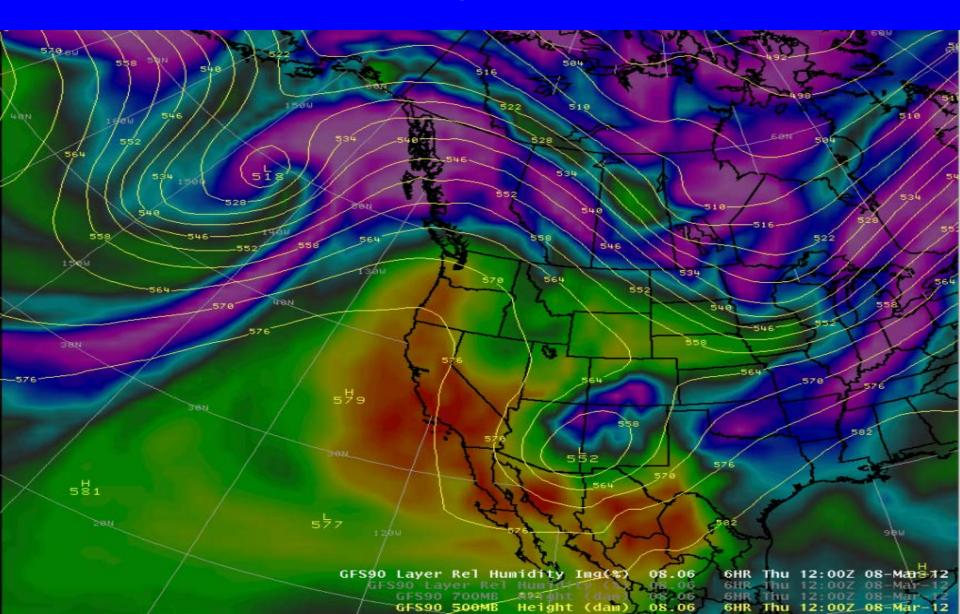




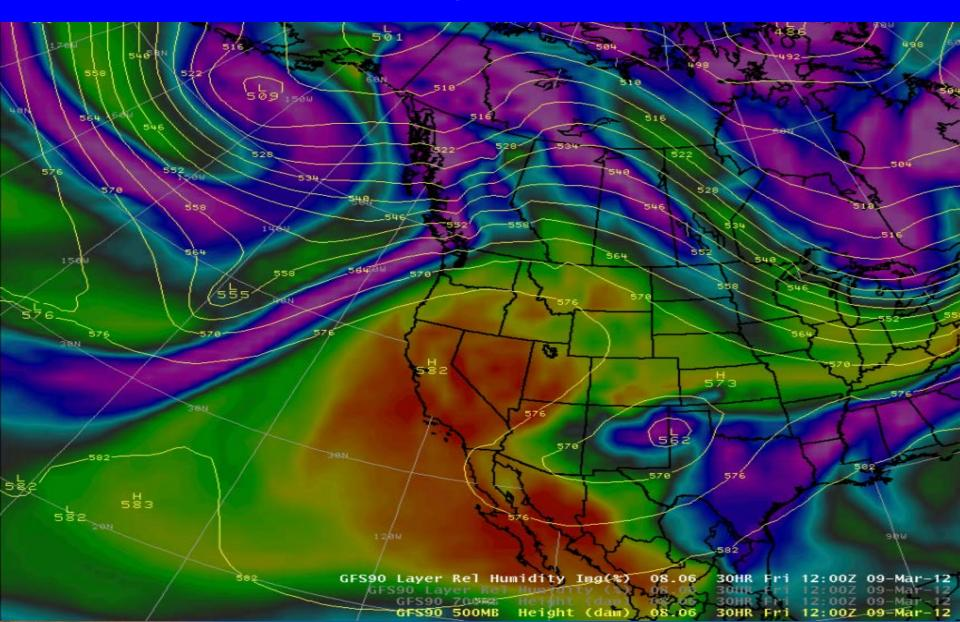
Thursday - Mar 8th IR Satellite Imagery / 500 mb heights



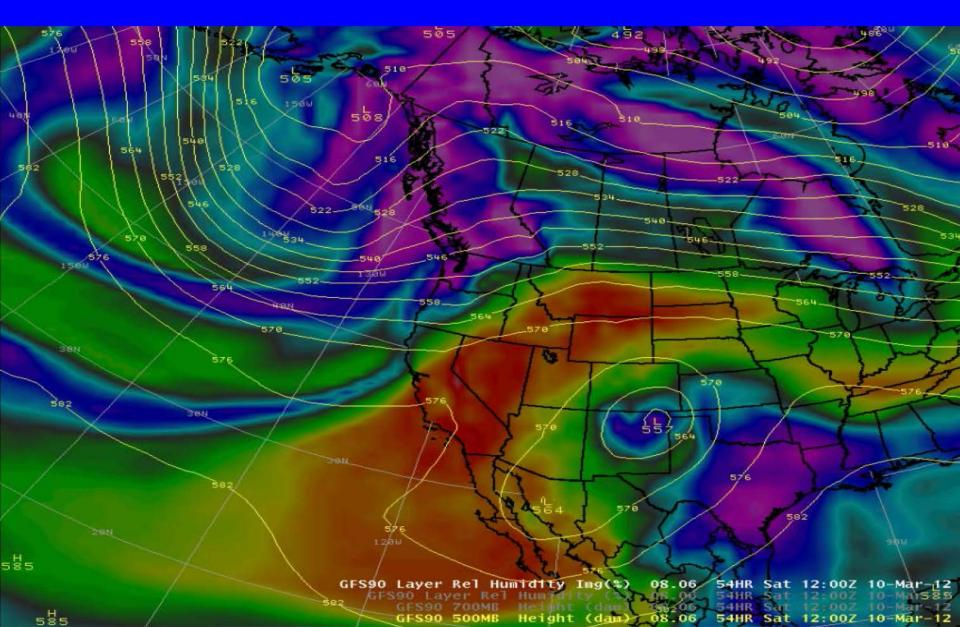
Thursday, March 8th (Morning) 500 mb heights / moisture



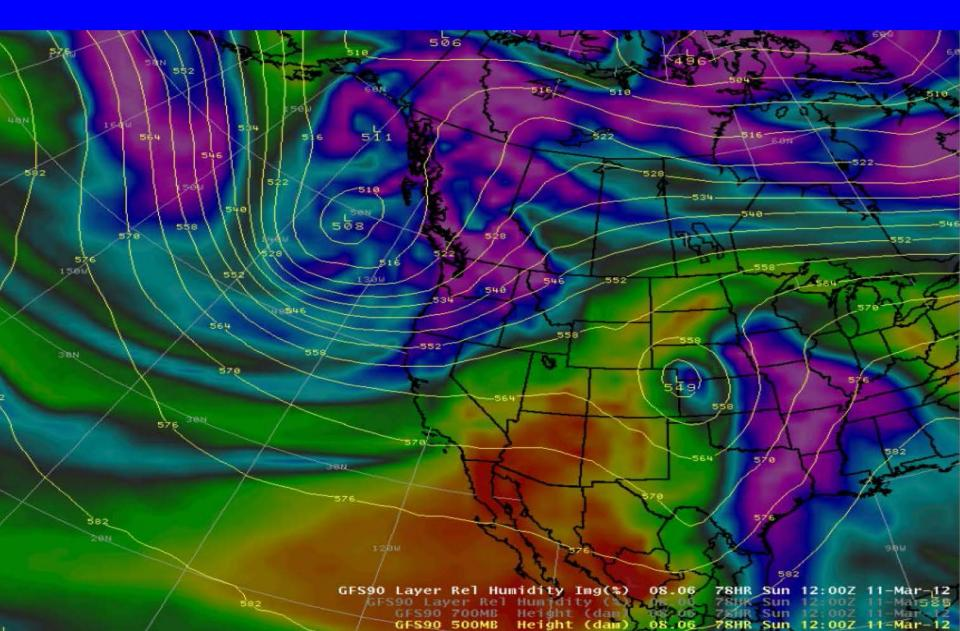
Friday, March 9th 500 mb heights / moisture



Saturday, March 10th



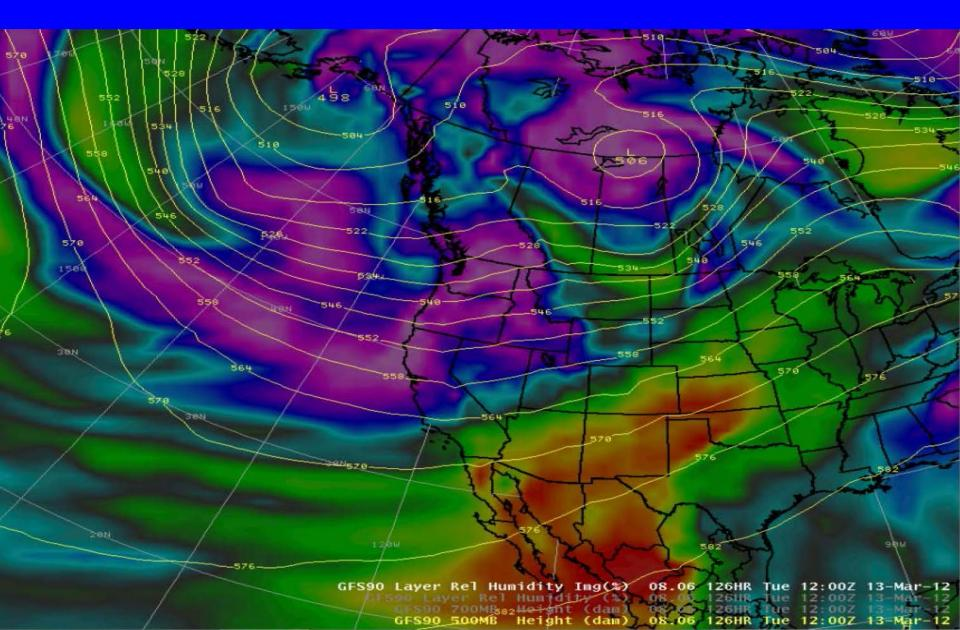
Sunday, March 11th



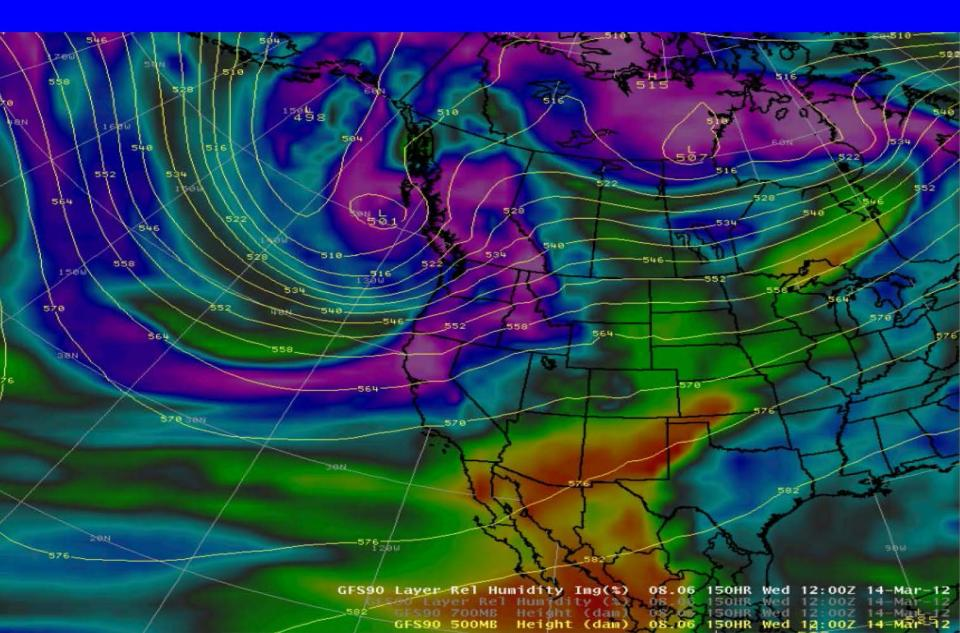
Monday, March 12th

-584 ŕε 55. BAN C. 90 Layer Rel Humidity Ing(%) 08.06 102HB Mon 12:00Z 12-Mar-12 GFS90 Layer Rel Humidity (%) 08.06 102HB Mon 12:00Z 12-Mar-12 GFS90 709MB Height (dam) 08-06 102HR Mon 12:00Z 12-Mar-12 GFS90 500MB Height (dam) 08-06 102HR Mon 12:00Z 12-Mar-12 GFS90 Layer Rel Humidity Ing(%)

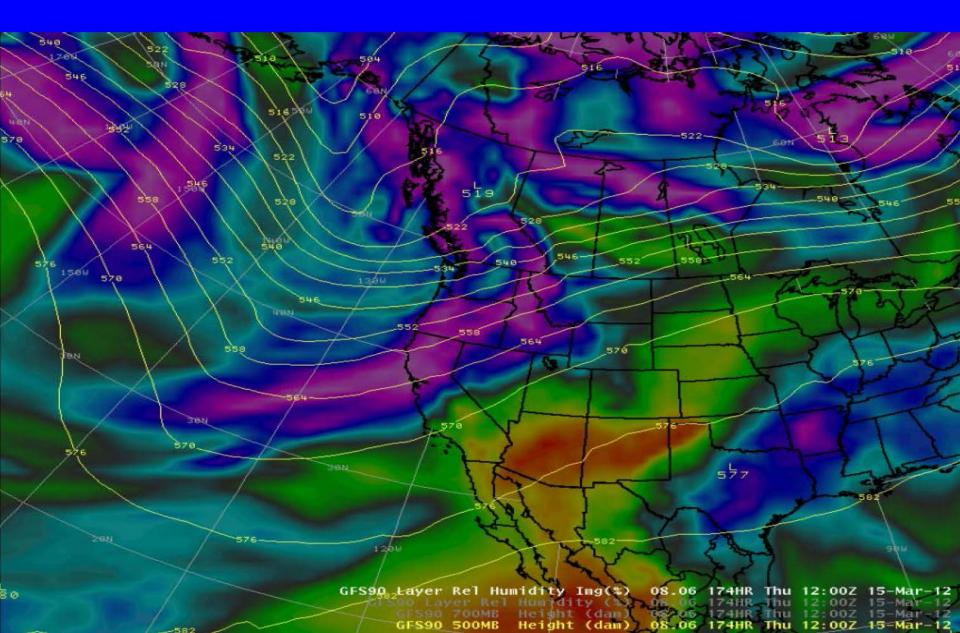
Tuesday, March 13th



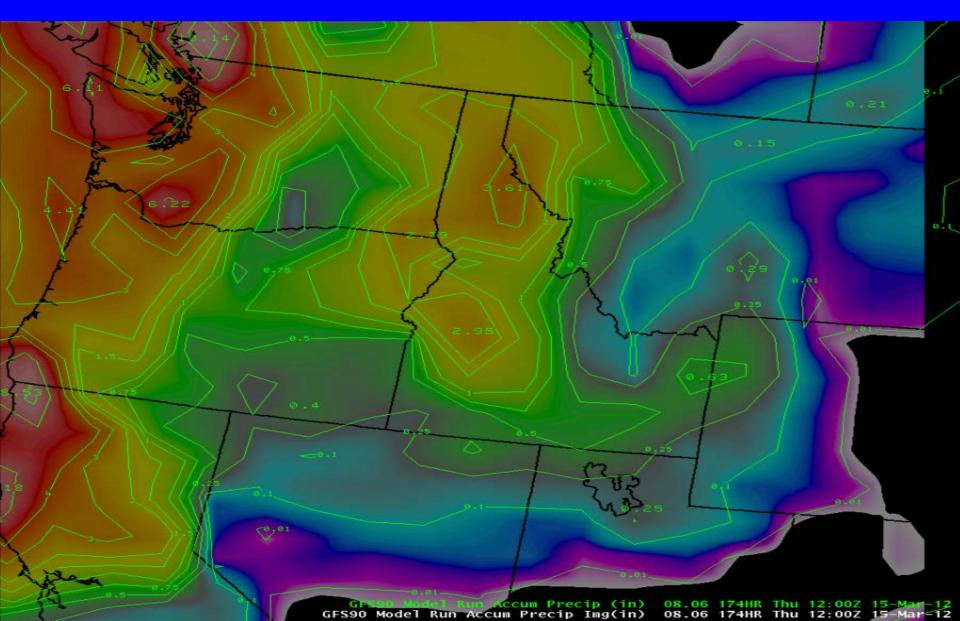
Wednesday, March 14th



Thursday, March 15th



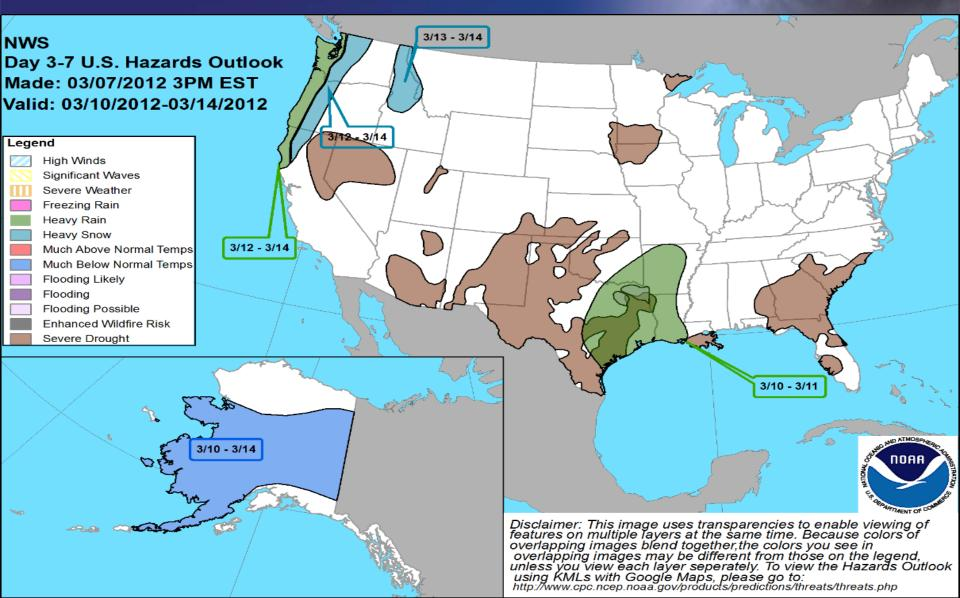
Total Precipitation Ending Thursday Morning, March 15th





Hazards Outlook







Trend Next Week







Current Information on the Web



Northwest River Forecast Center Water Supply Forecasts Archive Data/Normals Rankings Adjustments Verification Verify All Years Help Close March 2012 Water Supply Briefing (Posted: Wednesday, February 8, 2012 to Saturday, March 10, 2012) The next schedule water supply briefing will be held on Thursday, March 8th at 10:00 am Pacific Time. Click here for more information. Water Supply Forecasts (DWRI1) CLEARWATER - DWORSHAK DAM — 30yr Normal **CLEARWATER - DWORSHAK DAM** Forecasts for Water Year 2012 - ESP10 10% Period APR to JUL -- Water Year 2012 Ensemble Date: 2012-03-05 Issue Date: 2012-03-06 - ESP10 50% 4000 - ESP10 90% Official Forecast with 10 days of QPF Forecasts Are in KAF 3800 Forecast % 30 Year 90 % 3600 Period 50 % Average 10 % Average APR-SEP 2237 2603 93 2992 2803 3400 APR-JUL 2121 2452 93 2843 2644 JAN-JUL 2847 3192 90 3638 3547 3200 KAF with 3 days of QPF 3000 Volumes, **APR-SEP** 2293 2632 3068 2803 94 2800 APR-JUL 2157 2490 94 2909 2644 JAN-JUL 2818 3093 3572 3547 87 Seasonal S with 0 days of QPF APR-SEP 2252 2637 94 3082 2803 2200 APR-JUL 2119 2469 93 2922 2644 JAN-JUL 2819 3093 3571 3547 87 2000 Nove the mouse over the desired "Forecast Period" to display a graph. 1800 1600 30yr Normal -- 2644 KAF 1400 ост NOV DEC JAN FEB MAR APR MAY JUN JUL AUG SEP OCT

Most Recent Forecast for ESP10: 03/05/2012

Month

Created: 03/06/2012 01:40 PST



Current Information on the Web



www.weather.gov/boise

www.nwrfc.noaa.gov

www.cbrfc.noaa.gov