RECEIVED JUN 1 4 2005 Department of Water Resources

Jeffrey C. Fereday (Idaho State Bar # 2719) Michael C. Creamer (Idaho State Bar # 4030) GIVENS PURSLEY LLP 601 Bannock Street, Suite 200 P.O. Box 2720 Boise, ID 83701-2720 Telephone: (208) 388-1200 Facsimile: (208) 388-1300

Attorneys for Idaho Ground Water Appropriators, Inc.

BEFORE THE DEPARTMENT OF WATER RESOURCES

OF THE STATE OF IDAHO

IN THE MATTER OF DISTRIBUTION OF WATER TO WATER RIGHT NOS. 36-02356A, 36-07210 AND 36-07427 IGWA'S RESPONSE TO DIRECTOR'S JUNE 7, 2005 ORDER REGARDING REPLACEMENT WATER PLAN (BLUE LAKES DELIVERY CALL)

Idaho Ground Water Appropriators, Inc. ("IGWA"), through its counsel Givens Pursley LLP and on behalf of its ground water district members, Magic Valley Ground Water District ("MVGWD") and North Snake Ground Water District ("NSGWD") (collectively the "Ground Water Districts"), hereby files this Response ("Response") to Director's June 7, 2005 Order Regarding IGWA's Replacement Water Plan ("June 7th Order") in this matter.

INTRODUCTION

On May 30, 2005, IGWA, on behalf of its members MVGWD and NSGWD, filed a

Replacement Water Plan that proposed to implement actions in 2005 that would produce steady state and transient reach gains to the Devils Washbowl subreach of the Thousand Springs Reach ("TSR") of the Snake River sufficient to satisfy the Director's the Director's May 19, 2005 Order

responding to the Blue Lakes Trout Farm, Inc. Delivery Call ("Delivery Call Order"). These proposed actions included providing a surface water supply for irrigation of up to 9,369 ground water-irrigated acres within the NSGWD ("Conversions") and a substitute supply of water to Billingsley Creek water users. Delivery of surface water to the Conversions through the North Side Canal will directly offset ground water depletions associated with irrigation of Conversions. Delivery of surface water through the North Side Canal to the Conversions and to the head of Billingsley Creek via the Sandy Pipeline Project also will result in incidental recharge to the aquifer from canal scepage and scepage from the Sandy Pipeline Ponds. The proposed actions also included a voluntary curtailment of ground water irrigation of up to ten percent of the ground water irrigated acres in the two Ground Water Districts in 2005 and, where feasible, opportunistic recharge actions.

The Director's June 7 Order denied any credit for canal seepage and voluntary curtailments and significantly limited credit for Conversions. Based on the information reviewed by the Department, the June 7 Order credited the Ground Water Districts with only 5.3 cfs of the 10 cfs steady state benefits to the Devils Washbowl subreach required by the Delivery Call Order. The June 7 Order also required the Ground Water Districts, by June 14, 2005, to "identify specific actions in 2005 in addition to the steady state replacement water provided by the existing ground water to surface water conversions that will provide the full 10.0 cfs of replacement water in the Devils Washbow! [subreach] at steady state conditions..." Order at 14-15.

This Response is intended to comply with the above requirement by clarifying the additional ground water rights that are appurtenant to the Conversions previously tabulated in Attachment B of the Replacement Water Plan. This Response also provides documentation of

those acres within the Ground Water Districts that as of June 14, 2005 have been specifically identified as voluntary curtailments for 2005 ("Curtailment Acres"). These identified Curtailment Acres either were irrigated in 2004 or were not irrigated in 2004 as part of an approved mitigation plan (i.e., the March 15, 2004 Agreement—calling for at least 3,000 idled acres in MVGWD in 2004).

For the record, the Blue Lakes Delivery Call was filed immediately before the irrigation season commenced, and the Delivery Call Order was issued a full month into the irrigation season and has required, in literally a matter of days, the preparation of detailed documentation of historical water sources and irrigation practices across hundreds of thousands of acres of land together with complex analysis using the ESPA model. Such documentation has never been previously required, generated or maintained by the Ground Water Districts or the Department. There are no guidelines, formats or templates that the Ground Water Districts may use to anticipate what information the Department might require, or to expeditiously implement or document actions on the scale required here.

Moreover, the Director's position has been that because the Blue Lakes Delivery Call is a contested case proceeding, neither he nor his staff will provide the Ground Water Districts with an indication of what specific documentation might be required or in what format, or how that documentation might be reviewed by the Department, or what standards might apply in that review, or how the Ground Water Districts' actions would be overseen and administered by the Department. Given the shortness of time, and the lack of any guidance in the matter, the Ground Water Districts have been severely handicapped in being able to compile and submit relevant information. The Ground Water Districts object to the unreasonable demands and limitations

being imposed on them by the lateness of the Delivery Call and resulting orders, and reserve the right to supplement this Response as additional documentation is obtained.

CONVERSIONS FROM GROUND WATER IRRIGATION TO SURFACE WATER IRRIGATION

Attachment B filed with the Replacement Water Plan inadvertently omitted a full listing of all of the ground water rights appurtenant to the Conversions. <u>Attachment 1</u> to this Response provides a complete listing of the ground water rights appurtenant to the Conversions.

The Additional ground water rights contained in <u>Attachment 1</u> were researched in the IDWR water rights database to determine the following: 1) whether the rights addressed the same point of diversion as the originally submitted right, 2) the additional acreage permitted to be served by the rights, and 3) whether the rights were supplemental to surface water supplies from the North Side Canal company. Permitted acreage for rights that were noted as supplemental was reduced by a factor of 0.3 consistent with the methodology used in the Director's June 7th Order. IGWA reserves the right to contest the methodology used by the Director in factoring acreage served by supplemental rights. Based on this database analysis, it was determined that a total of 6,896 acres of converted land that had originally been served only with ground water qualify as Conversions under the June 7th Order.

In 2004 a total water supply of 31,137 acre-feet was provided to the existing conversions. Prorating this supply to the 6,896 acres of ground water-only lands results in a total water supply of 22,971 acre-feet for those lands.

Seepage losses from the North Side Canal were explicitly represented in the development and calibration of the new ESPA model, as described in Water Budget Design Document DDW-20 (Contor, 2004). In DDW-20, Contor cites an article by Dreher and Tuthill (1999) acknowledging that virtually all of the water lost to canal seepage becomes recharge to the aquifer.

The Director acknowledged a relationship between seepage from the North Side Canal facilities and spring discharge from the aquifer in Paragraph 23 of his May 19th Amended Order regarding Rangen.

The documentation of the Conversion Scenario (IWRRI Technical Report 05-003c; Contor, et. al., 2005) states that the aquifer benefit from supplying surface water to ground water conversions was assumed to equal the entire volume of surface water supply. All water supplied in excess of the net ground water extraction being replaced was assumed to become incidental recharge. This is consistent with discussions and decisions made by the Eastern Snake Hydrologic Modeling Committee providing guidance to the IWRRI modelers.

The pro-rated water supply of 22,917 acre-feet available to the 6,896 acres of validated conversions was input to the spreadsheet tool developed by IWRRI for steady-state analysis of conversions. This produced a steady-state reach gain to the Devils Washbowl – Buhl subreach of 11.9 cfs.¹

The June 7 Order states that "[w]ells that once provided water to the conversion acres must be disabled so water cannot be diverted from the wells or, alternatively, a means of accounting employed, as approved by the Watermaster of Water District No. 130 and the Department that will prevent diversion of the ground water replaced by surface water and to prevent delivery of ground water to the conversion acres." June 7 Order at 14. As the June 7 Order recognizes, the on-the-ground plumbing and metering of wells, particularly those which serve as the point of diversion for multiple ground water rights is complex. Simply disabling a

¹ The same rationale for accounting for canal seepage for the Conversions should apply to water delivered to the Sandy Pipeline Project. IGWA objects to the Director's denial of credit for these delivery losses.

well may prevent pumping to irrigate non-converted acres. And power records are not necessarily a good indication of whether a well (or replacement surface water) is being pumped or well water is being pumped to Conversion Acres. Rather than attempt to assume what kind of accounting methodology would be acceptable to the Watermaster and the Department, the Ground Water Districts will cooperate with the Watermaster and the Department to develop an appropriate accounting methodology.

The Ground Water Districts do not believe, however, that the accounting methodology should prohibit any ground water diversion under a decreed primary ground water right to supplement a the surface water supply on the Conversions. Rather the accounting methodology should track whether and to what extent ground water is used as a supplemental supply and reduce any credit afforded the affected Converted Acre accordingly. To do otherwise will severely impair the ability of the to enroll any additional acres in conversion projects under programs initiated by the Ground Water Districts or any other entity under programs such as the State's Strawman Proposal. It also will certainly result in the disenrollment or non-participation of existing conversions in NSGWD in 2005 and future years. Because the Ground Water Districts' 2005 actions will more than meet the 10 cfs requirement (*i.e.*, 17.7 cfs steady-state), it is appropriate to allow for an after-the-fact accounting of credits for Conversions to incorporate supplemental use of wells.

VOLUNTARY CURTAILMENT

The June 7 Order held that "no replacement credit is recognized for future, voluntary alternative curtailments that have not yet been identified." Again, because of the shortness of time provided by the Delivery Call and resulting orders, and the magnitude of the task of working with landowners to identify acres to be removed from ground water irrigation in 2005,

that documentation was not available when the Replacement Water Plan was filed. <u>Attachment</u> <u>2</u> and <u>Attachment 3</u> hereto contain documentation that has been compiled *as of June 14, 2005* of those voluntary curtailments that are being implemented in the Ground Water Districts in 2005. Landowners are continuing to meet with Ground Water District personnel to provide curtailment documentation for their farms and that documentation will be forwarded to the Department as it is obtained.

<u>Attachment 2</u> consists of a spreadsheet documenting Curtailment Acres identified to date in the NSGWD, together with FSA maps showing the locations of Curtailed Acres on each farm. NSGWD has requested a certification from each participating landowner that the Curtailed Acres were irrigated with ground water in 2005.

Attachment 2 documents 1,987 Curtailed Acres in NSGWD, of which 1,344.6 acres will not be irrigated with any water source in 2005. NSGWD has not had sufficient time to confirm whether, or the extent to which, ground water rights might be deemed supplemental to the remaining Curtailed Acres. Therefore, solely for purposes of this Response, and without admitting that ground water is or is not supplemental to surface water on such acres, the 642.4 acres have been assumed to be supplemental (i.e., credited at the rate of 0.3 acres/Curtailed Acre) for purposes of ESPA model simulations of steady state reach gain impacts associated with the Curtailed Acres. This produces an equivalent dry-up in NSGWD of 1,538 acres, or approximately 1.8% of the modeled NSGWD ground water-irrigated acres.

Again because of the shortness of time the Ground Water Districts have had to compile and analyze this information, which precludes model runs based on actual locations of Curtailed Acres, it has been assumed that the Curtailed Acres in NSGWD are evenly distributed. With these assumptions, the ESPA model indicates that the Curtailed Acres documented in <u>Attachment 2</u> to this Response will produce approximately an additional 1.6 cfs of steady-state reach gain in the Devils Washbowl subreach.

<u>Attachment 3</u> contains copies of Commitments to Curtail Pumping in Water District 130 that have been obtained by the MVGWD from landowners *as of June 14, 2005*. These Commitments document Curtailed Acres in MVGWD that either were irrigated in 2004 or were not irrigated in 2004 because they were part of MVGWD's "water bank" in 2004 for purposes of complying with MVGWD's commitment in the March 15, 2004 Agreement to idle at least 3,000 ground water-irrigated acres during the 2004 irrigation season.

<u>Attachment 3</u> documents commitments to idle 6,755 acres of ground water-irrigated lands in the MVGWD in 2005. This is 7.1% of modeled acres in the MVGWD. Because of the shortness of time the Ground Water Districts have had to compile and analyze this information, which precludes model runs based on actual locations of Curtailed Acres, it has been assumed that the Curtailed Acres in MVGWD are evenly distributed. With this assumption, the ESPA model indicates that the Curtailed Acres documented in <u>Attachment 3</u> to this Response will produce approximately an additional 4.2 cfs of steady-state reach gain in the Devils Washbowl subreach.²

OPPORTUNISTIC RECHARGE

1

The Replacement Water Plan proposed that the Ground Water Districts "may participate in 'opportunistic,' targeted recharge activities in 2005 if and as water may be available under existing water rights to be delivered to approved recharge sites." Replacement Water Plan at 6. The June 7 Order stated that "[n]o replacement credit is recognized for *ad hoc* or ordinary NSCC operation activities that result in opportunistic recharge." June 7 Order at 14. The Ground Water

² Copies of the spreadsheets summarizing the above simulations will be forwarded to the Department on CD as soon as they are received by counsel for IGWA.

Districts do not read this to mean that the Director will not give credit for ground water recharge that they facilitate at approved recharge sites using valid water rights authorized for use in ground water recharge. If that is not a correct understanding, the Ground Water Districts request clarification from the Director of whether, when, where and how ground water recharge might be undertaken by a ground water districts as a mitigation activity.

SUMMARY

The proposed 2005 actions produce a simulated steady-state reach gain to the Devil's Washbowl subreach of 17.9 cfs which is more than sufficient to meet the requirements of the Director's May 19, 2005 Delivery Call Order. The Replacement Water Plan should be approved. DATED this 14th day of June, 2005.

GIVENS PURSLEY LLP

Michael C. Creamer Attorneys for Idaho Ground Water Appropriators, Inc.

CERTIFICATE OF SERVICE

I hereby certify that on this 14th day of June 2005, I served a true and correct copy of the foregoing by delivering the same to each of the following individuals by the method indicated below, addressed as follows:

Mr. Karl J. Dreher Director Idaho Department of Water Resources 322 East Front Street P.O. Box 83720 Boise, ID 83720-0098	U.S. Mail Facsimile Overnight Mail X Hand Delivery E-mail
Gregory Kaslo Blue Lakes Trout Farm P.O. Box 1237 Twin Falls, ID 83303-1237	XU.S. Mail Facsimile Overnight Mail Hand Delivery E-mail
Daniel V. Steenson, Esq. Ringert Clark, Chartered 455 S. Third Street P.O. Box 2773 Boise, ID 83701-2773	X U.S. Mail Facsimile Overnight Mail Hand Delivery E-mail
Roger D. Ling, Esq. Ling, Robinson & Walker 615 H St. P.O. Box 396 Rupert, ID 83350-0396	X U.S. Mail Facsimile Overnight Mail Hand Delivery E-mail
James C. Tucker, Esq. Idaho Power Company 1221 West Idaho P.O. Box 70 Boise, ID 83707	X U.S. Mail Facsimile Overnight Mail Hand Delivery E-mail
James S. Lochhead, Esq. Adam T. Devoe, Esq. Brownstein Hyatt & Farber, P.C. 410 17th Street Twenty-Second Floor Denver, CO 80202	X U.S. Mail Facsimile Overnight Mail Hand Delivery E-mail

Cindy YenterXU.S. MailWatermaster – Water District 130FacsimileIdaho Department of Water ResourcesOvernightSouthern Regional OfficeHand Deli1341 Fillmore Street, Suite 200E-mailTwin Falls, ID 83301-3380Facsimile

Frank Erwin Watermaster – Water District 36 2628 South 975 East Hagerman, ID 83332

A	U.S. Man
	Facsimile
	Overnight Mail
	Hand Delivery
	E-mail
_ X	U.S. Mail
	Facsimile
	Overnight Mail
	Hand Delivery
-	E-mail

Man

Michael C. Creamer

ATTACHMENT 1

Projects c	nline in 2003			1		,			<u> </u>		
					tot wr cfs	tot_wr_acres	İ	alloted shs	Iride		line
				~				by feet			
100073	36-07156	VADER ORVALE	539-4790 Ron Smith op	07S 14E 19 NESENE	2.56	190.0		2.5	Tracy's	13-W	43
100078	36-07569	VEENSTRA, FRANK/ V & L DAIRY	837-6201	07S 14E 21 NENESW	6.02	302.0		6.04	Tracy's	3-X-33	48
100071	36-07666A	VEENSTRA, FRANK	837-6201	07S 14E 17 SESENE	1.64	60.0		1.2	Tracy's	12-X-4	46
100064	36-07341	VEENSTRA, FRANK; WELLARD, LARRY	837-6201	07S 14E 04 SWSWNE 2	2.06	22.0		2.54	Tracy's	2-X-33 & 1-X-33	45 & 47
100829	36-02412C 36-16158, 36-16161, 36-16160, 36-16163	CANYONSIDE DAIRY	324-7147 Adrian	09S 15E 01 NENWSW	5.14	550.0		5.14	Week's	38-N-10	18
100830	36-02412C 36-16158, 36-16161, 36-16160, 36-16163	CANYONSIDE DAIRY	324-7147 Adrian	09S 15E 01 SENWNW 4	0.00	0.0	2nd div	see above	Week's	38-N-10	18
100831	36-02412C 36-16158, 36-16161, 36-16160, 36-16163	CANYONSIDE DAIRY	324-7147 Adrian	09S 15E 02 SENWSE	0.00	0.0	3rd div	see above	Week's	38-N-10	18
100518	36-07352	JEROME CHEESE/DAVIS FAMILY IDAHO	731-1615 Rex	08S 15E 25 NWSWNW	2.05	151.0		2.00	Week's	4-S-coulee	25 26
100514	36-07617	JEROME CHEESE/DAVIS FAMILY IDAHO	731-1615 Rex	08S 15E 23 SENWSE	10.00	214.0		3.9	Week's	22-J-coulee	26
100509	36-02290	DIMOND, GARY B & RUTH P	536-2022	08S 15E 20 NWNW	1.87	101.0			Week's	18-S-19	31
100083	36-07260A 36-07368A, NORTHSIDE CANAL SHARES	VERBREE JR. JACK	539-1797	07S 14E 23 NENWNE	1.40	120.0		***	1		
100468	36-02426 36-10044	CONNOR, KEITH A	536-6208	08S 14E 35 SWSESE	1.47	124.0		0.63	Week's	37-S-23	30
					34.21	1834.00		25.07			
							.	<u> </u>	: 		
***	Have ability to use conversion water but have a lot of their or	wn shares and have not had to use any conversion	water	i				i			•
-										·	
											4
	· · · · · · · · · · · · · · · · · · ·	Flood Control sites	_ /		-						
		PC-C POND		09S 20E 28	0.00			- 1			
		C-17 POND		09\$ 20Ē 28	0.00						· -
		C-32 POND		09S 20E 29	0.00		L			+	
		C-53 POND		09S 20E 29	0.00						i
	· · · · · · · · · · · · · · · · · · ·	F POND		09S 19E 14	0.00						
		J-3 POND		09S 19E 15	0.00			· · ·			
· ·		N-34 POND		09S 19E 16	0.00		<u>; </u>	+			
		7-11 POND		098 19E 17	0.00						
		Z POND		06S 13E 14	0.00	—			-		
		VISSER POND		06S 14E 32	0.00	ļ					——
		ERWIN POND		06S 14E 32	0.00	<u></u>				<u> </u>	
		DUCK X-1 POND		07S 15E 34	0.00						· • •
	<u> </u>	SUGARLOAF	_	08S 18E 26			·			·	- · · ·
		VERBREE W-37		07S 14E 25							· · ·
		JANSS W-40		07S 14E 26					<u> </u>	<u> </u>	
		SOUTHFIELD POND		08S 14E 13		<u> </u>			·	+	
L		SANDY PIPELINE		08S 14E 05	32	1600)	<u> </u>	<u> </u>		

										1		
Projects	online in 2004					fot um ofe	tot wracres		alloted shs	ride	i	line
	-						od for		by feet	nue		
100541	36-02087K	36-2113K,2161K,2289M,2311K,2500K,2614K,7307K,7362K,7477K,7806K,7779K,7832K,10225K,15169	K & W DAIRY	324-7147 Adrian	08S 15E 32 NENWNW	12.00	1010.0			Week's	30-1-8	15
100127	36-07207A	36-7860, 36-7794	RUBY, KENNETH E		07S 15E 29 NWNENE	2.67	134.0		2.67	Clapp's	10-X-03	6
00035	37-07805	37-7247, 37-7388, W/NSCC	BORCHARD, JOHN	543-6677	06S 14E 32 SWSE	4.18	304,0		4.18	Tracy's	11-X-30	38
0036	37-07343		RAVENSCROFT, BRYAN	837-4936	065 14E 32 NESENW	1.80	90.0		1,8	Tracy's	1-X-15	49
0181	36-02294	36-02546, 36-14394	BOLICH, RODNEY E & STANLEY D	324-4146	07S 18E 31 SENESW	9.02	640.0	1/2 done in 2005	8	Seiberling's	9 P & 33-6	52 & 53
01073	36-02444	36-07150	HUETTIG BROTHERS	829-5257 Larry	10S 20E 15 SWSESE	3.60	160.0			Sear's	A-4	54
0497	36-07576		BRANDSMA DAIRY	536-6620 Hill or 280-1160 Bruce (op)	08S 15E 13 NESESW	2.80	140.0			Young's	37-S-19	2
0535	36-07214		ANDERSON, KENNETH C	538-6273	08S 15E 30 SWSESW	2.45	144.0			Week's	38-5-23	13
0624	36-14649	36-07904 - 36-14649 WAS BY COMBINING 26-2330 AND 36-2331	BENEDICTINE MONKS OF IDAHO INC		08S 17E 25 NENESW	6.17	425.0		6.17	Worthington's	1115-H & 116-H	98.10
0644	36-02359		HENRY FARMS	324-8035 Robert	08\$ 18E 34 NESENW	0.00		did not do				
0891	36-02513	36-15163	HENRY FARMS	324-8035 Robert	09\$ 18E 12 NWNWNE	4.00	286.0		2	Worthington's	3-F	
0538	*36-02493D	36-07681	FLEMING, BILL C & PAMELA		08S 15E 31 NWSESE	0.00		did not do		-		<u> </u>
561	36-07342		JOHNSON JR, ELMER & JUDY	536-2131	08S 15E 35 SWSWNW	3.12	231.0			Week's	28-J-8	2
0201	36-07714A		DEWIT, NEIL & MELINDA	536-6291 Tony	08S 15E 27 NENENW	2.79	120.0		5.69	Vieekis	4-J-10	2
)524		36-04062, NORTH SIDE CANAL CO	DEWIT, NEIL & MELINDA	536-6291 Tony	08S 15E 27 SENWSW	1.83	144.0		see above		4.1-10	2
\$\$54	36-02658		DEWIT, NEIL & MELINDA	536-6291 Tony	085 15E 34 NESENW	1.23	0.08		see above	weeks	4-J-10	2
0159	36-07145	36-07146, 36-07147, 36-07528, 38-15215	RICHARD TRAIL TRUST	737-5025 Steve	07S 16E 32 NWNWSE	2.45			3.2	Young's	S-9	L .
0528	36-07310		WERT, WAYNE K	536-2269	08\$ 15E 28 SENENE	2,56	144.0		2.8	Week's	6-S-23	2
0480	36-02507		HIRAI, JACK J OR KUNIE	536-6228	08\$ 15E 04 NENESE	1,38	75.0	Y	. 1.5	Young's	W-9	:
0097	36-07817	36-16202, W/NSCC	HARMS, BOYD L	536-6329	078 14E 27 NESENE	0,45	22.0		0.45	Crumnnes		3
						64.50	4309.0		62.8	1		

Projects of	nline in 2002								•			
							tot_wr_cfs to	ot_wr_acres	alloted shs	ride		line
									by feet			
100070	36-07376	36-08101; USED WITH NSCC	VEENSTRA, FRANK	837-6201	075	14E 17 NESWSW	2.75	110.0	2.69	Crumrine's	T	32
100074	36-08333		SMITH, RONNIE D	539-4790	075	14E 20 SWNE	3.66	183.0		Crumrine's		35
100072	36-02160A		ŚMITH, RÓNNIE D	539-4790	075	14E 18 NENW	1.78	96.0		Tracy's	28-W & 31W	
100536	36-02497		STRICKLAND, EVELYN G	536-2756	08S	15E 31 NENENW	0.82	41.0	see below	Week's	37-S-23	23
100465	36-07291C		HUBBARD, EDWARD & GENEVA	536-2359	085	14E 35 NENENE	1.04	52.0		Week's	3-S-27	22
100446	36-04151A		BOX CANYON DAIRY	536-2928 Scott	085	14E 25 NESWSE	0.36	18.0		Week's	37-S-23	23
100447	*36-04117		BOX CANYON DAIRY	536-2928 Scott	08S	14E 25 NWNWSW	0.50	25.0	see above	- 1.1	37-8-23	
100512	36-08000		WERT, LOREN	536-2027	085	15E 22 SWSESW	0.80	40.0		Week's	4-S-23	19
100521	36-07617		JEROME CHEESE/DAVIS FAMILY IDAHO	731-1615 Rex	085	15E 26 NENWSE	10.00	405.0			21-S-coulee	24
100523	36-07617		JEROME CHEESE/DAVIS FAMILY IDAHO			15E 26 SWNWSW	0.00	0.0 2nd div	see above		21-S-coulee	24
100845		36-07123, 36-08050, W/NSCC	STANDING HAT RANCH INC			16E 06 SENESW	2.40	120.0		Week's	37-N-10	28
100847		36-07123, 36-08050, W/NSCC	STANDING HAT RANCH INC	324-3413 David	09S	16E 07 NENWNW 1	2.40	175.0	see above	Week's	37-N-10	28
100488	36-07782		CHURCH OF JESUS CHRIST LATTER (5)			15E 08 NESWSW	2.43	132.0	·*			
100489	36-02503A		ROJAS, WILMA L	536-2357		15E 09 SENWNW	0.34	17.0	**			· · · · · · · · · · · · · · · · · · ·
100476		36-07103, 36-07324, 36-07605, W/NSCC	BETTENCOURT, LUIS	536-6148		15E 02 NWNENW 3	3.00	168.0		Young's		1
100477	'36-15174A		BETTENCOURT, LUIS	536-6148		15E 02 NWNWNE	3.08	154.0	see above			1
100478	36-07499A		BETTENCOURT, LUIS	536-6148		15E 02 SESENE	2.26	113.0	see above			1
100894	36-02539A		ROTH, JAMES		1	18E 17 NWSENE	3.19	161.0		Worthington's		11
100582		36-10082, USED WITH NSCC	DE KRUYF DAIRY			16E 28 SENWSE	2.11	163.0		Kemp's	3-N-07	12
101134		36-7288B LOCATED IN NE NW SW, SW SW NW 6.62 CFS	McREITS LLC (formerly Beukers)			16E 20 NENWSW	4.58	229.0		Week's	13-J-3	14
100589	36-16187		TED MILLER DAIRY (under May Farms on NSCC list)	324-1191		16E 31 NESENE	5.72	130.0		Week's	16-N-10	29
700054	37-08005B	37-8005D, 37-8812, 37-8702, 37-8720(PERMIT)	SAWTOOTH SHEEP CO. INC.	539-6658 Mike	065	15E 31 SESW	9.03	494.0	1.39	Tracy's	11-X-5	51
												I
							2					
							62.25	3026.0	42.52			
	-			1								
*		eded to use any conversion water in the past but will be using wa		1								+ · · ·
**	Has got som	e water in the past year after doing pipe work, but ditch rider faile	d to document this delivery	t.						<u> </u>		


ATTACHMENT 2

Г		·					REDUCE	D ACRES							vill idled acres		<u></u>			1
map/folder	POD_NUM	OTHER_POD	SITE_TAG	OTHER_S	WR_NUM	OTHER WR		RANGE	SECTION	000	QQ	Q	NUM AC IDLE APP			Source	General cor	mments	marked o	n maps
reference									ĺ					ACRES a	another source?					
	None		None		36-08197		09\$	17E	08	SW	SW	NW	1.5		10		<u> </u>		Yes	
Brown	100614		A0001672				065	17E	14		SE	NW	38		No	<u> </u>			Yes	
Brown	100614	100621	A0001672	A0004970		36-08111, 36-07484	08 S	17E	23		NE	NE	8	1~			i		Yes	-i
Brown	100621	100000 10000	A0004970		36-07484	· · · · · · · · · · · · · · · · · · ·	08S	17E	23	· · · · · · · · · · · · · · · · · · ·	SE	NE	4						Yes	
Brown		100622, 10062					085	18E	19		SW	NE	40		No			··	Yes	
Brown		100622, 10062		AU003414		00.071000	08S	18E	19		NW	NE	28		No				Yes	··
Brown Boot Jack	400018		A0003406 A0004198		36-07102	36-07102B	085	18E	18		SW	SW SW	5		<u>No</u>	4500#0	-			
Boot Jack	400018		A0004198	<u> </u>	37-02626	- <u>-</u>	05S	15E	03		NW	SW	9,6		vlaybe vlaybe	AFRD#2 AFRD#2	<u></u>	I	Yes	· I
Boot Jack	400018		A0004198	<u> </u>	37-20395	······	058	15E	03		NE NE	SE	10.84		vaybe	AFRD#2		i	Yes	+
Vanderban	100578		A0003777		36-02487	·	08S	16E	22		NE	SW	36		res	NSCC			Yes	<u>+</u>
Vanderhan	100578		A0003777		36-02487		085	16E	22		NW	SW	36		res	NSCC		· ·	Yes	
Vanderhan	100578		A0003777		36-02487		085	16E	22		SW	SW	36		res	NSCC			Yes	÷
Vanderhan	100578		A0003777		36-02487		085	16E	22		SE	SW	38		res	NSCC		·····	Yes	
Vanderhan	100421		A0003795		36-07379/	à	085	14E	13	i —	NW	NW	31		res	NSCC & L	AGOON	i	Yes	1
Vanderhan	100421		A0003795		36-07379/		085	14E	13		SW	NW	31		Yes	NSCC & L	AGOON		Yes	
Vanderveg	100457		A0001611		36-02114	36-07363B	085	14E	27		SE	SE	10.7		No				Yes	
Vanderveg	100457		A0001611			36-07363B	085	:1 4E	27		SE	,NE	17		No				Yes	
Hults	700028		A0005543		37-02760		.06S	14E	23		NE	NE	11.9		Maybe	BWCC			Yes	
Hults	700028		A0005543	L	37-02760	·	065	14E	23		NW	NE	1.4		Maybe	BWCC	· · · · · · · · · · · · · · · · · · ·		Yes	
Hults	700028		A0005543	L	37-02760		065	14E	23		SW	NE	2.7		Maybe	BWCC			Yes	
Hults	700028		A0005543		37-02760	····	06\$	14E	23		SE	NE	9.2		Maybe	BWCC			Yes	_h
Hults	700024		A0005583		37-07611	· · · · · · · · · · · · · · · · · · ·	Des	14E	14		NW	SW	5		No	_	.l		Yes	
Hults	700024		A0005583	_	37-07611		06S	14E	14		NE	SW	5.5		<u>No</u>		!		Yes	
Hults	700024		A0005583 A0003711	l	37-07611 37-02509		065	14E	15		NE	SE	8		<u>Vo</u>	10000	·		Yes	+
Huits	100435	101170	A0003562	100000000		20 07450 00 07460 00 07460	085	15E	05		NE NE	SE	11.9		res	NSCC	FULL PIVC		Yes	· · ·
Huits	100435					36-07452, 36-07163, 36-07453 36-07452, 36-07163, 36-07453	085	'14E	21		NE .NW	SE	40		No	_	FULL PIVC		Yes	<u> </u>
Hults	100435					36-07452, 36-07163, 36-07453	085	14E	21	· ·			40		No				Yes	
Hults	100435					36-07452, 36-07163, 36-07453	-08S	14E	21		SW	SE SE	37		No	÷	FULL PIVC		Yes	
Hults	100435					36-07452, 36-07163, 36-07453	1085	14E	21		SW	NE	10				FULL PIVC		Yes	+
Hults	100435					36-07452, 36-07163, 36-07453	085	14E	21	<u> </u>	SE	NE	10				IFULL PIVO		Yes	<u>+</u>
Hults	100435					36-07452, 36-07163, 36-07453	085	14E	21		SE	NW	11			+	FULL PIVO		Yes	+
Hults	100435	101170	A0003562	A0003563	36-07136	36-07452, 36-07163, 36-07453	085	14E	21	·	NE	SW	15	~ 1			FULL PIVO		Yes	
Hults	100435		A0003562				085	14E	21		SE	SW	12	- 1		1	FULL PIVC		Yes	
Borchard	100425		A0003465	5.00 a	36-02285		085	14E	14		NW	NE	1.5		No	1			Yes	-
Borchard	100425		A0003465		36-02285		085	14E	14		NE	INE	10.5		No				Yes	
Borchard	100425		A0003465		36-02285		085	14Ē	14		SW	NE	2.95	1	Ňo				Yes	1
Borchard	100425		A0003465		36-02285		085	14E	14		SE	NE	4.15	1	Vo				Yes	
Borchard	100425		A0003465	:	36-02285		085	14E	14		NW	SE	3.05		No				Yes	
Borchard	100425		A0003465	<u> </u>	36-02285		08\$	14E	14	<u>.</u>	NE	SE	4,25		No				Yes	
Borchard	100407		A0001523		36-08387		085	14E	10		NW	SE	5.7		No		1		Yes	_ i l
McCord	NSG200300009		NONE		36-16064		085	16E	3D		NE	NE	3.42	~ 1					Yes	-∔
LongView	100583		A0003462 A0003462	┝────	36-16185		085	16E	29		SW	SE	3		No	- 		<u> </u>	Yes	
LongView LongView	100600.		A0003462 A0003513	<u> </u>	36-16185		08\$	16E	29		SE	SE	9		No	+		· · · · · · · · · · · · · · · · · · ·	Yes	
Durfee	100600		A0003513 A0004989	<u> </u>	36-07317/	A 36-07387A, 36-07641	085	16E	33		NE	NW	8.3		No	Nece			Yes	
Durfee	100448		A0004989			36-07387A, 36-07641	085	14E	25	·	NW	\$E	32		Yes	NSCC		└───-/──	Yes	-+
Southfield	100404		A0004989 A0003429			36-07387A, 36-07641 36-07547F, 36-7377G, 36-7547G.	085	14E	25 09	ļ	NE NW	SE NE	32		Yes	NSCC			Yes	+
Southfield	100404		A0003429	<u> </u>		36-07547F, 36-7377G, 36-7547G,	-085 -085	14E	09		SW	NE -	30		No No	+-	<u> </u>		- Yes	
Southfield	44. 7	NSG20040000		_		36-02907, 36-08760	08\$	14E	09	i	NE	SW							Yes	
Southfield		NSG20040000		<u> </u>		A 36-02907, 36-08760	085	145	04		NW	'SW	31						Yes -	
Southfield		NSG20040000				V36-02907, 36-08760	085	14E	04		SW	SW	31.7	~ [+	+	· · · ·	Yes	
Southfield		NSG20040000				36-02907, 36-08760	085	14E	04	<u> </u>	SE	SW	30	~		+		<u> </u>	Yes	-
Southfield		NSG20040000				36-02907, 36-08760	085	14E	09	<u> </u>	NW	NW	33.9		No				Yes	
Southfield		NSG20040000		— —		36-02907, 36-08760	08\$	14E	09		NE	NW	34.3		No	+	·	۰ —	Yes	+
Southfield	100393		A0003426		36-08582		085	14E	02		SW	SE	6.7		No		i —	I	Yes	<u> </u>
Southfield	100424		A0003792		36-07672		085	14E	14		SW	SE	10						Yes	
Southfield	100424		A0003792		36-07672	L	08S	14E	14		SE	SE	5	~ 1					Yes	
Southfield	100440,		A0001679		36-04048		088	14E	23	i –	SW	SW	3.9		No				Yes	

Southfield	100440	A0001679	36-04048	055	14E	23	NE NE	SW	12.3	No			Yes
Southfield	100440	A0001679	36-04048	085	14E	23	SE	SW	5.1	No			Yes
Southfield	100440	A0001679	36-04048	08\$	14E	23	NW	SE	8.3	No			Yes
Southfield	100440	A0001679	36-04048	085	14E	23	SW	SE	10.3	No			Yes
Southfield	100419	A0003798	36-07304A	08Š	14E	13	SW	SW	7	No			Yes
Southfield	100414	A0001692	36-02262 36-07584	085	14E	12	NW	NW	7	· No			Yes
Southfield	700016		5582 37-02761B 37-8326	065	14E	10	NE	NE	10.7	No			Yes
Southfield	700016		5582 37-02761B 37-8326	065	14E	10	NW	NE	7.1	ÍNo		2	Yes
Southfield	700016		5582 37-02761B 37-8326	065	14E	10	SW	NE	7.5	No			Yes
Southfield	700016	700018 A0005580 A000		065	14E	10	SE	NE	5	No			Yes
Southfield	700016		5582 37-02761B 37-8326	065	14E	10	NE	SE	2.8	No	i		Yes
Southfield	700016		5582 37-02761B 37-8326	065	14E	10	NW	SE	6.4	No			Yes
Southfield	700016	700018 A0005580 A000		065	14E	10	SW	SE	4.31	No			Yes
Southfield	700016	700018 A0005580 A000		065	14E	10	SE	SE	7.09	~ No			Yes
Southfield	700016	700018 A0005580 A000		065	14E	10	NE	SW	1.9	No		· · · ·	Yes
Southfield	700016	700018 A0005580 A000		065	14E	10	SE	SW	1.2	No			Yes
Nelson	100896	A0004955	36-07700	095	19E	03	SE	SE	· ····································	Maybe	NSCC?		Yes 1
Nelson	100896	A0004955	36-07700	095	19E	10	NE	NE	12.6	Maybe	NSCC?		Yes
Nelson	100896	A0004955	36-07700	095	19E	10	SE	NE	4	Maybe	NSCC?		Yes
Pierson	401751	A0001287	37-07649	055	15E	19	SE SE	SW	18.	Yes	2		Yes
Nance	700088	A0001287	37-07504	065	19E	18	NE	NW	2	~ No			Yes
Nance	700088	A0005512	37-07504	065	195	18	NW NW	INW	1	~ No			Yes
Nance	700088	A0005512	37-07504	065	19E	18	SW	NW	3.8	~ No			Yes
Nance	700088	A0005512	37-07504	065	19E	18	SE	NW	8.1	- No			Yes
Nance	700088	A0005512	37-07504	065	19E	18	NW .	NE	1	- No		<u> </u>	Yes
Nance	700088	A0005512	37-07504	065	19E	18	SW	NE	5	~ No		· · · · · · · · · · · · · · · · · · ·	Yes
South Viev	100548	A0003551	36-02087B 36-2113B, et.all.	085	15E	33	NE	SE	7.8	No			Yes
South View	100548	A0003551	36-02087E 36-2113E, et.all.	085	15E	33	NW	SE	8.4	No			Yes
South View	100548	A0003551	36-02087E 36-2113B, et.all.	085	15E	33	SW -	SE	4.4	No			Yes
South Viev	100548	A00035511	36-02087E 36-2113B, et.all.	085	15E	33	SE SE	SE	8.3	No			Yes
Big Sky-W	700034	NONE	37-08054	065	14E	30	SE SE	SE	3	:No			Yes
Big Sky-W	700034	NONE	37-08054	065	14E	31	NE NE	NE	8.3	No			Yes
Big Sky-W	700034	A0005541 ;	37-07805 37-07247, 37-07388	065	14E	32	NE NE	SW	5.3	No	· 		Yes
Big Sky-W	700035	A0005541	37-07805 37-07247, 37-07388	065	146	32	SE	SW	6.3	No			Yes
Big Sky-W	700035	A0005541	37-07805 37-07247, 37-07388	065	14E	32	NW	SE	3	No		i	Yes
Big Sky-W	700035	A0005541	37-07805 37-07247, 37-07388	065	14E	32	SW SW	SE	6.4	No	······································	· · · · · · · · · · · · · · · · · · ·	Yes
Big Sky-W	700035	A0005541	37-07805 37-07247, 37-07388	065	14E	32	SE	USE	7.4	No No		red prior to 2004	Yes
Big Sky-W	700037	A0005548	36-02671L 37-07419C, et.all	1065	14E	34	NW NW	SW	4.4	No			Yes
Big Sky-W	700037	A0005548	36-02871L 37-07419C, et.all	065	14E	34	SW	SW	4.5	No	_· ·}		Yes
Big Sky-W	700037	A0005548	36-02671L37-07419C, et.ali	065	14E	34		SW	4.8	No			Yes
Big Sky-W	700037	A0005548	. 36-02671L 37-07419C, et.ali	065	14L 14E	34	INW INW	SE	8	No		· · · · · · · · · · · · · · · · · · ·	Yes
Big Sky-W	700037	A0005548		065	145 14E	34	SW	SE	5,7	No			Yes
Big Sky-W	700037	A0005548	36-02671L 37-07419C, et.all 36-02671L 37-07419C, et.all	065	14E	34	SE	SE	5.9;	No No	·	·	Yes
Big Sky-W	100002	A0003501	37-20725	- 065	14E	33	NW	NW	30.2	No			Yes
Big Sky-W	100002	A0003501	37-20725	065	14E	.33	SW	NE NE	21.4	No			Yes
Big Sky-Nd		00119, 10151 A0005501 A0013		075	14E	01	SE SE	NE	7	No No	i		
Big Sky-Nd		00119, 10151 A0005501 A001		075	14E	01	SW SW	NE		No			Yes
Big Sky-Nd		00119, 10151 A0005501 A001		075	14E	01	Sev			No	~ ++		Yes
Big Sky-Nc		00119, 10151 A0005501 A001		075	14E	01	NE	SW		No			Yes
Big Sky-Nd			3705, 36-07402 36-02671K, et.all.	075	14E	06	NW	SW	13.5	Na			Yes
Faulkner	700048	A0005573	37-07313 37-07313	065	15E	09	NW	NE	4.9	No			Yes
Faulkner	401615	A0003575	37-08005C 37-07808, 37-08487	06\$	14E	09	SW	NE	27.5			· · · · · · · · · · · · · · · · · · ·	Yes
Faulkner	401615	A0002806	37-08005C 37-07808, 37-08487	065	14E	08	NW	SE	27.5	.2			Yes
Hirai	100483	A0002509	36-02464 36-08585	085	15E	06	ISW	SE	4,2		· · · · · · · · · · · · · · · · · · ·		Yes
Ellioft	401708	401709 A0004192 A000-		065	14E	19	SE		35;	Yes .	NSCC		Yes
Elliott	401708		4200 37-07214 37-07453	065	14E	19		SE	40	Yes	INSCC		Yes
Elliott	401708		4200 37-07214 37-07453	065	14E 14E	19	SE	SE	33	Yes	NSCC		Yes
Elliott	401708		4200 37-07214 37-07453		14E	20	SW	NW	33	Yes	NSCC NSCC		Yes
Elliott	401708		4200 37-07214 37-07453	06\$	14E	20	NW NW	SW	40	- Yes	NSCC		Yes
Elliott	401708		4200 37-07214 37-07453	065	14E	20	SW	SW	33	Yes	NSCC NSCC		Yes
Los Caball	401708	A0002798	4200 37-07214 [37-07453 37-08756B	065	14E	17	NE	NW	33	~ No	Nauu		Yes
Los Caball	401694	A0002798							8	~!No			
	401694		37-08756B	065	14E	17	NW	NW	· · · · · · · · · · · · · · · · · · ·				Yes Yes
Los Caball Los Caball	401694	A0002798 A0002798	37-08756B 37-08756B	065		17		NW	10	~ No ~ No	- · · - ·	<u> </u>	Yes
Los Gabaik	401094	AU002786	191-001000	065	14E	17		NE	<u>ت</u>	~ NO			

Les Cabo	401694		abaazaa T		27 027500	· · · · · · · · · · · · · · · · · · ·	000	1445	147	- ciai	/NE		- No		Yes
Los Caba	401694		0002798		37-08756E		068	14E	17	ŚW	NE	4.81	~ No No	/_ /_ // // // // // // // // // /	Yes
Glanbia						37-07252A,37-05252B	065	15E		NE NE				_	Yes
Glanbia						37-07252A,37-05252B	065	15E	12	NW	NE	2.13	No		Yes
Glanbia						37-07252A,37-05252B	06S	15E	12	SW	NE	4	No		Yes
Glanbia						37-07252A,37-05252B	065	15E	12	SE	NE	1.5	No	·	
Glanbia						37-07252A, 37-05252B	055	15E	12	NE	NW NW	6.78	No	···· · · · · · · · · · · · · · · · · ·	Yes
Glanbia						37-07252A,37-05252B	068	15E	12	NW		0.12	No	<u> </u>	
Glanbia						37-07252A,37-05252B	065	15E	.12	SW	NW	9.33	No		Yes
Glanbia						37-07252A,37-05252B	06S	15E	12	SE SE	NW	5.7	No		Yes
Glanbia						37-07252A,37-05252B	06\$	15E	12	NW	SE	0.9	No		Yes
Glanbia						37-07252A,37-05252B	06\$	15E	12	SW	SE	10.4	No		Yes
Glanbia						37-07252A,37-05252B	06 S	15E	7	NW	NW	6.5	No		Yes
Glanbia						37-07252A,37-05252B	068	15E	7	SW	N₩	3.8	No		Yes
Glanbia						37-07380A, 37-07380C, 37-0757		15E	36	SW	NW	1	No		Yes
Glanbia						37-07380A, 37-07380C, 37-0757		15E	36	NE	SW	0.4	No		Yes
Glanbia						37-07380A, 37-07380C, 37-0757		15E	36	NW	SW	2.5	No	ł	Yes
Glanbia	700006 700041	70008 A	0005569 /	A0005571	37-07260	37-07380A, 37-07380C, 37-0757	6 05S	15E	36	SW	SW	3.1	No		Yes
Glanbia						37-07380A, 37-07380C, 37-0757		15E	36	SE	SW	15.3	No		Yes
Glanbia						37-07380A, 37-07380C, 37-0757		15E	36	ŚŴ	SE	10	No		Yes
Glanbia	700006 700041	7000đ A	0005569	A0005571	37-07260	37-07380A, 37-07380C, 37-0757	3 058	15 E	36	SE	SE	0.71	No		Yes
Glanbia	700006 700041	70005A	0005569	A0005571,	37-07260	37-07380A, 37-07380C, 37-0757	065	15E	01	NW	NE	13.7	No		Yes
Glanbia	700006 700041	70005 A	0005569	A0005571	37-07260	37-07380A, 37-07380C, 37-0757	3 06S	15E	01	SW	INE .	2.6	No		Yes
Glanbia	700006 700041	70005 A	0005569	A0005571	37-07260	37-07380A, 37-07380C, 37-0757	6 06S	15E	01	NE	NW	22.8	No		Yes
Glanbia	700006 700041	70005 A	0005569	A0005571	37-07260	37-07380A, 37-07380C, 37-0757	6 06S	15E	01	NW	NW	1.9	No		Yes
Glanbia	700006 700041	70005 A	0005569	A0005571,	37-07260	37-07380A, 37-07380C, 37-0757	5 06S	15E	01	SE	NW	0.5	No		Yes
Glanbia	NSG200400003	C	0023806		37-21136		048	20E	08	SW	NE	3.1	No		No map
Gtanbia	NSG200400003	D	0023806		37-21136	· · · · · · · · · · · · · · · · · · ·	045	20E	08	SE	NW	4.3	No		No map
Glanbia	NSG200400003	C	0023806		37-21136	· · · · ·	04S	20E	08	ΝE	SW	11.9	No		No map
Glanbia	NSG200400003	C	0023806		37-21136		048	20E	80	NW	SE	13.8	No		No map
Box Cany	100537 100539	10054 A	0003550	A0003549	36-16009	36-16011 et.all	085	15E	31	SE	SW	10	No		Yes
Box Cany	100470	A	0003725		36-02224	36-07610	085	14E	-36	NW	NE	7.5	No		Yes
Box Cany	100470		0003725		36-02224		085	14E	.36	NE	NE	3	No		Yes
Box Cany			0003725		36-02224		085	14E	36	SE	NE	7.5	No		Yes
Box Cany	100470	Ā	0003725		36-02224	36-07610	085	14E	36	SW	NE	7.5	No		Yes
Box Cany	100472 10					36-07597A, 36-02228B, 36-0759	7B. 085	14E	35	INW	SE	7.5	No		Yes
Box Cany						36-07597A, 36-02228B, 36-0759		14E	36	NE	SE	6	No		Yes
Box Cany						36-07597A, 36-02228B, 36-0759		14E	36	SE	SE	6	No		Yes
Box Canyo						36-07597A, 36-02228B, 36-0759		14E	36	SW	SE	7.5	iNo		Yes
Box Canyo						36-07597A, 36-02228B, 36-0759		14E	38		SW	7.5	No		Yes
Box Cany						36-07597A, 36-02228B, 36-0759		14E	36		SW	7.5	No		Yes
Box Canv						36-04001, 36-07650A	085	14F	34	SE	NW	10	No		Yes
Box Cany			0003783		36-02720		085	14E	34	NW	NE	10	No No		Yes
					00 02120	·									
	· · · · · · · · · · · · · · · · · · ·	— †	†					-		TOTA		1987.04			
<u> </u>	·					·						1001.04			





Google Maps

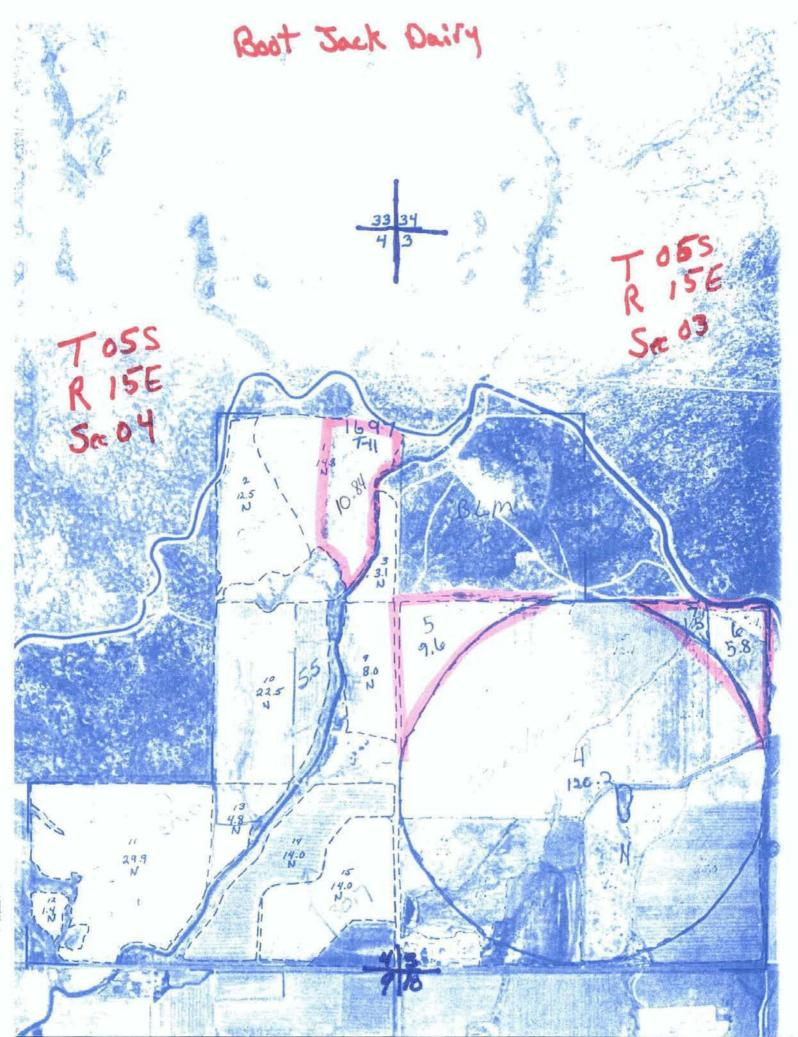
Reed Brown

Page 1 of 1






T085 R18E Sec 18



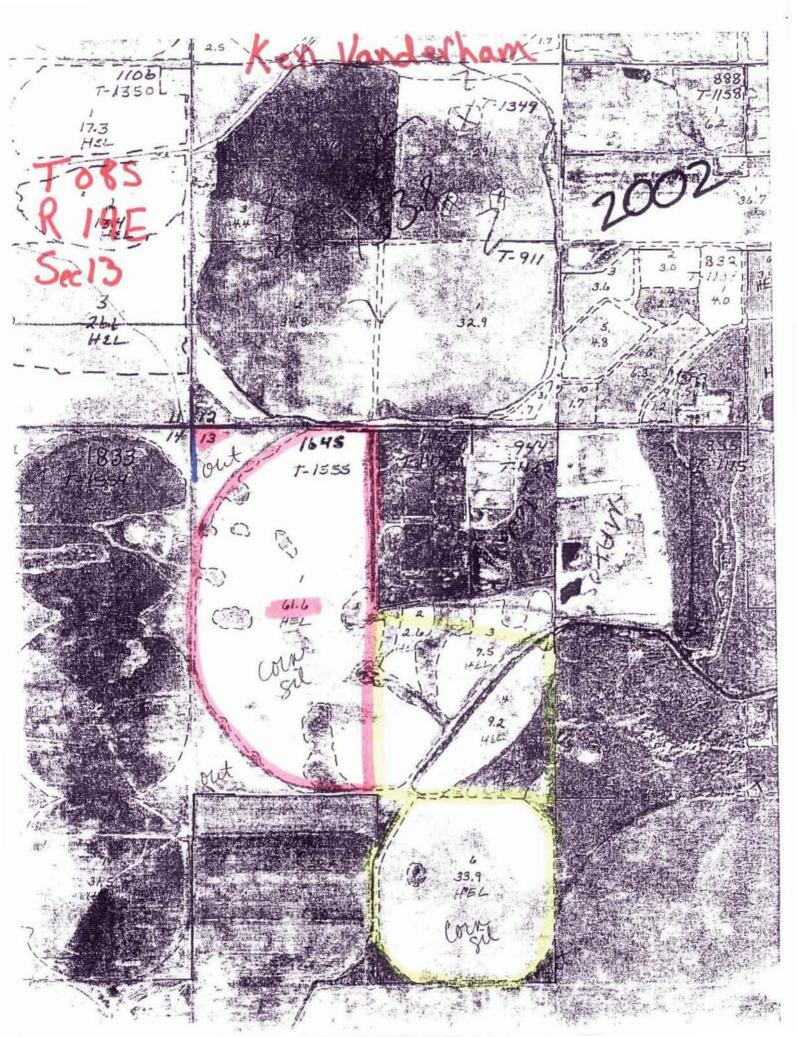
Vanderham

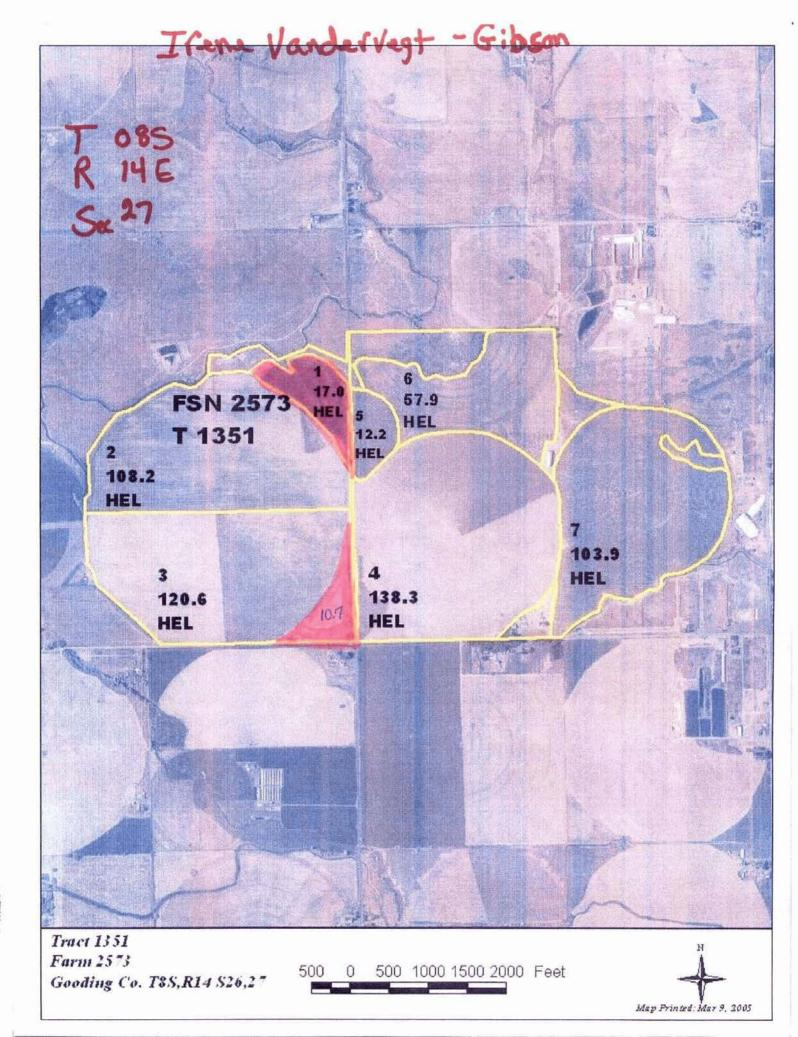
Page 1 of 1






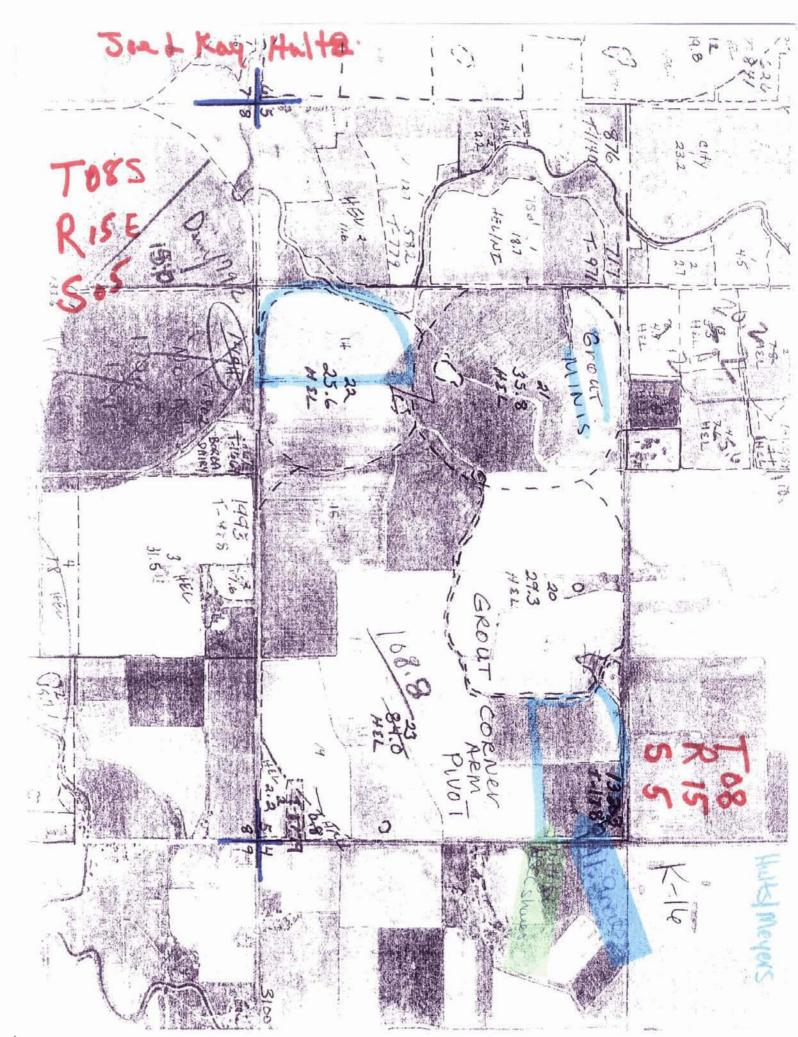
T085 RILE Sec 22

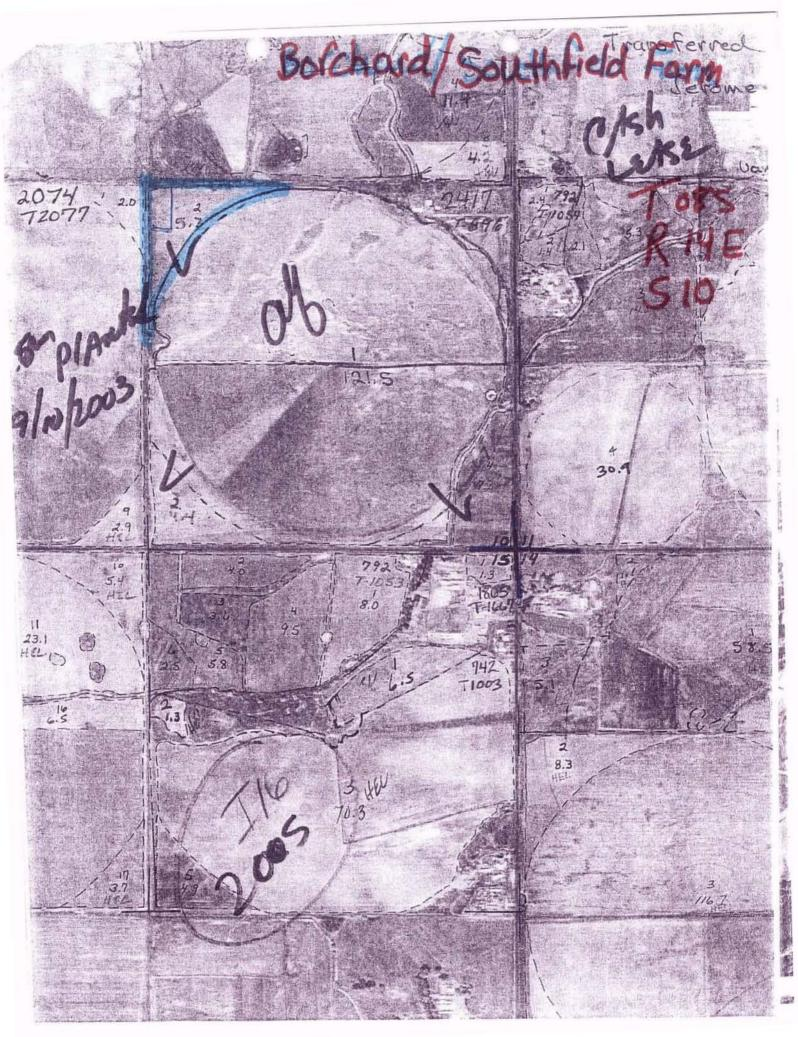








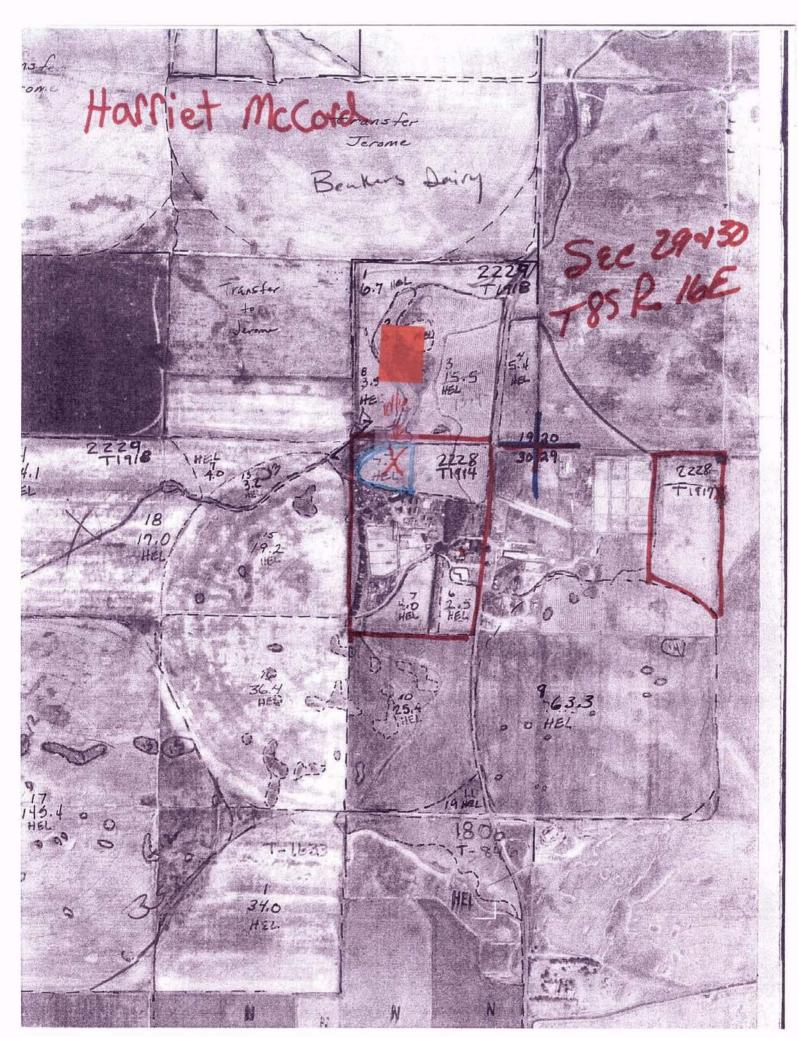








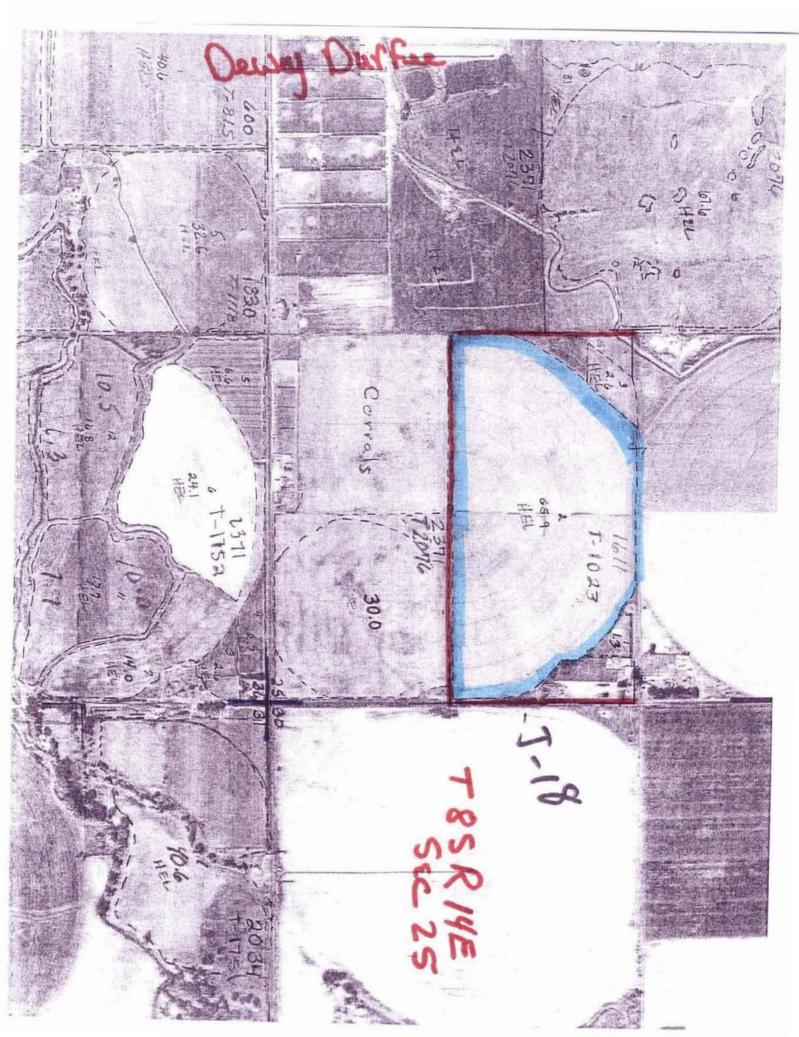




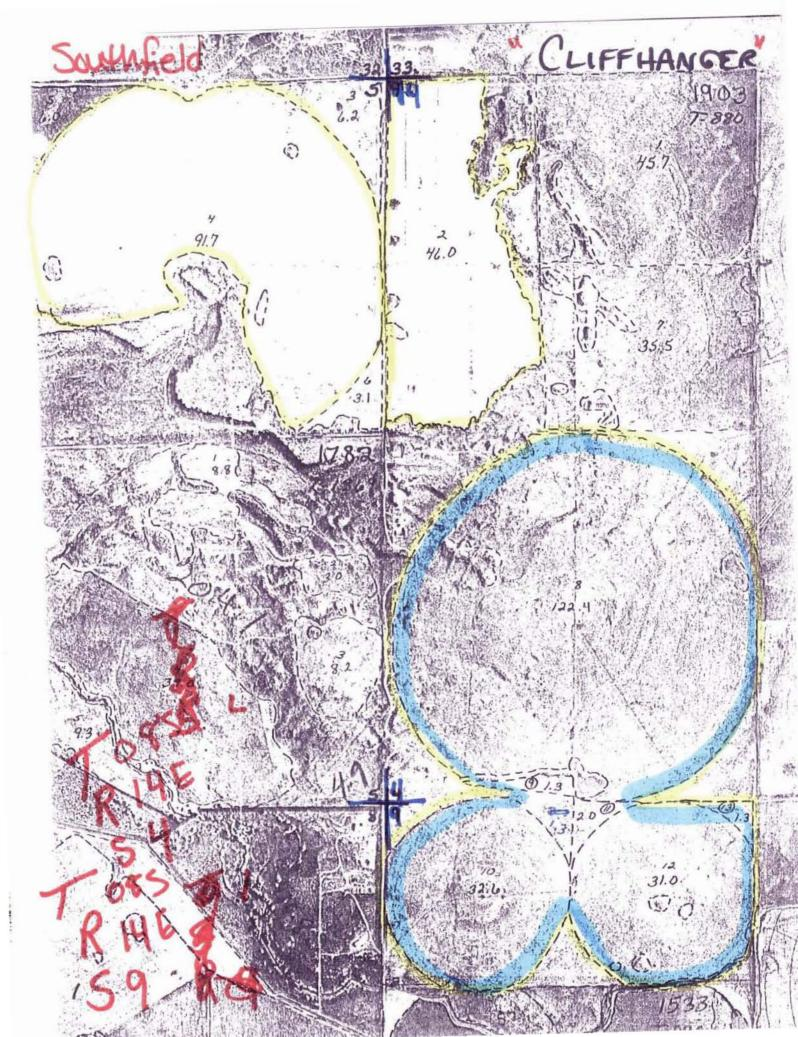


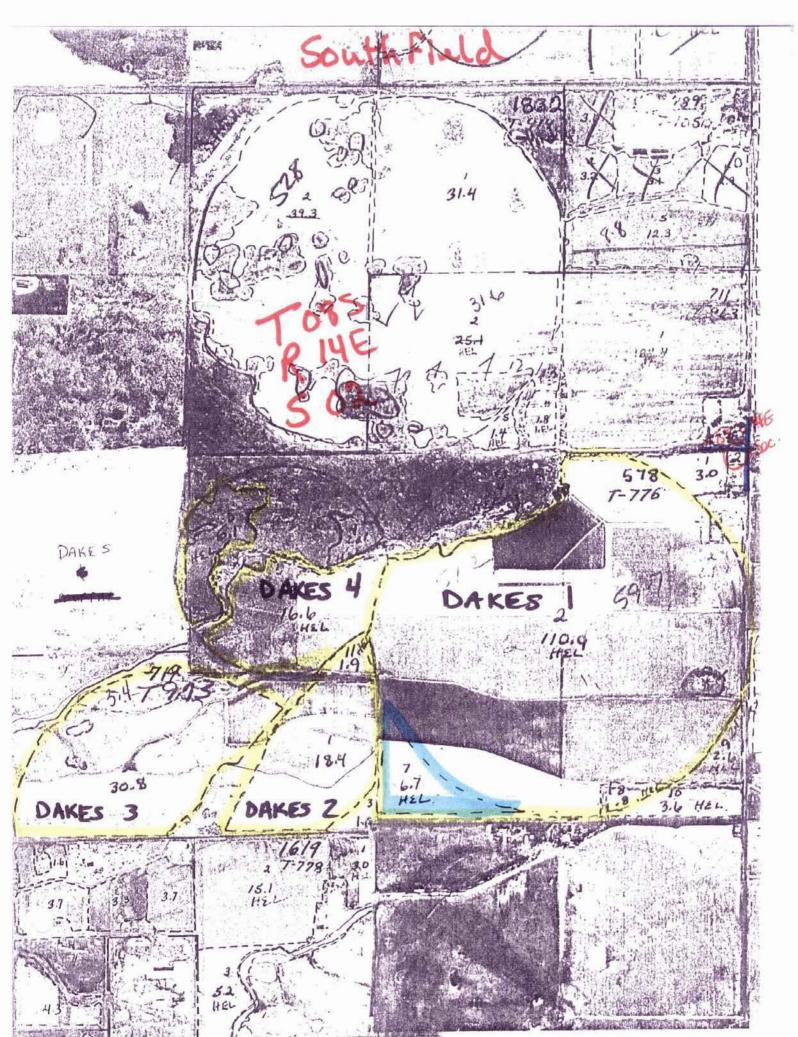


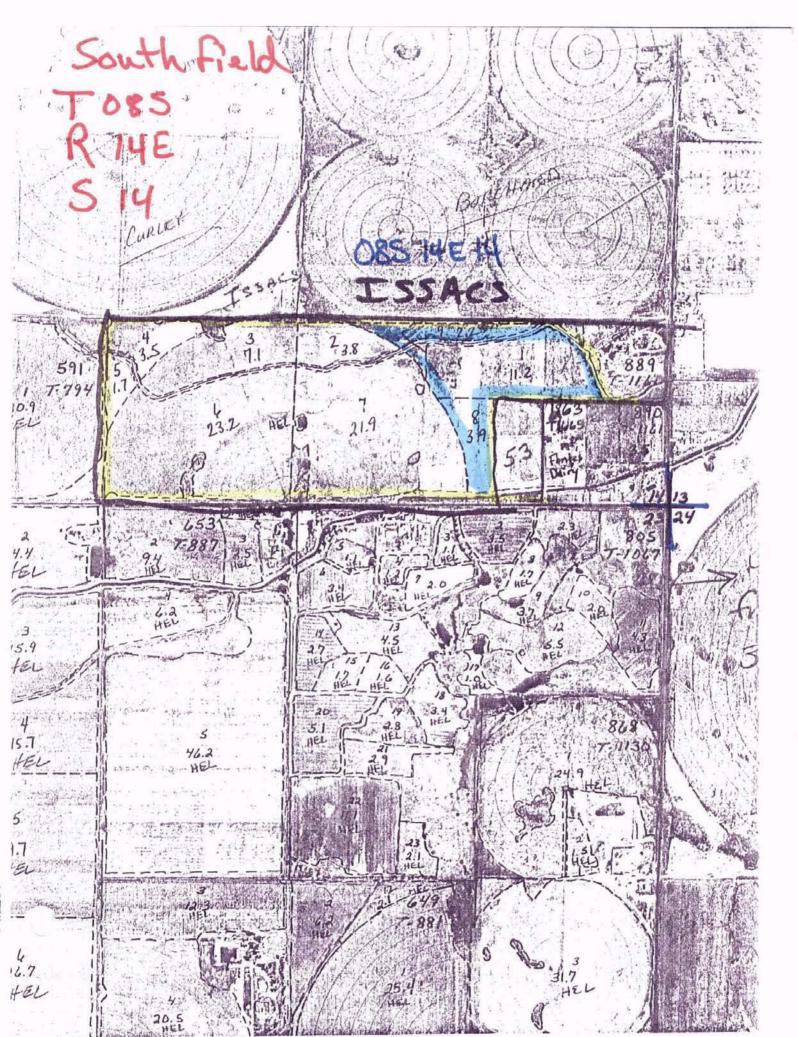


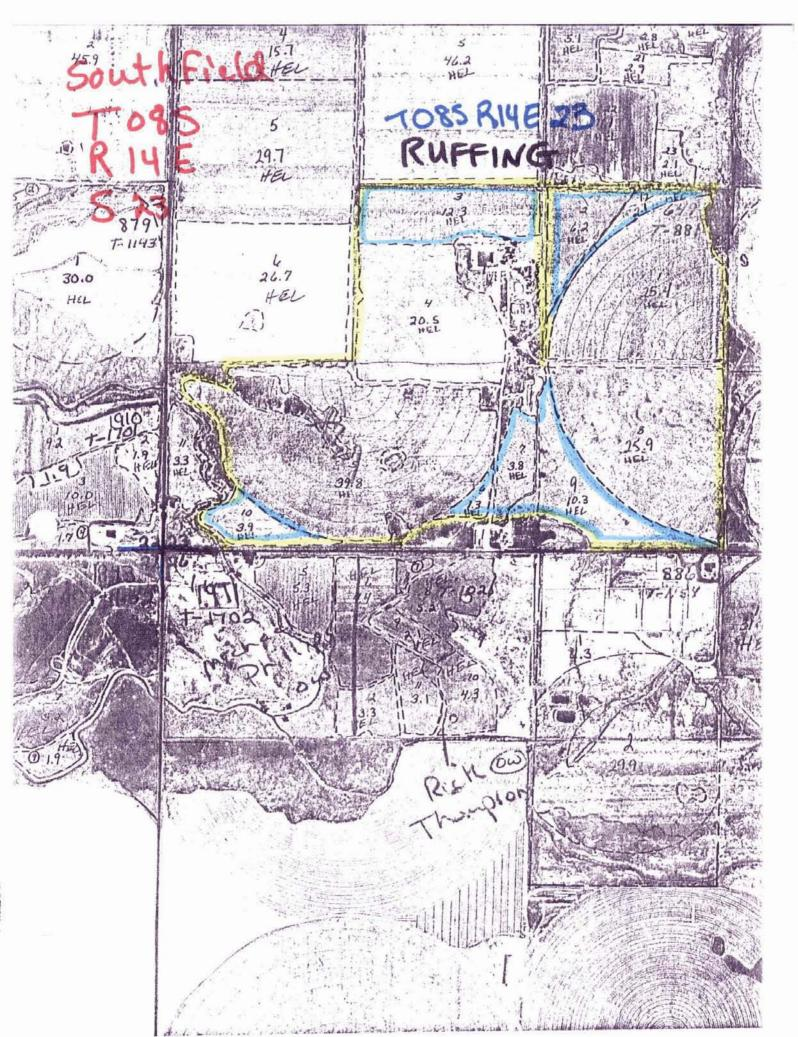


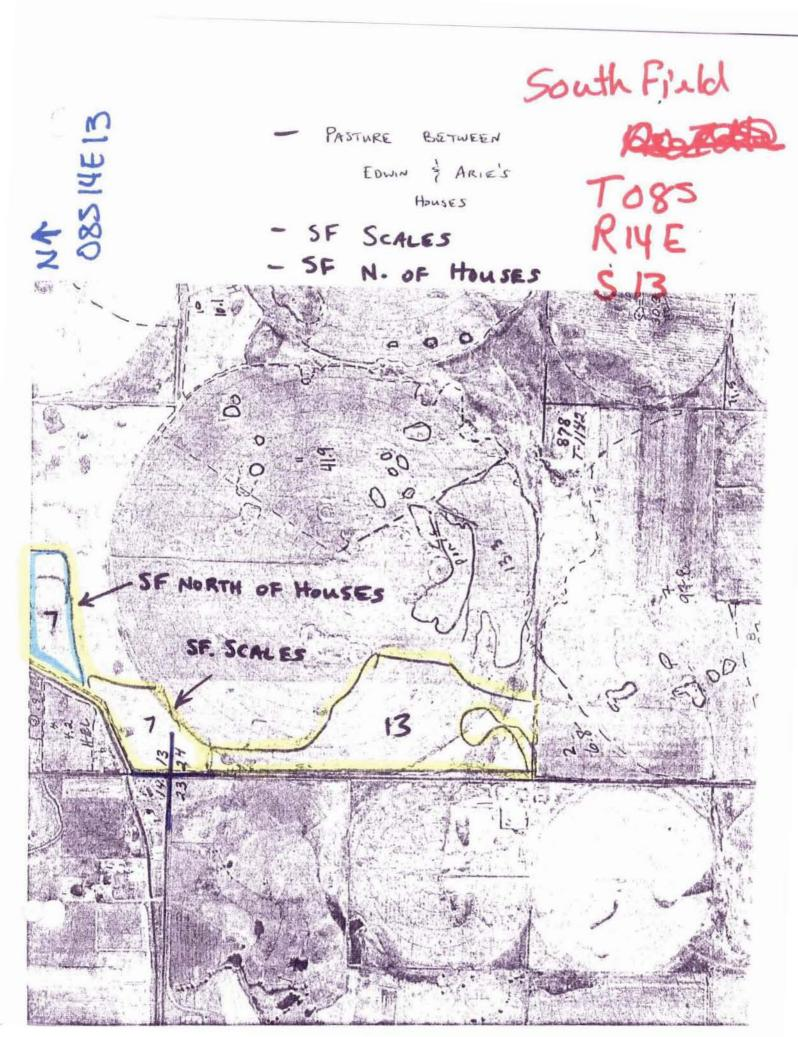






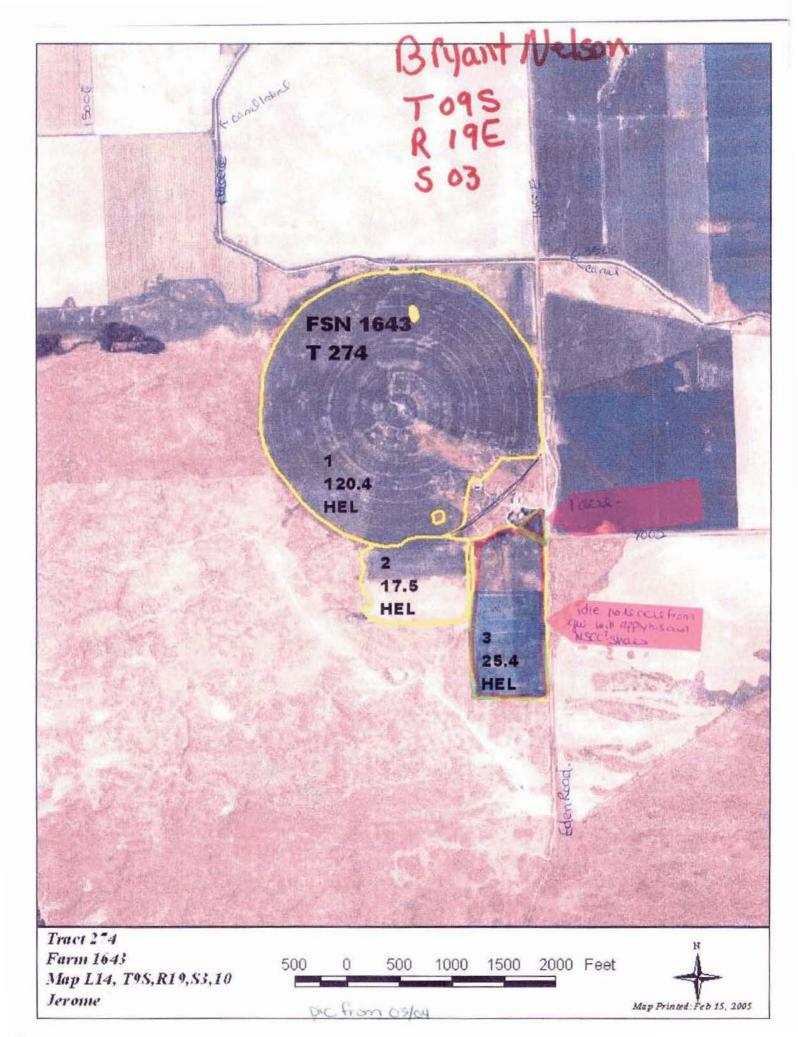




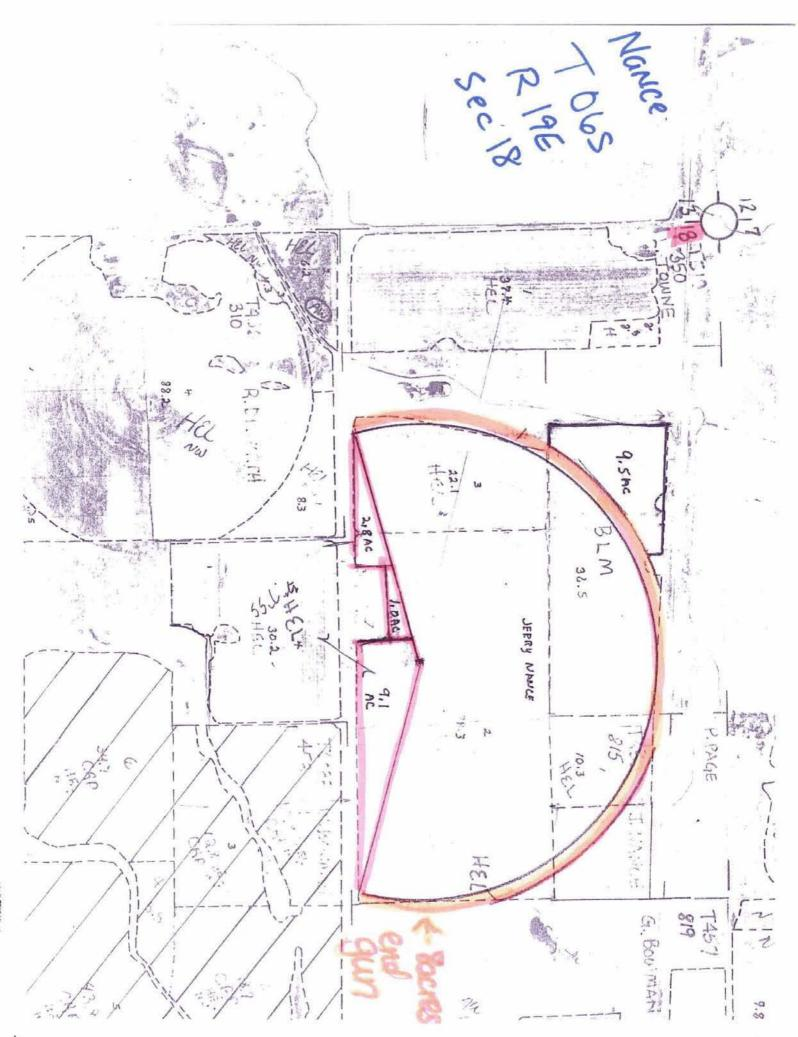







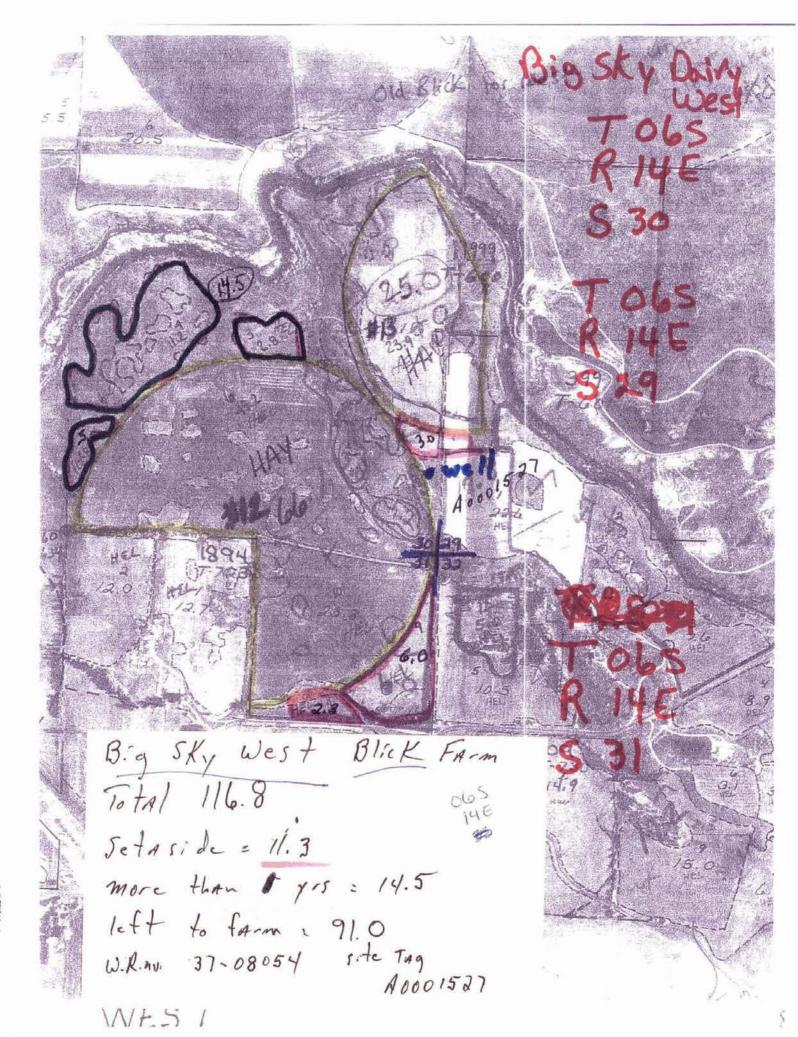







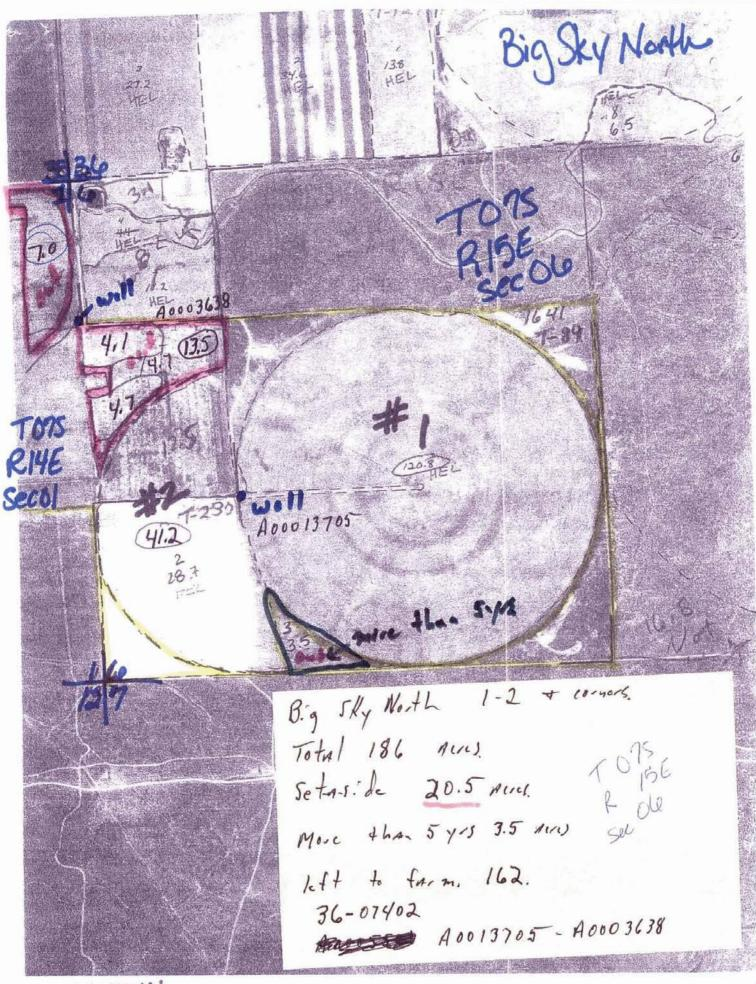


West- Dearry BigSK OLTO 2 3 6.0 1962 7-1693 +673 1100) 66.5 114.5 HEL A0005548 71 14.0 70 36.5 CORN Filicalo 100 HEL ORNI 脚 MALULI 1908 5.5 A0001596 T=1692 Big Sky West #5+6 TOUS TotAl: 257.8 RIGE 5er 34 SetAside = 33.3 Aures. left: 224.5 W.R. no. 36-026714 A0001596 MA- will WR.no. 36-036212 A0005548 center of Aivit 5+6 20 5.8 ABL 20.7

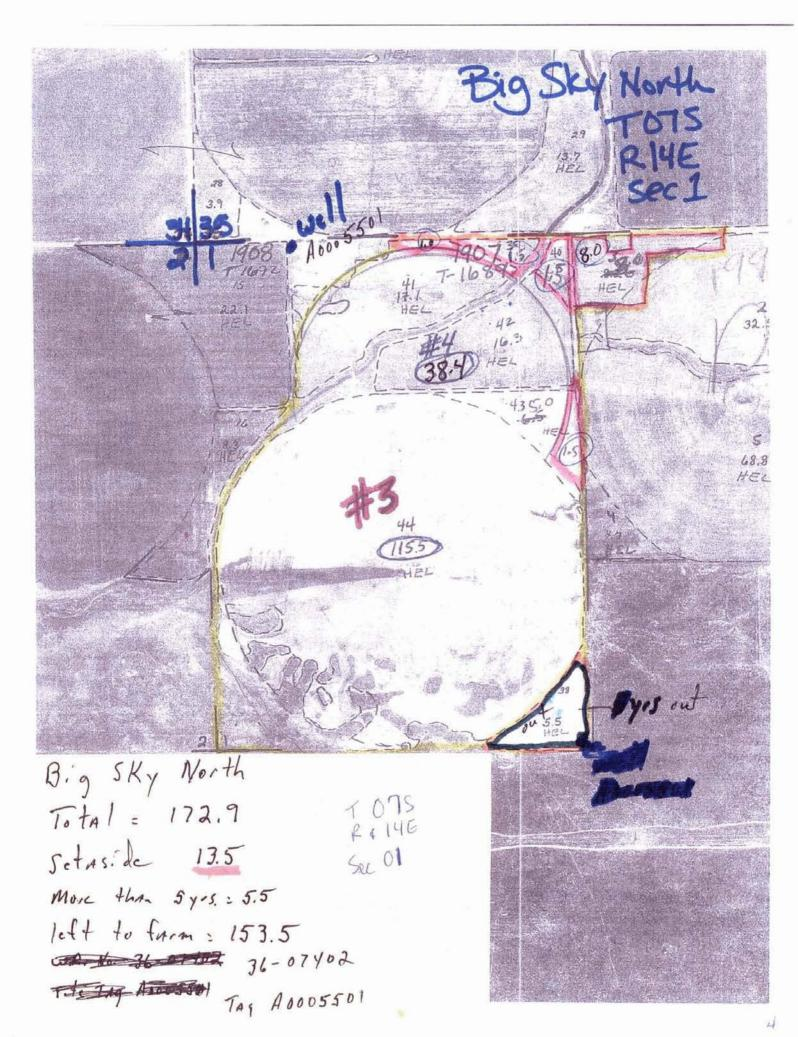


100 M Total 236.2 Set a side 21.0 More than 5 yrs 2 13.7 Total left : 201.5 When 77.7805 - 724 A000 5541 6.B SKy West: Borchard - 724 tArn

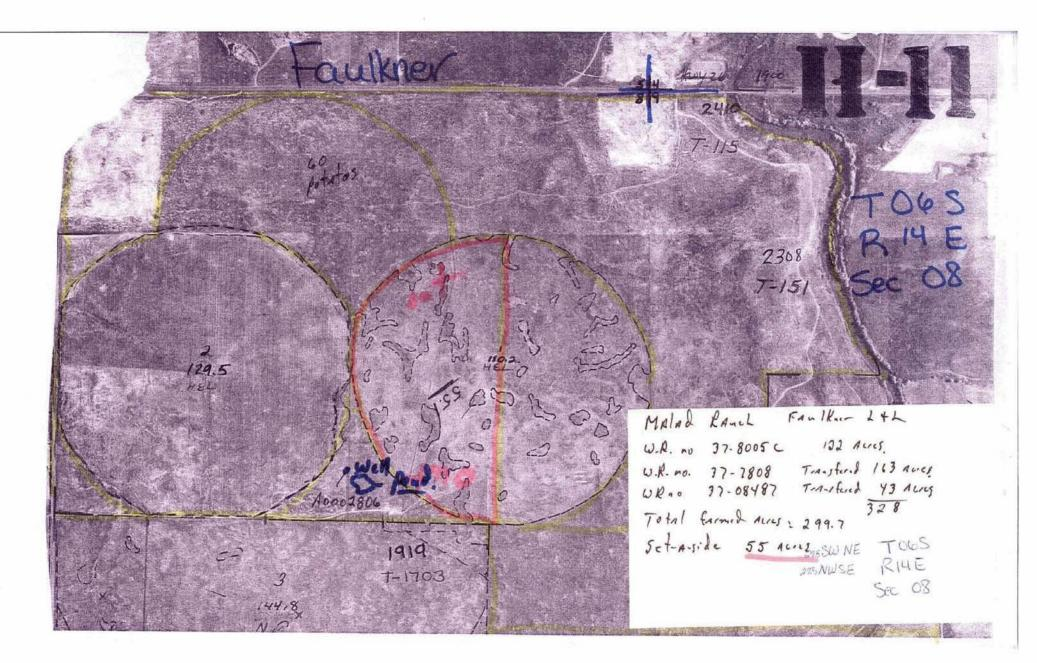


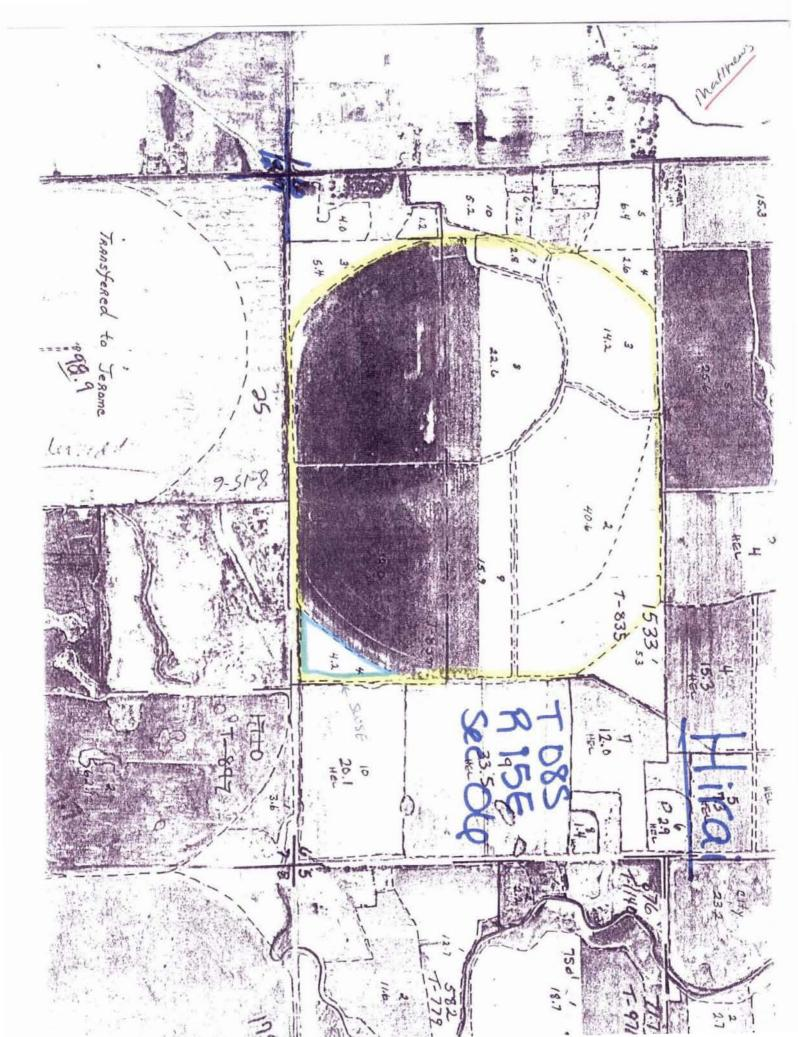


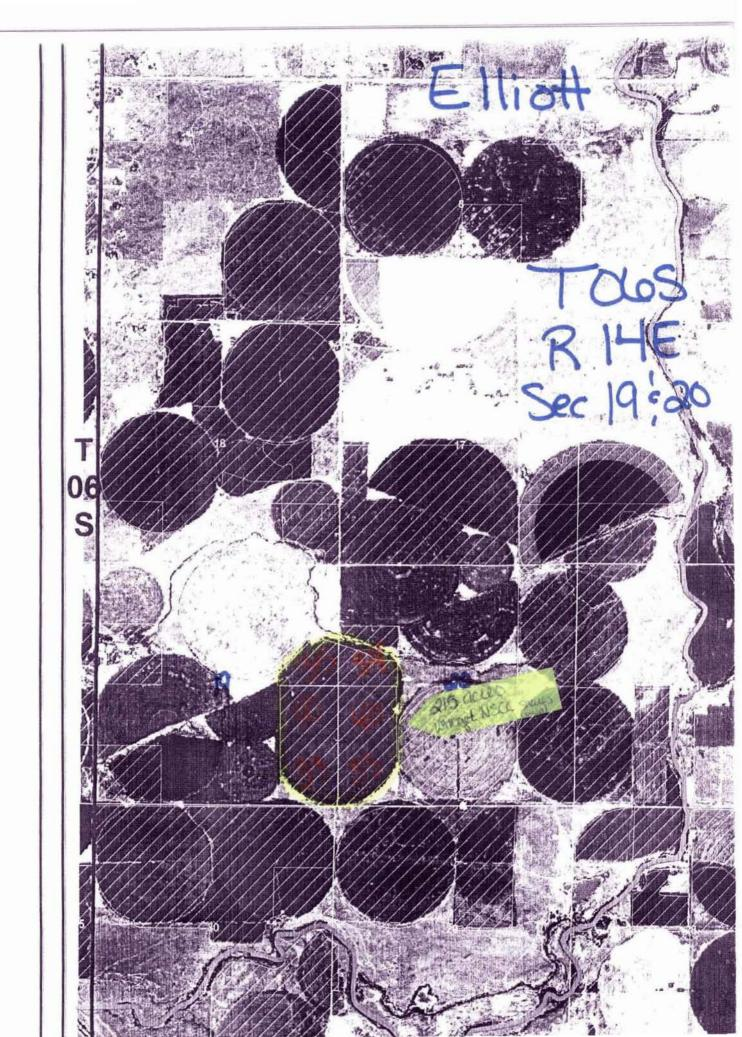
NIMDTL

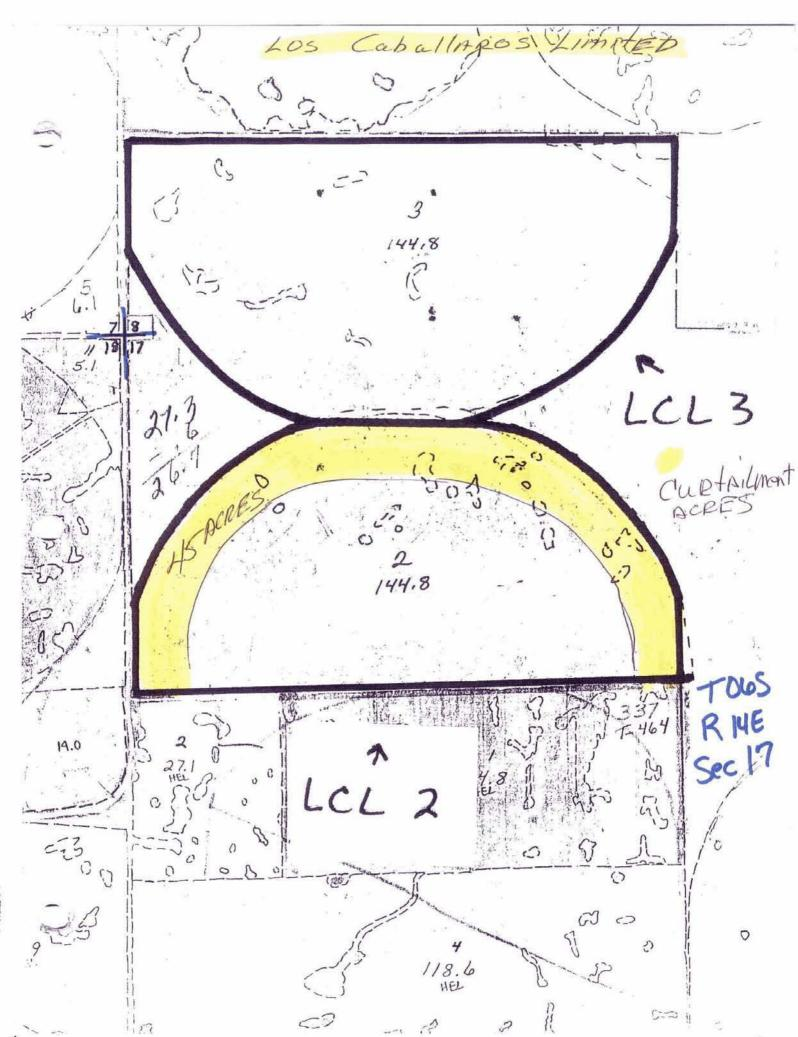


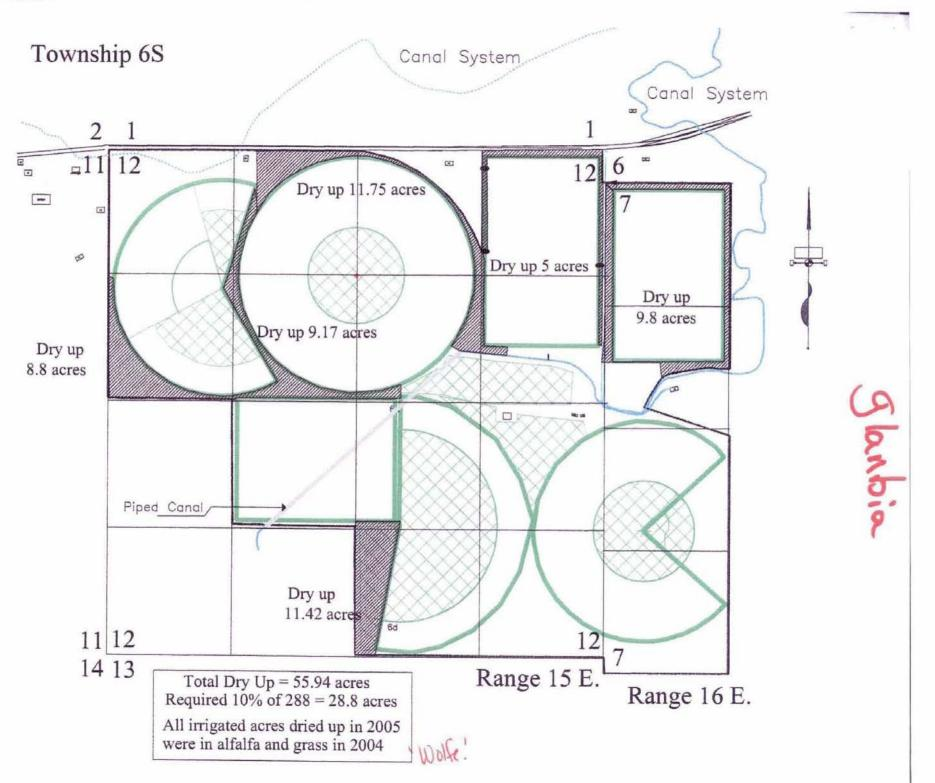
34.8 If it 63.6 Dr. Ed RyAn 3. farmed by Faulkaer 24L OLS ISE OG NENE 62.1 Acres 4.9 set-s-side in NUNE of TOOS RISE Sec 09 WR. 37- 7313 81.0 3 24.7 26.5 293 1231 2 2 54.4 T-117 HEN 4.0 4.9 065 62 Ryan ec

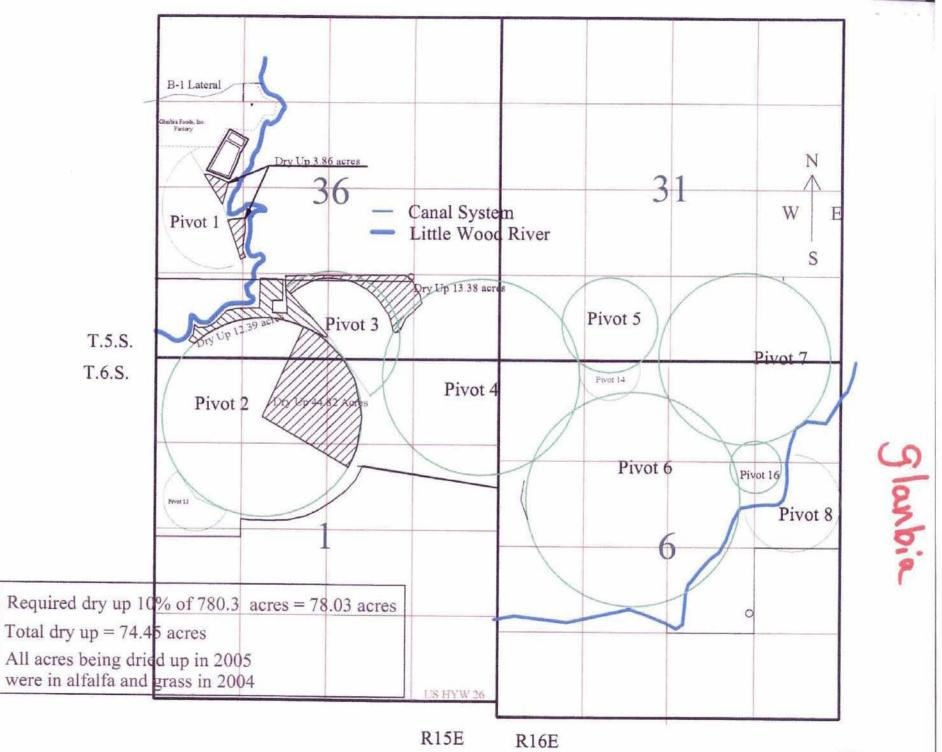




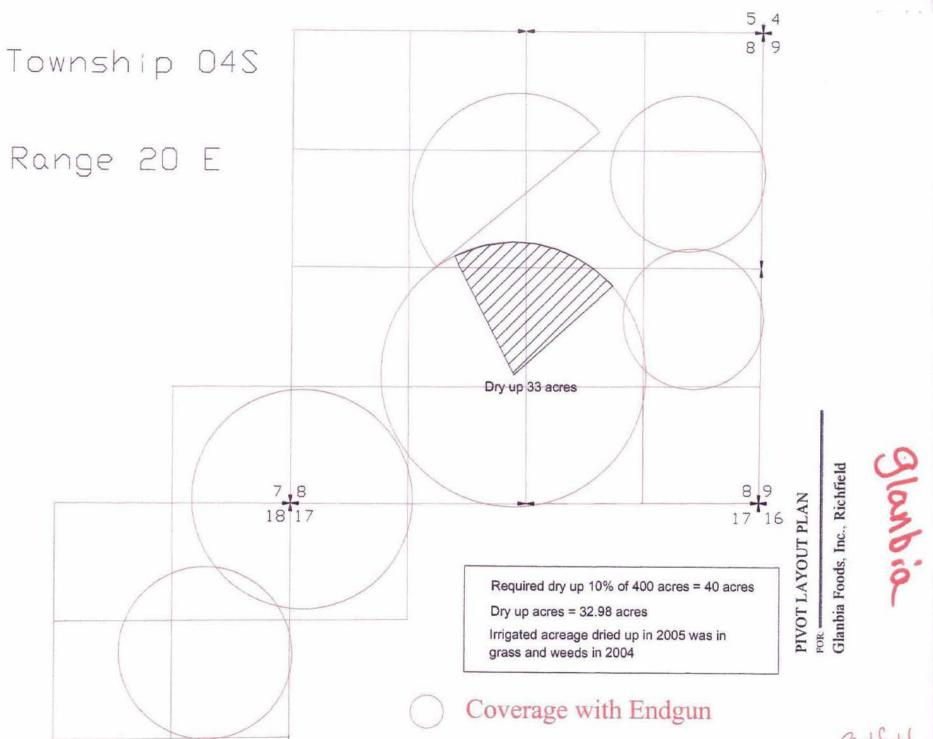








Well A, B, C, D.



Richfield

BoxCanyon



NI17, Nº 18, NI-19 Ambrose

Page 1 of 1



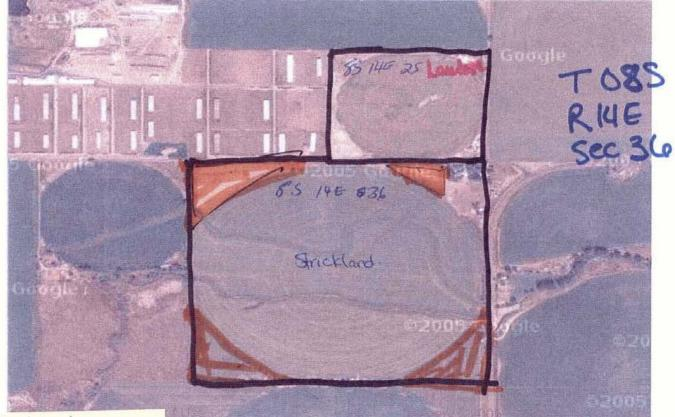
Leave idle 1. 10 acres SESW - (orang)

> T085 R15E Sec 31





Strickland + Lawton



Idle (orang) 7.5ac NWNE 3 ac NENE 7.5ac SWNE 7.5ac SWNE

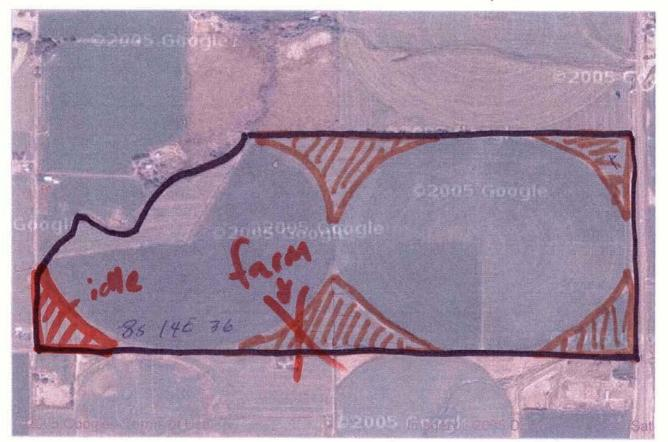
STRUCK LAND Wath right # 36-02224 NE NE NE - Janes NW NENE 34aures Water Right # 36-07610 NO NE NENESS NW NEARS SWA/ENE40 85 14E 36 5 ENENEYO

326,0.005289&t=k&h... 6/2/2005

Google

Box Canyon

Madalena




	228A,36-2228B,367597A -07493B,36-024936,36-07682 NESLO 37	1	T085 R14E Sec 36
5W SW 38 SE SW 39 NW SE 40 SW SE 39	Stub XIE SE 39 SE SE 39	Idle 7.5ac NWSE 6ac NESE Locic SESE 7.5ac SLOSE 7.5ac NESW 7.5ac SESW	

Box Canyon

Google

Pilkington



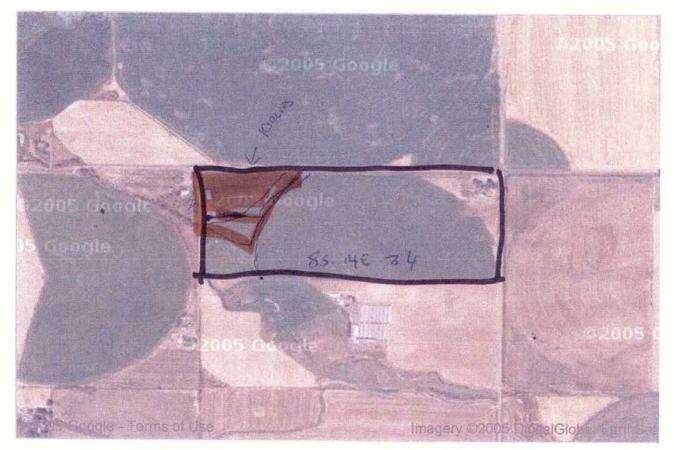
Pilkington 85 14E 33 55 14E 34 NENE 37 NENW 33 SENE 37 NWNW 40 SW NW 40 SENW 33 Right #\$ 36-04001 Jale 10GC 36-02610 Sec 34 SE NW 36-07650A

T085 R14E Sec 34





CLARICE



-T085 R14E Sec 34 CLARK WATER Right # 36-02720 NENE -35 acres NW NE 3Dacres Sta SS 14E 34 fecure inde 10 acus NW NE

http://maps.google.com/maps?ll=42.700295,-114.771745&spn=0.003326,0.005289&t=k&h... 6/2/2005

ATTACHMENT 3

COMMITMENT TO CURTAIL PUMPING WATER DISTRICT 130

2005 Irrigation Season

I. Idaho Yanth Ranch, hereby certify and attest as follows:

1 am the owner (or authorized agent having control) of the ground water-irrigated 1. land in Water District 130 described below (the "Irrigated Parcel").

In response to recent orders issued by the Director, Idaho Department of Water 2. Resources ("Director"), and with the intent to participate in the [circle one] North Snake/Magic Valley Ground Water District's mitigation or water replacement plan, I am voluntarily curtailing all ground water pumping to serve the Irrigated Parcel during the 2005 irrigation season. I will cooperate with the watermaster for Water District 130 to provide any necessary assurance that the Irrigated Parcel will not be irrigated with ground water in 2005.

3. The Irrigated Parcel was irrigated in 2004, or was not irrigated in 2004 due to voluntary curtailment in conformance with the interim mitigation or water replacement arrangements embodied in the March 15, 2004 Interim Agreement between the State of Idaho. ground water districts, and certain spring users.

Pursuant to this Commitment to Curtail Pumping, the Irrigated Parcel will not be irrigated with ground water during the 2005 irrigation season. If a crop can be produced on the Irrigated Parcel without the aid of irrigation, I reserve the right to cultivate and raise such a crop in 2005.

5.	The Irrigated	Parcel is more	particularly	described	as follows:
----	---------------	----------------	--------------	-----------	-------------

Түр	Ree	≹ne Sec.		N	N/4			N	V/4			SV	V/A			S	614		Totals
		k Herber	NEX	NW14	SW1/2	SE%	NEK	NW%	SWX	SE4	NE%	NW%	SW%	SE%	NEX	NWA	SWN	SE%	* • • • • • • • • • • • • • • • • • • •
75	24E	24				2.1													2.1
					ĺ														
									·										,
																ľ			
	1		<u> </u>	£	·		<u></u>	•	Т	ntal acr	es not	irrigate	d with	ground	i wate	r in 200	>5	2.1	

б. The ground water right(s) used to irrigate the Irrigated Parcel is/are as follows:

Harman toe Idaho Jouth Ranch

COMMITMENT TO CURTAIL PUMPING WATER DISTRICT 130

2005 Irrigation Season

Ister , hereby certify and attest as follows:

I am the owner (or authorized agent having control) of the ground water-irrigated 1. land in Water District 130 described below (the "Irrigated Parcel").

2. In response to recent orders issued by the Director, Idaho Department of Water Resources ("Director"), and with the intent to participate in the [circle one] North Snake/Magic Valley Ground Water District's mitigation or water replacement plan. I am voluntarily curtailing all ground water pumping to serve the Irrigated Parcel during the 2005 irrigation season. I will cooperate with the watermaster for Water District 130 to provide any necessary assurance that the Irrigated Parcel will not be irrigated with ground water in 2005.

The Irrigated Parcel was irrigated in 2004, or was not irrigated in 2004 due to 3. voluntary curtailment in conformance with the interim mitigation or water replacement arrangements embodied in the March 15, 2004 Interim Agreement between the State of Idaho, ground water districts, and certain spring users.

4. Pursuant to this Commitment to Curtail Pumping, the Irrigated Parcel will not be irrigated with ground water during the 2005 irrigation season. If a crop can be produced on the Irrigated Parcel without the aid of irrigation. I reserve the right to cultivate and raise such a crop in 2005.

5. The Irrigated Parcel is more particularly described as follows:

ľwp	Rge	Sec.		NI	54			NW 1/2				<u>SW/4</u>				SEM				
	1440	0.00	NEX	NWY4	5₩%	SEZ	NEV4	NWV.	SW%	SE%	NE%	NW46	5W%	555%	NE%	NW%	SW/A	50%	Totat	
š <u>s</u>	200	36	7	1]	7	7			40	40	40	40				8	196	
15	ZOC	12.	8	8													ð	8	32	
				-																
										[

6. The ground water right(s) used to irrigate the Irrigated Parcel is/are as follows:

36-2324 36 - 7554-36-7829 36 - 7019 36 13620

Kenter by Horizon Organic by Bly Jenell rint name Silly Terrell Bly Jenell ignature

COMMITMENT TO CURTAIL PUMPING WATER DISTRICT 130

2005 Irrigation Season

1. <u>Horizon Organic Darry</u>, hereby certify and attest as follows:

1. I am the owner (or authorized agent having control) of the ground water-irrigated land in Water District 130 described below (the "Irrigated Parcel").

2. In response to recent orders issued by the Director, Idaho Department of Water Resources ("Director"), and with the intent to participate in the [circle one] North Snake/Magic Valley Ground Water District's mitigation or water replacement plan, I am voluntarily curtailing all ground water pumping to serve the Irrigated Parcel during the 2005 irrigation season. I will cooperate with the watermaster for Water District 130 to provide any necessary assurance that the Irrigated Parcel will not be irrigated with ground water in 2005.

3. The Irrigated Parcel was irrigated in 2004, or was <u>not</u> irrigated in 2004 due to voluntary curtailment in conformance with the interim mitigation or water replacement arrangements embodied in the March 15, 2004 Interim Agreement between the State of Idaho, ground water districts, and certain spring users.

4. Pursuant to this Commitment to Curtail Pumping, the Irrigated Parcel will not be irrigated with ground water during the 2005 irrigation season. If a crop can be produced on the Irrigated Parcel without the aid of irrigation, I reserve the right to cultivate and raise such a crop in 2005.

5.	The Irrigated Parcel i	is more particularly	described as follows:
----	------------------------	----------------------	-----------------------

Twp	Rge	Sec.	,	N	E1/4		NW%				SW%					Totals			
	- 71-		NE%	NW%	SW%	SE34	NE%	NWV 1/2	şw%	SE/4	NR14	NW12	5W%	SEZ.	MEN	NWK	SW2	SEV.	
<u>45</u>	218	27				27.2						12.9			祭子			5,6	55.4
95	21E	28					5,0												510
95	UÇ 🛛	18									4,0					3.3			7.3
95	UÉ	16								f	7.0	7.0	7.O			7.0			Z8.
																			95:7

Total acres not irrigated with ground water in 2005 _____ 95.7

6. The ground water right(s) used to irrigate the Irrigated Parcel is/are as follows:

32-2430 32-8402 32-8402 32-16051 32-16055 32-16055 32-16055 32-16055 32-16055 32-16055 32-16055 32-2243 32-2243 32-2243 32-2544 32-22544 32-2234 32-2234 32-223432-2234

Organic Billy Terrell

234

COMMITMENT TO CURTAIL PUMPING WATER DISTRICT 130

2005 Irrigation Season

, hereby certify and attest as follows:

1. 1 am the owner (or authorized agent having control) of the ground water-irrigated land in Water District 130 described below (the "Irrigated Parcel").

2. In response to recent orders issued by the Director, Idaho Department of Water Resources ("Director"), and with the intent to participate in the [circle one] North Snake/Magic Valley Ground Water District's mitigation or water replacement plan, I am voluntarily curtailing all ground water pumping to serve the Irrigated Parcel during the 2005 irrigation season. I will cooperate with the watermaster for Water District 130 to provide any necessary assurance that the Irrigated Parcel will not be irrigated with ground water in 2005.

3. The Irrigated Parcel was irrigated in 2004, or was <u>not</u> irrigated in 2004 due to voluntary curtailment in conformance with the interim mitigation or water replacement arrangements embodied in the March 15, 2004 Interim Agreement between the State of Idaho, ground water districts, and certain spring users.

4. Pursuant to this Commitment to Curtail Pumping, the Irrigated Parcel will not be irrigated with ground water during the 2005 irrigation season. If a crop can be produced on the Irrigated Parcel without the aid of irrigation, I reserve the right to cultivate and raise such a crop in 2005.

Туур	Rgc	Sec.	NEX				NW14				SW2				1	Totals			
1.1.2	1450		NEX	NW%	SWA	SEM	NEZ	NWV.	5%%	SEV.	NE14	NW%	5₩%	AET/	NEK	NWV.	5774	5E%	1
75	ZSE	9		[Γ				7	1		17		7	7		28
75	26E	8	7	7	2	7	17	7	7	2	2	7	7	7	7	2	17	17	92
75	25E	7	10								6	6	6	6_	5	5	5	5	54
75	25E	17					-	7	7										14
75	25E	13		-		}	7	17	2	7	7	2	7	7					46

5. The Irrigated Parcel is more particularly described as follows:

Total acres not irrigated with ground water in 2005

The ground water right(s) used to irrigate the Irrigated Parcel is/are as follows:

36 - 2415B $36 - 2315B$ $34 - 2315B$ $34 - 2315C$ $36 - 2315E$ $36 - 8257$ $36 - 8257$ $36 - 8259$ $36 - 8259$ $36 - 2142A$ $36 - 15380$ $36 - 2134$	32 - 2136 $32 - 2137$ $32 - 7189$ $32 - 7189$ $32 - 2138$ $32 - 2138$ $34 - 2139$ $34 - 2139$ $34 - 7192$ $32 - 7197$ $32 - 7197$ $32 - 7393$ $34 - 31077$	
34-7136		

350 -

COMMITMENT TO CURTAIL PUMPING WATER DISTRICT 130

2005 Irrigation Season

1. Har man Land Ranch, hereby certify and allest as follows:

1. I am the owner (or authorized agent having control) of the ground water-irrigated land in Water District 130 described below (the "Irrigated Parcel").

2. In response to recent orders issued by the Director, Idaho Department of Water Resources ("Director"), and with the intent to participate in the [circle one] North Snake/Magic Valley Ground Water District's mitigation or water replacement plan, I am voluntarily curtailing all ground water pumping to serve the Irrigated Parcel during the 2005 irrigation season. I will cooperate with the watermaster for Water District 130 to provide any necessary assurance that the Irrigated Parcel will not be irrigated with ground water in 2005.

3. The Irrigated Parcel was irrigated in 2004, or was <u>not</u> irrigated in 2004 due to voluntary curtailment in conformance with the interim mitigation or water replacement arrangements embodied in the March 15, 2004 Interim Agreement between the State of Idaho, ground water districts, and certain spring users.

4. Pursuant to this Commitment to Curtail Pumping, the Irrigated Parcel will not be irrigated with ground water during the 2005 irrigation season. If a crop can be produced on the Irrigated Parcel without the aid of irrigation, I reserve the right to cultivate and raise such a crop in 2005.

Twp	Rge	Sec.		N	EK.			N	N 14			SV	14			SI	374		Totals
			NEW	NW14	3W%	57.14	NEW	NWK	SW1/	58%	NEW.	NW	SW%	SE%	NEW	NW/2	SW74	SEM	
75	24E	19	7	7	7	2	7	7	7	2	2	7	7	7	7	2	7	7	102
75	24E	19					R	8	8	8	8	8	8	8					64
75	146	-24					9	9	9	9	8	8	8	8	8.8	8.8	88	8.8	107
75	246	25	7	7	2	17	6	6	6	2	2			12	6	2	6	6	77
											[ľ			1				

5. The Irrigated Parcel is more particularly described as follows:

Total scres not irrigated with ground water in 2005

6. The ground water right(s) used to irrigate the Irrigated Parcel is/are as follows:

36-2550 36-2315A 36-2315B 36-2315C 36-2315C 36-2315C 36-2315C 36-2315C 36-2315C 36-2357 36-8257 36-8259

general Low Ronal រាងកាខ

2005 Irrigation Season

1, Michael TECFORE, hereby certify and attest as follows:

I am the owner (or authorized agent having control) of the ground water-irrigated 1. land in Water District 130 described below (the "Irrigated Parcel").

2. In response to recent orders issued by the Director, Idaho Department of Water Resources ("Director"), and with the intent to participate in the [circle one] North Snake/Magic Valley Ground Water District's mitigation or water replacement plan, I am voluntarily curtailing all ground water pumping to serve the Irrigated Parcel during the 2005 irrigation season. I will cooperate with the watermaster for Water District 130 to provide any necessary assurance that the Irrigated Parcel will not be irrigated with ground water in 2005.

The Irrigated Parcel was irrigated in 2004, or was not irrigated in 2004 due to 3. voluntary curtailment in conformance with the interim mitigation or water replacement arrangements embodied in the March 15, 2004 Interim Agreement between the State of Idaho, ground water districts, and certain spring users.

4. Pursuant to this Commitment to Curtail Pumping, the Irrigated Parcel will not be irrigated with ground water during the 2005 irrigation season. If a crop can be produced on the Irrigated Parcel without the aid of irrigation, I reserve the right to cultivate and raise such a crop in 2005.

5. The Irrigated Parcel is more particularly described as follows:

wp	Rge	Sec.		P(1	314			N	N%			SV	N%			SI	E14	-	Totals
	1		NE%	NW%	SW%	SE%	NE%	NW4	S₩7/	56%	NE%	NW%	SW%	SE%	NE%	NW4	S₩%	SE%	
6	21	21	7	2.5															9.5
		28			7					7	<u>}</u>								15
									[
																		·	·

6. The ground water right(s) used to irrigate the Irrigated Parcel is/are as follows:

Michae (TELFORD Print name Machae Telford

6-8189

36-2552

36-1024

36 - 8191

36-2048

36-10025

36-2417

6-7002A

2005 Irrigation Season

T Faches, hereby certify and attest as follows:

I am the owner (or authorized agent having control) of the ground water-irrigated 1. land in Water District 130 described below (the "Irrigated Parcel").

2. In response to recent orders issued by the Director, Idaho Department of Water Resources ("Director"), and with the intent to participate in the [circle one] North Snake/Magic Valley Ground Water District's mitigation or water replacement plan, I am voluntarily curtailing all ground water pumping to serve the Irrigated Parcel during the 2005 irrigation season. I will cooperate with the watermaster for Water District 130 to provide any necessary assurance that the Irrigated Parcel will not be irrigated with ground water in 2005.

The Irrigated Parcel was irrigated in 2004, or was not irrigated in 2004 due to 3. voluntary curtailment in conformance with the interim mitigation or water replacement arrangements embodied in the March 15, 2004 Interim Agreement between the State of Idaho. ground water districts, and certain spring users.

Pursuant to this Commitment to Curtail Pumping, the Irrigated Parcel will not 4. be irrigated with ground water during the 2005 irrigation season. If a crop can be produced on the Irrigated Parcel without the aid of irrigation, I reserve the right to cultivate and raise such a crop in 2005.

5.	The Irrigated Parcel is more particularly described as follows:

Two	Rge	Sec.		NI	374		L	NY	NY4			SV	V%			S	5%		Total
	•••6•		NE%	NW/A	SW%	SEM	NE%	NW14	SW%	SE%	NE%	NW%	SW4	SE%	NE%	NW%	SWA	SE%	
6	21	23							5.2					(6.1	11,3
		22														3.6	7	7	17.0
										- 41013 701-									

Total acres not irrigated with ground water in 2005 28.9

6. The ground water right(s) used to irrigate the Irrigated Parcel is/are as follows:

36- 7882 B 36- 15360

<u>Auple</u> Farms Print name By <u>Acus Jelfon</u> Signature

2005 Irrigation Season

1. Michae TELFORD, hereby certify and attest as follows: Bing hami RHL Finimum

I am the owner (or authorized agent having control) of the ground water-irrigated 1. land in Water District 130 described below (the "Irrigated Parcel").

2. In response to recent orders issued by the Director, Idaho Department of Water Resources ("Director"), and with the intent to participate in the [circle one] North Snake/Magic Valley Ground Water District's mitigation or water replacement plan, I am voluntarily curtailing all ground water pumping to serve the Irrigated Parcel during the 2005 irrigation season. I will cooperate with the watermaster for Water District 130 to provide any necessary assurance that the Irrigated Parcel will not be irrigated with ground water in 2005.

The Irrigated Parcel was irrigated in 2004, or was not irrigated in 2004 due to 3. voluntary curtailment in conformance with the interim mitigation or water replacement arrangements embodied in the March 15, 2004 Interim Agreement between the State of Idaho, ground water districts, and certain spring users.

Pursuant to this Commitment to Curtail Pumping, the Irrigated Parcel will not 4. be irrigated with ground water during the 2005 irrigation season. If a crop can be produced on the Irrigated Parcel without the aid of irrigation. I reserve the right to cultivate and raise such a crop in 2005.

5. The Irrigated Parcel is more particularly described as follows:

Total
SE%
7.1
7

6. The ground water right(s) used to irrigate the Irrigated Parcel is/are as follows:

36-2432 B 36- 15121 36-7802 B

Michael Telforo Print name Machiel Jelforo Signature

2005 Irrigation Season

mes Annes T, hereby certify and attest as follows:

I am the owner (or authorized agent having control) of the ground water-irrigated land in Water District 130 described below (the "Irrigated Parcel").

In response to recent orders issued by the Director, Idaho Department of Water 2. Resources ("Director"), and with the intent to participate in the [circle one] North Snake/Magic Valley Ground Water District's mitigation or water replacement plan, I am voluntarily curtailing all ground water pumping to serve the Irrigated Parcel during the 2005 irrigation season. I will cooperate with the watermaster for Water District 130 to provide any necessary assurance that the Irrigated Parcel will not be irrigated with ground water in 2005.

3. The Irrigated Parcel was irrigated in 2004, or was not irrigated in 2004 due to voluntary curtailment in conformance with the interim mitigation or water replacement arrangements embodied in the March 15, 2004 Interim Agreement between the State of Idaho, ground water districts, and certain spring users.

Pursuant to this Commitment to Curtail Pumping, the Irrigated Parcel will not 4. be irrigated with ground water during the 2005 irrigation season. If a crop can be produced on the Irrigated Parcel without the aid of irrigation, I reserve the right to cultivate and raise such a crop in 2005.

5. The Irrigated Parcel is more particularly described as follows:

Rgc See	. L		N	5%			NV	V14			SV	N14		[SI	E14		Totals
		NE%	NW4	SW%	SE'4	NE44	NW4	SW%	SE'4	NE%	NW7.	5W%	SE%	NE%	NW%	SW%	SE%	a Gears
21 3	5	6.5	73	5.4	6.5				<u> </u>									25.
]									1
																		-
		1							CALLER & BELLE									
							·····				·····				· · · · · ·			~^
]		J				L	L			d with				Ļ	<u> </u>	L

6. The ground water right(s) used to irrigate the Irrigated Parcel is/are as follows:

36-2448 36-2458 36-7604

. 1

Michael TELFORD Print name Machael Telford Signature

2005 Irrigation Season

IELPOED, hereby certify and attest as follows: Backen Farm

I am the owner (or authorized agent having control) of the ground water-irrigated 1. land in Water District 130 described below (the "Irrigated Parcel").

In response to recent orders issued by the Director, Idaho Department of Water 2. Resources ("Director"), and with the intent to participate in the [circle one] North Snake/Magic Valley Ground Water District's mitigation or water replacement plan, I am voluntarily curtailing all ground water pumping to serve the Irrigated Parcel during the 2005 irrigation season. I will cooperate with the watermaster for Water District 130 to provide any necessary assurance that the Irrigated Parcel will not be irrigated with ground water in 2005.

The Irrigated Parcel was irrigated in 2004, or was not irrigated in 2004 due to 3. voluntary curtailment in conformance with the interim mitigation or water replacement arrangements embodied in the March 15, 2004 Interim Agreement between the State of Idaho, ground water districts, and certain spring users.

4. Pursuant to this Commitment to Curtail Pumping, the Irrigated Parcel will not be irrigated with ground water during the 2005 irrigation season. If a crop can be produced on the Irrigated Parcel without the aid of irrigation, I reserve the right to cultivate and raise such a crop in 2005.

5. The Irrigated Parcel is more particularly described as follows:

Two	Rec	Sec.		NI	5%			NV	N14			SV	¥%			SI	5%		Totals
			NE%	NW%	SW%	SE%	NE%	NW4	5W%	SE%	NEX	NWA	SW%	SE%	NE%	NW%	SW%	SE%	
_7	22	10	4.2	4.7	3.1	3.9	4.1	5.4	4.6	4.2	4.2	6.7	6.3	6.8	36.5	365	36.5	36.5	201.7
		15		18,7	28.9	28.9	54	6.1	6.1	7.2									125

Total acres not irrigated with ground water in 2005 329.7

6. The ground water right(s) used to irrigate the Irrigated Parcel is/are as follows:

36-2627 36 - 7443

۰ ،

Michael TELFORD Print name

2005 Irrigation Season

1. Michael Dr. Undland , hereby certify and attest as follows:

I am the owner (or authorized agent having control) of the ground water-irrigated 1. land in Water District 130 described below (the "Irrigated Parcel").

In response to recent orders issued by the Director, Idaho Department of Water 2. Resources ("Director"), and with the intent to participate in the [circle one] North Snake/Magic Valley Ground Water District's mitigation or water replacement plan, I am voluntarily curtailing all ground water pumping to serve the Irrigated Parcel during the 2005 irrigation season. I will cooperate with the watermaster for Water District 130 to provide any necessary assurance that the Irrigated Parcel will not be irrigated with ground water in 2005.

3. The Irrigated Parcel was irrigated in 2004, or was not irrigated in 2004 due to voluntary curtailment in conformance with the interim mitigation or water replacement arrangements embodied in the March 15, 2004 Interim Agreement between the State of Idaho, ground water districts, and certain spring users.

Pursuant to this Commitment to Curtail Pumping, the Irrigated Parcel will not 4. be irrigated with ground water during the 2005 irrigation season. If a crop can be produced on the Irrigated Parcel without the aid of irrigation, I reserve the right to cultivate and raise such a crop in 2005.

5. The Irrigated Parcel is more particularly described as follows:

Twp	Rge	Sec.		N	6%			NV	V%			SV	V%			SI	54		Totals
• • • P			NE%	NW%	SW%	SE%	NE%	MW%	SW%	SE4	NE%	NW%	5W%	SE%	NE%	NWK	SW%	SEV4	
6	22	34	6.8	7.1	4.5	6.0	5.5	5.6		7.5	6				6.5				55.5
6	22	27									4.9	4.5	4.7	5.3	4.9	5.5	4.9	4.5	39.6
6	22	28													4.5	5	5.4	6.1	21.0
6	22	33	6	8.5															14.5
																			,

Total acres not irrigated with ground water in 2005 130.6 - 05

6. The ground water right(s) used to irrigate the Irrigated Parcel is/are as follows:

36-2300 36-7055 36-7461

Michael D. Woodland

2005 Irrigation Season

1. Michael A , hereby certify and attest as follows:

1. I am the owner (or authorized agent having control) of the ground water-irrigated land in Water District 130 described below (the "Irrigated Parcel").

2. In response to recent orders issued by the Director, Idaho Department of Water Resources ("Director"), and with the intent to participate in the [circle one] North Snake/Magic Valley Ground Water District's mitigation or water replacement plan, I am voluntarily curtailing all ground water pumping to serve the Irrigated Parcel during the 2005 irrigation season. I will cooperate with the watermaster for Water District 130 to provide any necessary assurance that the Irrigated Parcel will not be irrigated with ground water in 2005.

The Irrigated Parcel was irrigated in 2004, or was not irrigated in 2004 due to 3. voluntary curtailment in conformance with the interim mitigation or water replacement arrangements embodied in the March 15, 2004 Interim Agreement between the State of Idaho, ground water districts, and certain spring users.

Pursuant to this Commitment to Curtail Pumping, the Irrigated Parcel will not 4. be irrigated with ground water during the 2005 irrigation season. If a crop can be produced on the Irrigated Parcel without the aid of irrigation, I reserve the right to cultivate and raise such a crop in 2005.

Twe	Rgc	Sec.		NI	E%			N	NY4			SV	V%			SI	E14		Totals
			NE%	NW14	SW%	SE%	NE%	NW1/4	SW%	SE%	NE%	NW%	S₩%	SEK	NEY	NW%	SW%	SE%	- duits
6	22	28					1		3.5	10.1			1.9		[· _				16.5
6	22	29		6:3	2.5	9.4			6.4	11					15	1.6			52,2
6	22	30	6.6																6.6
		19															2.8		2.8

5. The Irrigated Parcel is more particularly described as follows:

Total acres not irrigated with ground water in 2005

6. The ground water right(s) used to irrigate the Irrigated Parcel is/are as follows:

34 Acres - 04-44 Acres - 05

78.1

Michael D Woodland int name Muchael Woodland

36-2207 36-10197 36-2567 36-2674 36-15179

2005 Irrigation Season

I. Steve MCClellan, hereby certify and attest as follows:

I am the owner (or authorized agent having control) of the ground water-irrigated 1. land in Water District 130 described below (the "Irrigated Parcel").

In response to recent orders issued by the Director, Idaho Department of Water 2. Resources ("Director"), and with the intent to participate in the [circle one] North Snake/Magic Valley Ground Water District's mitigation or water replacement plan. I am voluntarily curtailing all ground water pumping to serve the Irrigated Parcel during the 2005 irrigation season. I will cooperate with the watermaster for Water District 130 to provide any necessary assurance that the Irrigated Parcel will not be irrigated with ground water in 2005.

The Irrigated Parcel was irrigated in 2004, or was not irrigated in 2004 due to 3. voluntary curtailment in conformance with the interim mitigation or water replacement arrangements embodied in the March 15, 2004 Interim Agreement between the State of Idaho, ground water districts, and certain spring users.

Pursuant to this Commitment to Curtail Pumping, the Irrigated Parcel will not 4. be irrigated with ground water during the 2005 irrigation season. If a crop can be produced on the Irrigated Parcel without the aid of irrigation, I reserve the right to cultivate and raise such a crop in 2005.

5. The Irrigated Parcel is more particularly described as follows:	
--	--

.

	Twp	Rge	Sec.		N	E%			N	N14			SI	V%			S	E%		Totals
		- mer	000	NE%	NW%	SW%	SE%	NE/A	NW4	SW%	SE%	NE%	NW%	SW%	SE%	NE%	NW%	SW%	SE%	
rinegar	85	27E	31								<u>.</u>					5	5	5	5	20
rineg av Isclellan	85	2.2G	6			3	22.9			15.8	22.1	#9		1.9	3			0.4		69.1
											[[[ļ		
						 	L					ļ				ļ				
				<u> </u>	<u> </u>	[<u> </u>					<u> </u>		[l			<u> </u>

89.1 Total acres not irrigated with ground water in 2005

36-2245 36-2265 36-4004

6. The ground water right(s) used to irrigate the Irrigated Parcel is/are as follows: 36-7/13

<u>Steve McClellan</u> Print name <u>Steve McCellan</u>

2005 Irrigation Season

1. Perry Van lassell , hereby certify and attest as follows:

I am the owner (or authorized agent having control) of the ground water-irrigated 1. land in Water District 130 described below (the "Irrigated Parcel").

In response to recent orders issued by the Director, Idaho Department of Water 2. Resources ("Director"), and with the intent to participate in the [circle one] North Snake/Magic Valley Ground Water District's mitigation or water replacement plan, I am voluntarily curtailing all ground water pumping to serve the Irrigated Parcel during the 2005 irrigation season. I will cooperate with the watermaster for Water District 130 to provide any necessary assurance that the Irrigated Parcel will not be irrigated with ground water in 2005.

3. The Irrigated Parcel was irrigated in 2004, or was not irrigated in 2004 due to voluntary curtailment in conformance with the interim mitigation or water replacement arrangements embodied in the March 15, 2004 Interim Agreement between the State of Idaho, ground water districts, and certain spring users.

4 Pursuant to this Commitment to Curtail Pumping, the Irrigated Parcel will not be irrigated with ground water during the 2005 irrigation season. If a crop can be produced on the Irrigated Parcel without the aid of irrigation, I reserve the right to cultivate and raise such a crop in 2005.

5. The Irrigated Parcel is more particularly described as follows:

Two	Hee	Sec	[N	C74			NN	NY4			51	N%		L	SI	374		Totak
	-6-		MES	NW154	594%	SE'4	NEX	NWZ	516%	SE%	NES	NW5%	SWX	SE%	NEW	NW %	5W%	SEY.	Locar
7	21E	35	20.5				[Į.		}					[{			20.5
7	SIE	34	16.5						T	{]	[14.0	[[32.4	62.9
\mathbf{r}	SIF	28	11.9												1				11.9
						<u> </u>									<u> </u>			<u> </u>	
								ļ											
									T	otal ac	es not	irrigate	ed with	eroua	d wate	in 20)5	95.	3

6. The ground water right(s) used to irrigate the Irrigated Parcel is/are as follows:

36- 02351 36- 02387 36- 07010 36- 07784B 36- 07784A

erry Un Tassell

2005 Irrigation Season

1, RANDY GILLETTE, hereby certify and attest as follows:

I am the owner (or authorized agent having control) of the ground water-irrigated 1. land in Water District 130 described below (the "Irrigated Parcel").

In response to recent orders issued by the Director, Idaho Department of Water Resources ("Director"), and with the intent to participate in the [circle one] North Snake/Magic Valley Ground Water District's mitigation or water replacement plan, I am voluntarily curtailing all ground water pumping to serve the Irrigated Parcel during the 2005 irrigation season. I will cooperate with the watermaster for Water District 130 to provide any necessary assurance that the Irrigated Parcel will not be irrigated with ground water in 2005.

The Irrigated Parcel was irrigated in 2004, or was not irrigated in 2004 due to 3. voluntary curtailment in conformance with the interim mitigation or water replacement arrangements embodied in the March 15, 2004 Interim Agreement between the State of Idaho, ground water districts, and certain spring users.

Pursuant to this Commitment to Curtail Pumping, the Irrigated Parcel will not 4. be irrigated with ground water during the 2005 irrigation season. If a crop can be produced on the Irrigated Parcel without the aid of irrigation, I reserve the right to cultivate and raise such a crop in 2005.

#	r	1	r	T	NIX	EX				N/4		r	<u>e1</u>			T				T
	Тмр	Rge	Sec.	NEX	NW%	5W4	SE%	NE%	NW%	SW%	SE%	NEX	NW4	5W%	SE%	NE%	NW4	5W4	SE%	Totals
6-7435		22E	12		6.6	8.9	11.3											6.0		32.8
5-7046	8-5	22.E	12									45	4.3		4.7					13.0
6-2600	8-5	22E							4.5	5.8	3.2									13.5
6-2669	8-5	22E	14	5.6	35.8											7.3	7.7	1.7	1.5	59,6
6-7626	8-5	228	23							5.2	11.5									16.7
		• • • • •		•															175	

5. The Irrigated Parcel is more particularly described as follows:

ATER RIGHTS

Total acres not irrigated with ground water in 2005 135.6

The ground water right(s) used to irrigate the Irrigated Parcel is/are as follows: 6.

RANDY GILLETTE Print name

Ronal Gillett

2005 Irrigation Season

1. RANDY GILLETTE, hereby certify and attest as follows:

1. I am the owner (or authorized agent having control) of the ground water-irrigated land in Water District 130 described below (the "Irrigated Parcel").

2. In response to recent orders issued by the Director, Idaho Department of Water Resources ("Director"), and with the intent to participate in the [circle one] North Snake/Magic Valley Ground Water District's mitigation or water replacement plan, I am voluntarily curtailing all ground water pumping to serve the Irrigated Parcel during the 2005 irrigation season. I will cooperate with the watermaster for Water District 130 to provide any necessary assurance that the Irrigated Parcel will not be irrigated with ground water in 2005.

3. The Irrigated Parcel was irrigated in 2004, or was <u>not</u> irrigated in 2004 due to voluntary curtailment in conformance with the interim mitigation or water replacement arrangements embodied in the March 15, 2004 Interim Agreement between the State of Idaho, ground water districts, and certain spring users.

4. Pursuant to this Commitment to Curtail Pumping, the Irrigated Parcel will not be irrigated with ground water during the 2005 irrigation season. If a crop can be produced on the Irrigated Parcel without the aid of irrigation, I reserve the right to cultivate and raise such a crop in 2005.

	Two	Rge	Sec.		N	94			NN	N%			SV	¥4			SI	6%		Totak
				NE%	NW2	SW'A	SE%	NE%	NW%	SW%	SE%	NE%	NW%	SW%	SE%	NE%	NW%	SW%	SE%	I VIAL
io A Soa	8-5	23E	.7									7,4	4.7							12.
	8-5	23E	18							11.3	63									17.0
69 A	8-5	23E	18									21,6	2.1	2.4	1.1					27.3
40	8-5	23E	8										5.6	6.3						11.9
	×					<u> </u>		1									1			

667

5. The Irrigated Parcel is more particularly described as follows:

Total acres not irrigated with ground water in 2005 _____ 69.1

6. The ground water right(s) used to irrigate the Irrigated Parcel is/are as follows:

RANDY GELLETTE 'rint name∕

Signature

. .

2005 Irrigation Season

I. RANDY GILLETTE, hereby certify and attest as follows:

1 am the owner (or authorized agent having control) of the ground water-irrigated 1. land in Water District 130 described below (the "Irrigated Parcel").

In response to recent orders issued by the Director, Idaho Department of Water Resources ("Director"), and with the intent to participate in the [circle one] North Snake/Magic Valley Ground Water District's mitigation or water replacement plan, I am voluntarily curtailing all ground water pumping to serve the Irrigated Parcel during the 2005 irrigation season. I will cooperate with the watermaster for Water District 130 to provide any necessary assurance that the Irrigated Parcel will not be irrigated with ground water in 2005.

The Irrigated Parcel was irrigated in 2004, or was not irrigated in 2004 due to 3. voluntary curtailment in conformance with the interim mitigation or water replacement arrangements embodied in the March 15, 2004 Interim Agreement between the State of Idaho, ground water districts, and certain spring users.

Pursuant to this Commitment to Curtail Pumping, the Irrigated Parcel will not 4. be irrigated with ground water during the 2005 irrigation season. If a crop can be produced on the Irrigated Parcel without the aid of irrigation, I reserve the right to cultivate and raise such a crop in 2005.

; <i>11</i>	Twn	Rge	Sec.	l	<u>NI</u>	E <u>14</u>			18	N14				N%			SI	C14		Totals
· · · · · · · ·	1 '			NE%	N₩%	SW%	SE%	NE%	NW%	SW%	SE%	NEV	NW'4	SW4	SEX	NE%	NW%	S₩%	SE%	
-11413	8-S	22E	14				119.7												103.6	223,
6-7340	8-5	23E	Ś					1.7	2.9	1.6	3.4									9.6
-2250A	8-5	23E	7											6.96	$[S, \beta]$					15.3
6-2250A 6-1250A 6-1269B	8-S	23Æ	18					6.3	8.6											14.4
5-22.69B	8-5	23E	19							3.9										3.9

The Irrigated Parcel is more particularly described as follows:

5.

Total acres not irrigated with ground water in 2005 -266.5

6. The ground water right(s) used to irrigate the Irrigated Parcel is/are as follows:

FANDY GILLETTE Print name

Signature

2005 Irrigation Season

I. FRANK SUCHAN , hereby certify and attest as follows:

I am the owner (or authorized agent having control) of the ground water-irrigated 1 land in Water District 130 described below (the "Irrigated Parcel").

In response to recent orders issued by the Director, Idaho Department of Water 2. Resources ("Director"), and with the intent to participate in the [circle one] North Snake/Magic Valley Ground Water District's mitigation or water replacement plan, I am voluntarily curtailing all ground water pumping to serve the Irrigated Parcel during the 2005 irrigation season. I will cooperate with the watermaster for Water District 130 to provide any necessary assurance that the Irrigated Parcel will not be irrigated with ground water in 2005.

3. The Irrigated Parcel was irrigated in 2004, or was not irrigated in 2004 due to voluntary curtailment in conformance with the interim mitigation or water replacement arrangements embodied in the March 15, 2004 Interim Agreement between the State of Idaho, ground water districts, and certain spring users.

Pursuant to this Commitment to Curtail Pumping, the Irrigated Parcel will not 4. be irrigated with ground water during the 2005 irrigation season. If a crop can be produced on the Irrigated Parcel without the aid of irrigation. I reserve the right to cultivate and raise such a crop in 2005.

5. The Irrigated Parcel is more particularly described as follows:

Twe	-	filme-		N	1%			M	V 1/4			S V	14			51	74		Table
		-	MB%	NWX	5W%	SEM	NEK	NWK	SWI	864	NEM	NWI	511%		MEX	NWN		JEN.	
85	22E	16			10	10			10	.10	40	40	40	40	40	40	40	40	360
85	27E	17													40	40	40	40	160
																			and the state

Total acres not irrigated with ground water in 2005 520

The ground water right(s) used to irrigate the Irrigated Parcel is/are as follows: б. 36-12454

FRANK SUCHAN Print Dame Frank Suchan 6-12-05

ĺ

2005 Irrigation Season

NEBAUL Forms hereby certify and attest as follows: I. Darwin

1. I am the owner (or authorized agent having control) of the ground water-irrigated land in Water District 130 described below (the "Irrigated Parcel").

In response to recent orders issued by the Director, Idaho Department of Water 2. Resources ("Director"), and with the intent to participate in the [circle one] North Snake/Magic Valley Ground Water District's mitigation or water replacement plan, I am voluntarily curtailing all ground water pumping to serve the Irrigated Parcel during the 2005 irrigation season. I will cooperate with the watermaster for Water District 130 to provide any necessary assurance that the Irrigated Parcel will not be irrigated with ground water in 2005.

The Irrigated Parcel was irrigated in 2004, or was not irrigated in 2004 due to 3. voluntary curtailment in conformance with the interim mitigation or water replacement arrangements embodied in the March 15, 2004 Interim Agreement between the State of Idaho, ground water districts, and certain spring users.

4 Pursuant to this Commitment to Curtail Pumping, the Irrigated Parcel will not be irrigated with ground water during the 2005 irrigation season. If a crop can be produced on the Irrigated Parcel without the aid of irrigation, I reserve the right to cultivate and raise such a crop in 2005.

5. The Irrigated Parcel is more particularly described as follows:

Twp	Rge	Sec.		N	E14			N	NYA			SV	V%			SI	514		Totals
***	~~~	Liona -	NE%	NW14	SW4	5E%	NE%	NW%	SW%	SE%	NB%	NW%	SW1/4	SE%	NE%	NW%	SW%	SE%	
75	23E	35	8			8	^	8	8										32
				·												l			
									i										
									Т	otal aci	es not	irrigate	d with	groun	d wate	r in 200)5		32

6. The ground water right(s) used to irrigate the Irrigated Parcel is/are as follows:

36-2070 P # 36- 7529F

urhe NeiBAur intname

2005 Irrigation Season

, hereby certify and attest as follows: I. 7

I am the owner (or authorized agent having control) of the ground water-irrigated 1. land in Water District 130 described below (the "Irrigated Parcel").

In response to recent orders issued by the Director, Idaho Department of Water 2. Resources ("Director"), and with the intent to participate in the [circle one] North Snake/Magic Valley Ground Water District's mitigation or water replacement plan, I am voluntarily curtailing all ground water pumping to serve the Irrigated Parcel during the 2005 irrigation season. I will cooperate with the watermaster for Water District 130 to provide any necessary assurance that the Irrigated Parcel will not be irrigated with ground water in 2005.

The Irrigated Parcel was irrigated in 2004, or was not irrigated in 2004 due to 3. voluntary curtailment in conformance with the interim mitigation or water replacement arrangements embodied in the March 15, 2004 Interim Agreement between the State of Idaho, ground water districts, and certain spring users.

4. Pursuant to this Commitment to Curtail Pumping, the Irrigated Parcel will not be irrigated with ground water during the 2005 irrigation season. If a crop can be produced on the Irrigated Parcel without the aid of irrigation, I reserve the right to cultivate and raise such a crop in 2005.

5. The Irrigated Parcel is more particularly described as follows:

Twp	Rge	Sec.		N	14			N	N%			SV	<u>v</u> %			SF	14		Totals
			HE Z	NW%	SW%	5E%	NE%	NW%	SW%	SE%	NE14	NW%	SW%	SE%	NE%	FW%	SW%	SE%	TORES
75	23E	33	7	7												6.4		7	27.4
																			_
																·			
		····																	

Total acres not irrigated with ground water in 2005 27.4

6. The ground water right(s) used to irrigate the Irrigated Parcel is/are as follows:

36-2230

RONALD Jones Print name Ronald Jones Signature

2005 Irrigation Season , hereby certify and attest as follows:

1. I am the owner (or authorized agent having control) of the ground water-irrigated land in Water District 130 described below (the "Irrigated Parcel").

2. In response to recent orders issued by the Director, Idaho Department of Water Resources ("Director"), and with the intent to participate in the [circle one] North Snake/<u>Magic</u> <u>Valley Ground Water</u> District's mitigation or water replacement plan, I am voluntarily curtailing all ground water pumping to serve the Irrigated Parcel during the 2005 irrigation season. I will cooperate with the watermaster for Water District 130 to provide any necessary assurance that the Irrigated Parcel will not be irrigated with ground water in 2005.

3. The Irrigated Parcel was irrigated in 2004, or was <u>not</u> irrigated in 2004 due to voluntary curtailment in conformance with the interim mitigation or water replacement arrangements embodied in the March 15, 2004 Interim Agreement between the State of Idaho, ground water districts, and certain spring users.

4. Pursuant to this Commitment to Curtail Pumping, the Irrigated Parcel will not be irrigated with ground water during the 2005 irrigation season. If a crop can be produced on the Irrigated Parcel without the aid of irrigation, I reserve the right to cultivate and raise such a crop in 2005.

Terp	Rge	Sec.		N I	E%			NY	14			SV	Y%			SI	5%		Totals
	~~~		NE%	XW%	SW%	SEV.	NE%	NW%	SW14	SE%	NE%	RW%.	5W%	SE%	ME 1/4	NW%	SW%	SE%	
6-5	21E	30	5.9	5.5	6.5	6.4	7,8		5	3.5	7	15	15	7	5.6	9.9	6.75	6.75	113.6
6-5	21E	29						7-2	6.2			7	$\hat{c}$	10					36.4
6.5	21E	31	16				2	1.7	6			, ,							9.7
6-5	ZE	32						9											9
6-5	91E	19															4	4	÷ 🕄

5. The Irrigated Parcel is more particularly described as follows:

6-04058A 6-07066 6-15363 6-11124 6-07690A

6.

Total acres not irrigated with ground water in 2005 -176.7

The ground water right(s) used to irrigate the Irrigated Parcel is/are as follows:

A Cê Print name

Signature

2005 Irrigation Season , hereby certify and attest as follows:

1. I am the owner (or authorized agent having control) of the ground water-irrigated land in Water District 130 described below (the "Irrigated Parcel").

2. In response to recent orders issued by the Director, Idaho Department of Water Resources ("Director"), and with the intent to participate in the [circle one] North Snake/Magic Valley Ground Water District's mitigation or water replacement plan, I am voluntarily curtailing all ground water pumping to serve the Irrigated Parcel during the 2005 irrigation season. I will cooperate with the watermaster for Water District 130 to provide any necessary assurance that the Irrigated Parcel will not be irrigated with ground water in 2005.

3. The Irrigated Parcel was irrigated in 2004, or was <u>not</u> irrigated in 2004 due to voluntary curtailment in conformance with the interim mitigation or water replacement arrangements embodied in the March 15, 2004 Interim Agreement between the State of Idaho, ground water districts, and certain spring users.

4. Pursuant to this Commitment to Curtail Pumping, the Irrigated Parcel will not be irrigated with ground water during the 2005 irrigation season. If a crop can be produced on the Irrigated Parcel without the aid of irrigation, I reserve the right to cultivate and raise such a crop in 2005.

5.	The Irrigated Parcel is more p	particularly described as follows:
----	--------------------------------	------------------------------------

6-15372	T₩p	Rge	Sec.		NI	E%			N	W%			61	N%	<u> </u>		5	E14		Totals
0				NE%	N₩%	SW%	SE%	NE%	NW%	SW%	SE%	NE%	NW%	SW%	SE%	NE%	NW%	SW%	SEM	
7420 8	75,	2 E.	17													7.5	7.4	7.9	7.4	30.2
6-7038-8	75.	JE	16									6,15	5.3	5.4	6.1	2.7	6.15	6.1		37,9
1 15155	65,	RE	34	6	5.6			36								6	7,2	2,5	9	72.3
6-15155 6-02640 6-02641	651	218	35						R				.7	5						14
6-021040																				
6-02641		phil	10:45	け	<u>5</u> .					Т	otal ac	res not	irrigate	ed with	groun	d water	in 200	)5	151	1.4

6. The ground water right(s) used to irrigate the Irrigated Parcel is/are as follows:

Print name

Signature

2005 Irrigation Season

ober Toon , hereby certify and attest as follows: I.

I am the owner (or authorized agent having control) of the ground water-irrigated 1. land in Water District 130 described below (the "Irrigated Parcel").

In response to recent orders issued by the Director, Idaho Department of Water 2. Resources ("Director"), and with the intent to participate in the [circle one] North Snake/Magic Valley Ground Water District's mitigation or water replacement plan, I am voluntarily curtailing all ground water pumping to serve the Irrigated Parcel during the 2005 irrigation senson. I will cooperate with the watermaster for Water District 130 to provide any necessary assurance that the Irrigated Parcel will not be irrigated with ground water in 2005.

The Irrigated Parcel was irrigated in 2004, or was not irrigated in 2004 due to 3. voluntary curtailment in conformance with the interim mitigation or water replacement arrangements embodied in the March 15, 2004 Interim Agreement between the State of Idaho, ground water districts, and certain spring users.

4. Pursuant to this Commitment to Curtail Pumping, the Irrigated Parcel will not be irrigated with ground water during the 2005 irrigation season. If a crop can be produced on the Irrigated Parcel without the aid of irrigation, I reserve the right to cultivate and raise such a crop in 2005.

The Irrigated Parcel is more particularly described as follows: 5.

E

16-2053

6-2479 6-7588 6-15121 6.

	Twp	Rec	See.		N	<u> </u>			N	N%		<u> </u>	SV	V%			SI	34		Totais
				NE%	NW%	<b>SW1</b> 4	8%	NEK	NW%	SW%	SE14	NE%	NW%	SW%	5274	NE%	NW%	SW%	SE4	
	7.5	ZIE	15											6	3	6.5		Ø	9.4	32.6
	7-5	PLE.	32	4	6	6.	6.4	5	6	5.4	6.1									45
	.7.5	212	3	6	6.1	6.2	63	6.1	7,8	7.2	7									52.
			6			at we do to a lot to	7	3			6				7				7	30.6
,			35															6.9		6.9
82A 37.B 94A			<u>ss</u> Farm				r			<u> </u> т	tet ac	es not	irrigate	d with	oroun	d water	in 200		17	7

The ground water right(**s**) used to irrigate the Irrigated Parcel is/are as follows:

int name

Signature

2005 Irrigation Season

1 Dean Stevenson, hereby certify and attest as follows:

1. I am the owner (or authorized agent having control) of the ground water-irrigated land in Water District 130 described below (the "Irrigated Parcel").

2. In response to recent orders issued by the Director, Idaho Department of Water Resources ("Director"), and with the intent to participate in the [circle one] North Snake/Magic Valley Ground Water District's mitigation or water replacement plan, I am voluntarily curtailing all ground water pumping to serve the Irrigated Parcel during the 2005 irrigation season. I will cooperate with the watermaster for Water District 130 to provide any necessary assurance that the Irrigated Parcel will not be irrigated with ground water in 2005.

3. The Irrigated Parcel was irrigated in 2004, or was <u>not</u> irrigated in 2004 due to voluntary curtailment in conformance with the interim mitigation or water replacement arrangements embodied in the March 15, 2004 Interim Agreement between the State of Idaho, ground water districts, and certain spring users.

4. Pursuant to this Commitment to Curtail Pumping, the Irrigated Parcel will not be irrigated with ground water during the 2005 irrigation season. If a crop can be produced on the Irrigated Parcel without the aid of irrigation, I reserve the right to cultivate and raise such a crop in 2005.

NE% NW1/4 SW% SEZ Two Rge Sec. NE% NW% | SW% SE% NW4 SW4 SE% NW% S₩% SE% NEV. NW% SW14 NE% NE% SEV 29 8.2 7.5 7.5 23E 6.9 9.9 8.5 8. 7 7.5 5 3E|30 7.**5** 7.5 7.5 7.5 6 3E 37 <

5. The Irrigated Parcel is more particularly described as follows:

Total acres not irrigated with ground water in 2005 / 36.40

Total

The ground water right(s) used to irrigate the Irrigated Parcel is/are as follows:

36-2454 C 36-2630 A 36-7007 C 36-7956 A 36-8619 A 36-2630 B 36-7007 D 36 - 7956 B 36-8619 B

6.

Signature

2005 Irrigation Season

I. John Stevensoh _____, hereby certify and attest as follows:

I am the owner (or authorized agent having control) of the ground water-irrigated 1. land in Water District 130 described below (the "Irrigated Parcel").

In response to recent orders issued by the Director, Idaho Department of Water 2. Resources ("Director"), and with the intent to participate in the [circle one] North Snake/Magic Valley Ground Water District's mitigation or water replacement plan, I am voluntarily curtailing all ground water oumping to serve the Irrigated Parcel during the 2005 irrigation season. I will cooperate with the watermaster for Water District 130 to provide any necessary assurance that the Irrigated Parcel will not be irrigated with ground water in 2005,

The Irrigated Parcel was irrigated in 2004, or was not irrigated in 2004 due to 3. voluntary curtailment in conformance with the interim mitigation or water replacement arrangements embodied in the March 15, 2004 Interim Agreement between the State of Idaho, ground water districts, and certain spring users.

4. Pursuant to this Commitment to Curtail Pumping, the Irrigated Parcel will not be irrigated with ground water during the 2005 irrigation season. If a crop can be produced on the Irrigated Parcel without the aid of irrigation, I reserve the right to cultivate and raise such a crop in 2005.

5. The Irrigated Parcel is more particularly described as follows:

Тур	Rge	Sec.		N	E%			N	N14		L	51	N%			SI	8%		Total
r			NE4	NW14	SW1/4	SE%	NE%	NW%	SW%	SE%	NE%	NWK	SW%	SEV.	NE%	NWK	SW%	SE%	
75	23E	23					256	40	40	25.6									131.
75	23E	25	1.3	2.		1.3	7	6.9	6.7	17	3.9	2.2	1.6	4.1	2.1			2.2	48
75	23E	26	1.5	1.5	1.5	1.5													6
75	DE	36	2		1	1.6	3.5	1.5	1.1	2.0					T		Γ		11.7

Total acres not irrigated with ground water in 2005 /96.9

The ground water right(s) used to irrigate the Irrigated Parcel is/are as follows:

36-2070 L 36-7529 C 36-2070 G 36 - 7529 G 36 - 2070 Q 36 - 7529 Q 36 - 11893

6.

John F. STEVENSON Print name John a. Stevenson

2005 Irrigation Season

Kerbs (Routh owners

1, <u>Stevenson & Sons L.L.C</u>, hereby certify and attest as follows:

I am the owner (or authorized agent having control) of the ground water-irrigated land in Water District 130 described below (the "Irrigated Parcel").

2. In response to recent orders issued by the Director, Idaho Department of Water Resources ("Director"), and with the intent to participate in the [circle one] North Snake/Magic Valley Ground Water District's mitigation or water replacement plan, I am voluntarily curtailing all ground water pumping to serve the Irrigated Parcel during the 2005 irrigation season. I will cooperate with the watermaster for Water District 130 to provide any necessary assurance that the Irrigated Parcel will not be irrigated with ground water in 2005.

3. The Irrigated Parcel was irrigated in 2004, or was not irrigated in 2004 due to voluntary curtailment in conformance with the interim mitigation or water replacement arrangements embodied in the March 15, 2004 Interim Agreement between the State of Idaho, ground water districts, and certain spring users.

Pursuant to this Commitment to Curtail Pumping, the Irrigated Parcel will not 4. be irrigated with ground water during the 2005 irrigation season. If a crop can be produced on the Irrigated Parcel without the aid of irrigation, I reserve the right to cultivate and raise such a crop in 2005.

Twp	Rge	Sec.		N	E14			N	N%			SV	V%			SI	EV4		Totals
- · · · ·			NE%	NWV4	5W%	SE%	NE%	NWV/	SW%	SE%	NE%	NW4	SWV4	SE%	NE%	NW%	SW%	SE%	1.000
65	22E	36			7	1		7		7	7			7	7	7	7		63
											,,							1	

5. The Irrigated Parcel is more particularly described as follows:

> Total acres not irrigated with ground water in 2005 63

6. The ground water right(s) used to irrigate the Irrigated Parcel is/are as follows:

36-2727 36-7495

Stevenson 5500, L.L.C. Dean Stevenson Print name Mullan 1.L.C. By M.J. Man Signature

2005 Irrigation Season

# I, Mitchell Neibour, Mack Nerben hereby certify and attest as follows:

1. I am the owner (or authorized agent having control) of the ground water-irrigated land in Water District 130 described below (the "Irrigated Parce!").

2. In response to recent orders issued by the Director, Idaho Department of Water Resources ("Director"), and with the intent to participate in the [circle one] North Snake/Magic Valley Ground Water District's mitigation or water replacement plan, I am voluntarily curtailing all ground water pumping to serve the Irrigated Parcel during the 2005 irrigation season. I will cooperate with the watermaster for Water District 130 to provide any necessary assurance that the Irrigated Parcel will not be irrigated with ground water in 2005.

3. The Irrigated Parcel was irrigated in 2004, or was <u>not</u> irrigated in 2004 due to voluntary curtailment in conformance with the interim mitigation or water replacement arrangements embodied in the March 15, 2004 Interim Agreement between the State of Idaho, ground water districts, and certain spring users.

4. Pursuant to this Commitment to Curtail Pumping, the Irrigated Parcel will not be irrigated with ground water during the 2005 irrigation season. If a crop can be produced on the Irrigated Parcel without the aid of irrigation, I reserve the right to cultivate and raise such a crop in 2005.

Twp	Rge	Sec.		N	E%			N	W%			S¥	V%			SI	514		Totals
			FE%	NW%	SW14	SE%	NE%	NW%	5W%	SE4	NE%	NW%	SW4	SE4	NE%	NW%	SW/4	SE%	
15	23E	34	1.5	9.4	9.1	9.2	2.6	1	2.3	a.7		~~	-	-	9.7	9.6	8.4	9.1	73.6
75	93E	27									8	8.6	9.8	9,5				}	35.9

5. The Irrigated Parcel is more particularly described as follows:

Total acres not irrigated with ground water in 2005 109.5

6. The ground water right(s) used to irrigate the Irrigated Parcel is/are as follows:

36-11893 36-7529H 36-2070H 36-2070F 36-7529B 36-7529A 36-2070K 36-2070K

Print name

Signature

2005 Irrigation Season

I. SUSAN NEIBAUL , hereby certify and attest as follows:

I am the owner (or authorized agent having control) of the ground water-irrigated 1. land in Water District 130 described below (the "Irrigated Parcel").

2. In response to recent orders issued by the Director, Idaho Department of Water Resources ("Director"), and with the intent to participate in the [circle one] North Snake/Magic Valley Ground Water District's mitigation or water replacement plan, I am voluntarily curtailing all ground water pumping to serve the Irrigated Parcel during the 2005 irrigation season. I will cooperate with the watermaster for Water District 130 to provide any necessary assurance that the Irrigated Parcel will not be irrigated with ground water in 2005.

The Irrigated Parcel was irrigated in 2004, or was not irrigated in 2004 due to 3. voluntary curtailment in conformance with the interim mitigation or water replacement arrangements embodied in the March 15, 2004 Interim Agreement between the State of Idaho, ground water districts, and certain spring users.

Pursuant to this Commitment to Curtail Pumping, the Irrigated Parcel will not 4. be irrigated with ground water during the 2005 irrigation season. If a crop can be produced on the Irrigated Parcel without the aid of irrigation, I reserve the right to cultivate and raise such a crop in 2005.

5. The Irrigated Parcel is more particularly described as follows:

Тур	Rge	Sec.		N	64			N	NV4			SV	V%			SI	374		Totals
	-6-	500	NE%	NW%	SW14	SE%	NE%	NW4	SW%	SE14	NE%	NW%	\$₩%	SE%	NE%	NW2	SW14	SE%	
15	23E	27	I	85	8.8	93	28	ſ	8.9	7.8									51.5
7.S	23E	28			9.1														9.1

Total acres not irrigated with ground water in 2005 60.6

6. The ground water right(s) used to irrigate the Irrigated Parcel is/are as follows:

36-15213 36-7490 36-15a12 36- 2230 5

Susan Neibaur Print name Auna Milan

2005 Irrigation Season

Bill Hepworth, hereby certify and attest as follows:

I am the owner (or authorized agent having control) of the ground water-irrigated 1. land in Water District 130 described below (the "Irrigated Parcel").

In response to recent orders issued by the Director, Idaho Department of Water 2. Resources ("Director"), and with the intent to participate in the [circle one] North Snake/Magic Valley Ground Water District's mitigation or water replacement plan, I am voluntarily curtailing all ground water pumping to serve the Irrigated Parcel during the 2005 irrigation season. I will cooperate with the watermaster for Water District 130 to provide any necessary assurance that the Irrigated Parcel will not be irrigated with ground water in 2005.

The Irrigated Parcel was irrigated in 2004, or was not irrigated in 2004 due to 3. voluntary curtailment in conformance with the interim mitigation or water replacement arrangements embodied in the March 15, 2004 Interim Agreement between the State of Idaho. ground water districts, and certain spring users.

Pursuant to this Commitment to Curtail Pumping, the Irrigated Parcel will not 4. be irrigated with ground water during the 2005 irrigation season. If a crop can be produced on the Irrigated Parcel without the aid of irrigation, I reserve the right to cultivate and raise such a crop in 2005.

Twp	Rge	Sec.		NI	E%			N	N%		<u> </u>	SV	V%		l	SI	<u>54</u>		Totals
- "P	~~~~~		NE%	NW%	SW14	SE%	NE%	NW%	SW%	SE%	NE%	NW4	SW%	SE4	NE%	NW%	SW14	SE%	
95	25E	16			11	1									19		7	9	47
95	ZSE	26									4	7	6	7	7	2	7	7	52
95	25 E	27	5	5	5	5	5	3	5	5									38
95	ZSE	35	7	7	7	7	7	7	7	7									56
25	25E	31													7	7	7	2	2.8

5. The Irrigated Parcel is more particularly described as follows:

> Total acres not irrigated with ground water in 2005 249

6. The ground water right(s) used to irrigate the Irrigated Parcel is/are as follows: 45-7160

45-2458 5-2453 45-13775

45-2752

90 2SE 72

2005 Irrigation Season

I am the owner (or authorized agent having control) of the ground water-irrigated

1. land in Water District 130 described below (the "Irrigated Parcel").

2. In response to recent orders issued by the Director, Idaho Department of Water Resources ("Director"), and with the intent to participate in the [circle one] North Snake/Magic Valley Ground Water District's mitigation or water replacement plan. I am voluntarily curtailing all ground water pumping to serve the Irrigated Parcel during the 2005 irrigation season. I will cooperate with the watermaster for Water District 130 to provide any necessary assurance that the Irrigated Parcel will not be irrigated with ground water in 2005.

3. The Irrigated Parcel was irrigated in 2004, or was not irrigated in 2004 due to voluntary curtailment in conformance with the interim mitigation or water replacement arrangements embodied in the March 15, 2004 Interim Agreement between the State of Idaho. ground water districts, and certain spring users.

4. Pursuant to this Commitment to Curtail Pumping, the Irrigated Parcel will not be irrigated with ground water during the 2005 irrigation season. If a crop can be produced on the Irrigated Parcel without the aid of irrigation, I reserve the right to cultivate and raise such a crop in 2005.

				0				1	-	,						
Rge	Sec.		N	E%		1	NV	₩%		I	SV	V%			SE	614
 nge		NE%	NW%	SW4	SE14	NE%	NW%	SW%	SE%	NE%	NW%	SW%	SE4	NE%	NW4	SW%
RJF	32															
	-						[									-

5. The Irrigated Parcel is more particularly described as follows:

> 188 Total acres not irrigated with ground water in 2005

Tetals

160 7

2 7

0

SE¼ 60

6. The ground water right(s) used to irrigate the Irrigated Parcel is/are as follows:

36-22308 36 - 7413 36- 1536Z

Twr

chard L Blinece

Print name

Signature

2005 Irrigation Season

I, Kent Klostermen, hereby certify and attest as follows:

I am the owner (or authorized agent having control) of the ground water-irrigated 1. land in Water District 130 described below (the "Irrigated Parcel").

In response to recent orders issued by the Director, Idaho Department of Water 2. Resources ("Director"), and with the intent to participate in the [circle one] North Snake/Magic Valley Ground Water District's mitigation or water replacement plan, I am voluntarily curtailing all ground water pumping to serve the Irrigated Parcel during the 2005 irrigation season. I will cooperate with the watermaster for Water District 130 to provide any necessary assurance that the Irrigated Parcel will not be irrigated with ground water in 2005.

3. The Irrigated Parcel was irrigated in 2004, or was not irrigated in 2004 due to voluntary curtailment in conformance with the interim mitigation or water replacement arrangements embodied in the March 15, 2004 Interim Agreement between the State of Idaho, ground water districts, and certain spring users.

Pursuant to this Commitment to Curtail Pumping, the Irrigated Parcel will not 4. be irrigated with ground water during the 2005 irrigation scason. If a crop can be produced on the Irrigated Parcel without the aid of irrigation, I reserve the right to cultivate and raise such a crop in 2005.

Twp	Rge	Sec.		NI	214		l	N	<u>V%</u>		Ĺ	SI	N%			SI	5%		Totals
			NE%	NW%	SW%	SEY.	NE%	NW74	SW'4	SE%	NE%	NW4	SW%	SE%	NE%	NW%	SW%	SE%	lotab
95	ZIE	13		}	10					3	4			7		10	7	1	41
95	216	24		7			7				1					1			14
<b>\$</b> s	ZAE	34									7.5	7.5	7.5	7.5					30
		n		ļ			L				Į								
						L						L	ŀ					<u> </u>	
									Т	otal ac	res not	irrigate	ed with	ground	d wate	r in 200	)5		85

5. The Irrigated Parcel is more particularly described as follows:

Total acres not irrigated with ground water in 2005

6. The ground water right(s) used to irrigate the Irrigated Parcel is/are as follows:

36-8432 36-7974

2005 Irrigation Season of La Heriday Saints. % Don Rucker I, Fin Church of Jesus Christ hereby certify and attest as follows:

I am the owner (or authorized agent having control) of the ground water-irrigated 1. land in Water District 130 described below (the "Irrigated Parcel").

In response to recent orders issued by the Director, Idaho Department of Water 2. Resources ("Director"), and with the intent to participate in the [circle one] North Snake/Magic Valley Ground Water District's mitigation or water replacement plan, I am voluntarily curtailing all ground water pumping to serve the Irrigated Parcel during the 2005 irrigation season. I will cooperate with the watermaster for Water District 130 to provide any necessary assurance that the Irrigated Parcel will not be irrigated with ground water in 2005.

3. The Irrigated Parcel was irrigated in 2004, or was not irrigated in 2004 due to voluntary curtailment in conformance with the interim mitigation or water replacement arrangements embodied in the March 15, 2004 Interim Agreement between the State of Idaho, ground water districts, and certain spring users.

4. Pursuant to this Commitment to Curtail Pumping, the Irrigated Parcel will not be irrigated with ground water during the 2005 irrigation season. If a crop can be produced on the Irrigated Parcel without the aid of irrigation. I reserve the right to cultivate and raise such a crop in 2005.

Twp	Rge	Sec.		NE	514			NV	N 14			SV	V%			S	<u>614</u>		Totals
Tafb	-gc	- orc	NE%	NW1/4	SW%	SE%	NEK	WW4	SW%	SE%	NE%	NW%	SW14	SE%	NE%	NW%	SW%	SE14	A ON OLD
7	23	36									7	7	7	7	7	7	7	7	56
8	23	36	3,5	3.5	3.5	35	3.5	3.5	3.5	3.5	3.5	3,5	8	¥.	3.5	3.5	9		180
_																			
	1	1																	,

5. The Irrigated Parcel is more particularly described as follows:

> Total acres not irrigated with ground water in 2005 114 123

> > 36-16072 36-11821

36-2076A 36-2076B 36-2085A 36-2085B

36-16017 36 - 11256

The ground water right(s) used to irrigate the Irrigated Parcel is/are as follows: 36 - 2086 6.

Von J. Rucker Print name

Signature

2005 Irrigation Season

1, A + H Farmin, hereby certify and attest as follows:

I am the owner (or authorized agent having control) of the ground water-irrigated 1. land in Water District 130 described below (the "Irrigated Parcel").

In response to recent orders issued by the Director, Idaho Department of Water 2. Resources ("Director"), and with the intent to participate in the [circle one] North Snake/Magic Valley Ground Water District's mitigation or water replacement plan, I am voluntarily curtailing all ground water pumping to serve the Irrigated Parcel during the 2005 irrigation season. I will cooperate with the watermaster for Water District 130 to provide any necessary assurance that the Irrigated Parcel will not be irrigated with ground water in 2005.

The Irrigated Parcel was irrigated in 2004, or was not irrigated in 2004 due to 3. voluntary curtailment in conformance with the interim mitigation or water replacement arrangements embodied in the March 15, 2004 Interim Agreement between the State of Idaho, ground water districts, and certain spring users.

4. Pursuant to this Commitment to Curtail Pumping, the Irrigated Parcel will not be irrigated with ground water during the 2005 irrigation season. If a crop can be produced on the Irrigated Parcel without the aid of irrigation, I reserve the right to cultivate and raise such a crop in 2005.

5.	The Irrigated P	arcel is more pa	rticularly descri	bed as follows:
----	-----------------	------------------	-------------------	-----------------

Twp	Rge	Sec.		N				N	N'4	_		SV	V%			SI	274		Totals
			NE%	NW%	SW%	SE%	NE%	NW%	SW%	SE%	NE%	NW%	SW%	SE%	NE%	NW%	S₩%	SE%	1 I Ville
8	22	24	7	7	7.		7	7	7	7	7	7	7	7				]	77
							· · ·												
				<u></u>								·							
													····-						
	·																		

Total acres not irrigated with ground water in 2005 77

The ground water right(s) used to irrigate the Irrigated Parcel is/are as follows:

36-2587 36-4264 36-16206 36-11428

6.

J Rowing A. Dawich Print name

2005 Irrigation Season

I, B + it ferming, a John by Fri. hereby certify and attest as follows:

I am the owner (or authorized agent having control) of the ground water-irrigated 1. land in Water District 130 described below (the "Irrigated Parcel").

In response to recent orders issued by the Director, Idaho Department of Water 2. Resources ("Director"), and with the intent to participate in the [circle one] North Snake/Magic Valley Ground Water District's mitigation or water replacement plan, I am voluntarily curtailing all ground water pumping to serve the Irrigated Parcel during the 2005 irrigation season. I will cooperate with the watermaster for Water District 130 to provide any necessary assurance that the Irrigated Parcel will not be irrigated with ground water in 2005.

The Irrigated Parcel was irrigated in 2004, or was not irrigated in 2004 due to 3. voluntary curtailment in conformance with the interim mitigation or water replacement arrangements embodied in the March 15, 2004 Interim Agreement between the State of Idaho, ground water districts, and certain spring users.

4. Pursuant to this Commitment to Curtail Pumping, the Irrigated Parcel will not be irrigated with ground water during the 2005 irrigation season. If a crop can be produced on the Irrigated Parcel without the aid of irrigation, I reserve the right to cultivate and raise such a crop in 2005.

5.	The Irrigated Parcel is more	particularly described as follows:

Twp	Rge	Sec.		N	E14			N	N%			SV	¥%		1	SI	5%		Totals
P	<u> </u>	544	NE%	NW4	SW4	SE%	NE%	NW'4	SW%	SE¼	NE%	NW/4	SW%	SE%	NE%	NW%	SW4	SE%	I I UURIS
7	22	13		7	7	5		7		7					7	7	7	7	61
7	22	12											7				7	I	14

6. The ground water right(s) used to irrigate the Irrigated Parcel is/are as follows:

36-02398 36- 02403 36- 7883 A

b Confidat Print name

2005 Irrigation Season

I. Bill farmin of Itch Ay hereby certify and attest as follows:

I am the owner (or authorized agent having control) of the ground water-irrigated 1. land in Water District 130 described below (the "Irrigated Parcel").

2. In response to recent orders issued by the Director, Idaho Department of Water Resources ("Director"), and with the intent to participate in the [circle one] North Snake/Magic Valley Ground Water District's mitigation or water replacement plan, I am voluntarily curtailing all ground water pumping to serve the Irrigated Parcel during the 2005 irrigation season. I will cooperate with the watermaster for Water District 130 to provide any necessary assurance that the Irrigated Parcel will not be irrigated with ground water in 2005.

3. The Irrigated Parcel was irrigated in 2004, or was not irrigated in 2004 due to voluntary curtailment in conformance with the interim mitigation or water replacement arrangements embodied in the March 15, 2004 Interim Agreement between the State of Idaho, ground water districts, and certain spring users.

4. Pursuant to this Commitment to Curtail Pumping, the Irrigated Parcel will not be irrigated with ground water daring the 2005 irrigation season. If a crop can be produced on the Irrigated Parcel without the aid of irrigation, I reserve the right to cultivate and raise such a crop in 2005.

	_																		
Twp	Rge	Sec.		N	5%				W14			<u>SV</u>	N%			SI	E%		Totats
- "F			NE%	NW4	SW%	SE%	NE%	NW%	<b>SW</b> /4	SE%	NE%	NW%	SW%	SE%	ME%	NWK	SW%	SE%	
7	24	9						7	1	7									21
Ż	24	8	7	7	7	7	7	7	7.	7	7	1	-7	7		7	7	7	105
Ż	24	5							7	7	7	7							28
7	24	19			7.5	16													23.5
			$\square$		[ ]	$\square$				,	,	í T			[]				

5. The Irrigated Parcel is more particularly described as follows:

> Total acres not irrigated with ground water in 2005 177.5

6. The ground water right(s) used to irrigate the Irrigated Parcel is/are as follows:

36-2195B 36-2196 36- 7306 36- 7493 36- 7296

by Rank A. Adurch-Print name

2005 Irrigation Season

I. Lichned F. lotert_____, hereby certify and attest as follows:

I am the owner (or authorized agent having control) of the ground water-irrigated 1. land in Water District 130 described below (the "Irrigated Parcel").

In response to recent orders issued by the Director, Idaho Department of Water 2. Resources ("Director"), and with the intent to participate in the [circle one] North Snakel Magic Valley Ground Water District's mitigation or water replacement plan, I am voluntarily curtailing all ground water pumping to serve the Irrigated Parcel during the 2005 irrigation season. I will cooperate with the watermaster for Water District 130 to provide any necessary assurance that the Irrigated Parcel will not be irrigated with ground water in 2005.

3. The Irrigated Parcel was irrigated in 2004, or was not irrigated in 2004 due to voluntary curtailment in conformance with the interim mitigation or water replacement arrangements embodied in the March 15, 2004 Interim Agreement between the State of Idaho, ground water districts, and certain spring users.

4. Pursuant to this Commitment to Curtail Pumping, the Irrigated Parcel will not be irrigated with ground water during the 2005 irrigation season. If a crop can be produced on the Irrigated Parcel without the aid of irrigation, I reserve the right to cultivate and raise such a crop in 2005.

5. The Irrigated Parcel is more particularly described as follows:

Rae	Sec		N	E%			N	NZ.			SV	V%			SI	E¼		Totals
<u>g</u>	200	NE%	NW%	SW%	SE%	NE%	NW%	SW i	56%	NE%	NWK	SW4	SE%	NE%	NW14	SW%	SE14	
26E	17					2	2	2-	2					2	2	2	2	16
26E	16	2	2					12	20.6	12	2		-	2	2			34.6
15E	2																9	9
15 E	12													23.45	10.	10,2		43.85
																		[
	Rge 26 <i>E</i> 26 <i>E</i> 25 <i>E</i> 25 <i>E</i>	26E 17 26E 14	26E 17 26E 19 26E 16 2	kge see, NE% NW% 26E 17 26E 16 2 2	26E 17 26E 17 26E 14 2 2	kge See. <u>NE% NW% SW% SE%</u> 26E 17 26E 14 2 2	kge see. <u>Ne% NW% SW% SE% NE%</u> 26E 17 2 20E 16 2 2	Kge         Ster.         NE%         NW%         SW%         SE%         NE%         NW%           26E         17         2         2         2         2         2         2         2         2         2         2         2         2         2         2         2         2         2         2         2         2         2         2         2         2         2         2         2         2         2         2         2         2         2         2         2         2         2         2         2         2         2         2         2         2         2         2         2         2         2         2         2         2         2         2         2         2         2         2         2         2         2         2         2         2         2         2         2         2         2         2         2         2         2         2         2         2         2         2         2         2         2         2         2         2         2         2         2         2         2         2         2         2         2         2         2	Kge         See.         Ne%         NW%         SE%         NE%         NW%         SW :           26E         17         2,2         2         2         2           26E         1/9         2         2         2         2           26E         1/9         2         2         2         2	Kge         See.         NEM         NWM         SWM         SEM         SEM </td <td>Kge         See.         Ne%         NW%         SE%         NE%         NW%         SE%         NE%           $26E$         17         2,22         2         2         2         2         2         2         2         2         2         2         2         2         2         2         2         2         2         2         2         2         2         2         2         2         2         2         2         2         2         2         2         2         2         2         2         2         2         2         2         2         2         2         2         2         2         2         2         2         2         2         2         2         2         2         2         2         2         2         2         2         2         2         2         2         2         2         2         2         2         2         2         2         2         2         2         2         2         2         2         2         2         2         2         2         2         2         2         2         2         2         2         2</td> <td>Kge         See.         NEM         NWM         SWM         SEM         SEM<!--</td--><td>NEW       NEW       SEW       NEW       SEW       NEW       SEW       SEW</td><td>Kge         See.         NBM         NWM         SWM         SEM         NEM         NWM         SWM         SEM         NEM         NWM         SWM         SEM         SEM         SEM         NEM         NEM         NEM         NWM         SWM         SEM         SEM<td>NEW       NEW       SEM       NEM       NEM       SEM       SEM</td><td>NEM       NWM       SWM       SEM       NEM       NWM       SWM       SEM       NEM       NWM       SWM       SEM       NWM         26E       17       2,2       2       2       2       2       2       2       2       2       2       2       2       2       2       2       2       2       2       2       2       2       2       2       2       2       2       2       2       2       2       2       2       2       2       2       2       2       2       2       2       2       2       2       2       2       2       2       2       2       2       2       2       2       2       2       2       2       2       2       2       2       2       2       2       2       2       2       2       2       2       2       2       2       2       2       2       2       2       2       2       2       2       2       2       2       2       2       2       2       2       2       2       2       2       2       2       2       2       2       2       2</td><td>NEW       NEW       SEM       NEM       NEM</td><td>NEW       NEW       SEM       NEM       NEM       NEM       SEM       NEM       SEM       SEM</td></td></td>	Kge         See.         Ne%         NW%         SE%         NE%         NW%         SE%         NE% $26E$ 17         2,22         2         2         2         2         2         2         2         2         2         2         2         2         2         2         2         2         2         2         2         2         2         2         2         2         2         2         2         2         2         2         2         2         2         2         2         2         2         2         2         2         2         2         2         2         2         2         2         2         2         2         2         2         2         2         2         2         2         2         2         2         2         2         2         2         2         2         2         2         2         2         2         2         2         2         2         2         2         2         2         2         2         2         2         2         2         2         2         2         2         2         2         2	Kge         See.         NEM         NWM         SWM         SEM         SEM </td <td>NEW       NEW       SEW       NEW       SEW       NEW       SEW       SEW</td> <td>Kge         See.         NBM         NWM         SWM         SEM         NEM         NWM         SWM         SEM         NEM         NWM         SWM         SEM         SEM         SEM         NEM         NEM         NEM         NWM         SWM         SEM         SEM<td>NEW       NEW       SEM       NEM       NEM       SEM       SEM</td><td>NEM       NWM       SWM       SEM       NEM       NWM       SWM       SEM       NEM       NWM       SWM       SEM       NWM         26E       17       2,2       2       2       2       2       2       2       2       2       2       2       2       2       2       2       2       2       2       2       2       2       2       2       2       2       2       2       2       2       2       2       2       2       2       2       2       2       2       2       2       2       2       2       2       2       2       2       2       2       2       2       2       2       2       2       2       2       2       2       2       2       2       2       2       2       2       2       2       2       2       2       2       2       2       2       2       2       2       2       2       2       2       2       2       2       2       2       2       2       2       2       2       2       2       2       2       2       2       2       2       2</td><td>NEW       NEW       SEM       NEM       NEM</td><td>NEW       NEW       SEM       NEM       NEM       NEM       SEM       NEM       SEM       SEM</td></td>	NEW       NEW       SEW       NEW       SEW       NEW       SEW       SEW	Kge         See.         NBM         NWM         SWM         SEM         NEM         NWM         SWM         SEM         NEM         NWM         SWM         SEM         SEM         SEM         NEM         NEM         NEM         NWM         SWM         SEM         SEM <td>NEW       NEW       SEM       NEM       NEM       SEM       SEM</td> <td>NEM       NWM       SWM       SEM       NEM       NWM       SWM       SEM       NEM       NWM       SWM       SEM       NWM         26E       17       2,2       2       2       2       2       2       2       2       2       2       2       2       2       2       2       2       2       2       2       2       2       2       2       2       2       2       2       2       2       2       2       2       2       2       2       2       2       2       2       2       2       2       2       2       2       2       2       2       2       2       2       2       2       2       2       2       2       2       2       2       2       2       2       2       2       2       2       2       2       2       2       2       2       2       2       2       2       2       2       2       2       2       2       2       2       2       2       2       2       2       2       2       2       2       2       2       2       2       2       2       2</td> <td>NEW       NEW       SEM       NEM       NEM</td> <td>NEW       NEW       SEM       NEM       NEM       NEM       SEM       NEM       SEM       SEM</td>	NEW       NEW       SEM       NEM       NEM       SEM       SEM	NEM       NWM       SWM       SEM       NEM       NWM       SWM       SEM       NEM       NWM       SWM       SEM       NWM         26E       17       2,2       2       2       2       2       2       2       2       2       2       2       2       2       2       2       2       2       2       2       2       2       2       2       2       2       2       2       2       2       2       2       2       2       2       2       2       2       2       2       2       2       2       2       2       2       2       2       2       2       2       2       2       2       2       2       2       2       2       2       2       2       2       2       2       2       2       2       2       2       2       2       2       2       2       2       2       2       2       2       2       2       2       2       2       2       2       2       2       2       2       2       2       2       2       2       2       2       2       2       2       2	NEW       NEW       SEM       NEM       NEM	NEW       NEW       SEM       NEM       NEM       NEM       SEM       NEM       SEM       SEM

6. The ground water right(s) used to irrigate the Irrigated Parcel is/are as follows:

36-2260 36 - 7600 (36 - 12.736)36 - 2089 36 - 10851 36 - 25384 36-23424 36- 7234 36- 2105A

Richard & Forest

2005 Irrigation Season

I, <u>Bruce Bagnall</u>, hereby certify and attest as follows:

1. I am the owner (or authorized agent having control) of the ground water-irrigated land in Water District 130 described below (the "Irrigated Parcel").

2. In response to recent orders issued by the Director, Idaho Department of Water Resources ("Director"), and with the intent to participate in the [circle one] North Snake/Magic Valley Ground Water District 3 mitigation or water replacement plan, I am voluntarily , curtailing all ground water pumping to serve the Irrigated Parcel during the 2005 irrigation season. I will cooperate with the watermaster for Water District 130 to provide any necessary assurance that the Irrigated Parcel will not be irrigated with ground water in 2005.

The Irrigated Parcel was irrigated in 2004, or was not irrigated in 2004 due to 3. voluntary curtailment in conformance with the interim mitigation or water replacement arrangements embodied in the March 15, 2004 Interim Agreement between the State of Idaho, ground water districts, and certain spring users.

4. Pursuant to this Commitment to Curtail Pumping, the Irrigated Parcel will not be irrigated with ground water during the 2005 irrigation season. If a crop can be produced on the Irrigated Parcel without the aid of irrigation, I reserve the right to cultivate and raise such a crop in 2005.

Тмр	Rge	Sec.		NI	E¼			N	<u>84</u>			S	N1/4			Ş	E%		Totals	1
			NE1/4	NW4	SW14	SE%	NE%	NW%	SW14	SE%	NE%	NW%	SW%	SE%	NE%	NW%	SW%	SE%		J
75	24E	20											535	40						9.
75	24E	29								23		B.5							2.31	i
75	ZYE	28						4.3											4.3	
75	24E	30						7.1	2.7	25	41			4.6					21.0	
85	248	16						Į.			17	7	7	7		1		$\square$	28.0	_
									T	otal aci	es not	irrigate	ed with	groun	d wate	r in 200	05		14	49

5. The Irrigated Parcel is more particularly described as follows:

6. The ground water right(s) used to irrigate the Irrigated Parcel is/are as follows:

36-2073, 36-11643, 36-2065A, 36-64110

<u>Bruce</u> Bagnall Print name <u>A. Buuce</u> Bagnall Signature

#### 2005 Irrigation Season

I. Dean ( ilson hereby certify and attest as follows:

I am the owner (or authorized agent having control) of the ground water-irrigated 1. land in Water District 130 described below (the "Irrigated Parcel").

In response to recent orders issued by the Director, Idaho Department of Water 2. Resources ("Director"), and with the intent to participate in the [circle one] North Snake/Magic) (Valley Ground Water District') mitigation or water replacement plan, I am voluntarily curtailing all ground water pumping to serve the Irrigated Parcel during the 2005 irrigation season. I will cooperate with the watermaster for Water District 130 to provide any necessary assurance that the Errigated Parcel will not be irrigated with ground water in 2005.

The Irrigated Parcel was irrigated in 2004, or was not irrigated in 2004 due to 3. voluntary curtailment in conformance with the interim mitigation or water replacement arrangements embodied in the March 15, 2004 Interim Agreement between the State of Idaho, ground water districts, and certain spring users.

Pursuant to this Commitment to Curtail Pumping, the Irrigated Parcel will not 4 be irrigated with ground water during the 2005 irrigation season. If a crop can be produced on the Irrigated Parcel without the aid of irrigation, I reserve the right to cultivate and raise such a crop in 2005.

5. The Irrigated Parcel is more particularly described as follows:

Term	Ree	Sec.		N	14			<b>M</b>	N'%		<u> </u>	<u>sv</u>		201.011.100		<b>\$</b>	17		Tett
			NEW	797	894	JEV.	NEK	NW 16	RM	<b>1</b> .14	NIM	NUN	SW4	85%	NEX	<b>III1</b> /36	STAT 14	SEN	
ZZE	85	22	6.7	67	1	ł	ł	1	15	15	ł	17.5	175	-	ļ	-	-	-	78.6
UE	85	15	•	1	-		1	ł	-		1	10	10	-	9.6	J.7	10,2	9.5	58.0
	-																	<u>i</u>	
					Ĺ													I	

Total acres not irrigated with ground water in 2005 ______ 13 6.6

The ground water right(s) used to irrigate the Irrigated Parcel is/are as follows: б. 36-7311, 36-2716, 36-2629 36-7371, 36-7652

DEAN G5550N Print name

lionature

р.1

2005 Irrigation Season

an Gibson for Minidoka , hereby certify and attest as follows: Lumber Co.

I am the owner (or authorized agent having control) of the ground water-irrigated L land in Water District 130 described below (the "Irrigated Parcel").

In response to recent orders issued by the Director, Idaho Department of Water. 2. Resources ("Director"), and with the intent to participate in the [circle one] North Snak (Magic Valley Ground Water District Imitigation or water replacement plan, I am voluntarily curtailing all ground water pumping to serve the Irrigated Parcel during the 2005 irrigation season. I will cooperate with the watermaster for Water District 130 to provide any necessary assurance that the Irrigated Parcel will not be irrigated with ground water in 2005.

The Irrigated Parcel was irrigated in 2004, or was not irrigated in 2004 due to 3 voluntary curtailment in conformance with the interim mitigation or water replacement. arrangements embodied in the March 15, 2004 Interim Agreement between the State of Idaho, ground water districts, and certain spring users.

4. Pursuant to this Commitment to Curtail Pumping, the Irrigated Parcel will not be irrigated with ground water during the 2005 irrigation season. If a crop can be produced on the Irrigated Parcel without the aid of irrigation, I reserve the right to cultivate and raise such a crop in 2005.

Twp	Rec	5ec.		THE	:/ <b>:/</b> :	\$		M	₩%			SV	1%			SI	175		Tetale
		ţ	NEK	N916	558°4	124	NEX	NWK	377Y H	SL'A	MIL %	NEL	.6W%	SEY.	NEV.	NWE	NW2	32%	
UE	85	32	-	1.8		3.6	<u> </u>		-	-	-	7.3	6,1	5.5	5.6	6.9		[	39.8
22E	85	33	*	3,6	1	-	1%	1.5	[1.5	-		-		-			1	•	9,0
UE	85	23		-	-	-	-	-	-	-	-	9.5	8.4	-	-	73.	-	356	\$6.9
		<u> </u>				<b></b>	ļ		<u> </u>	<u> </u>	<b>[</b>	<b></b>							
						<u> </u>		<u> </u>					l						

The Irrigated Parcel is more particularly described as follows: 5.

Total acres not irrigated with ground vator in 2005

6. The ground water right(s) used to irrighte the Irrighted Parcel is/are as follows: 36-2345, 36-2544, 36-7398, 36-12643, 36-2516, 36-7415A 36-20746, 36-8493 Gisson Print name

0000 17017017

Signature

T'd

JERRY TOMINAGA

#### COMMITMENT TO COULTAIL PUMPING WATER L ST ELCT 130

2005 Urigation Season

Prry Toming 99 hereby certify and attest as follows:

1. 1 am the owner (or authorized a), an baying control) of the ground water-irrigated land in Water District 130 described below (the "Breakted Parcel"),

In response to recent orders issue if y the Director, Idaho Department of Water 2. Resources ("Director"), and with the intent to part [ pate in the [circle one] North Sneke [ (agic) Valley Ground Water District's mitigation or water replacement plan, I am voluntarily curtailing all ground water pumping to serve the Unigated Parcel during the 2005 irrigation scasen. I will cooperate with the water claster for Water District 130 to provide any necessary assurance that the Irrigated Parcel with a marining ted with ground water in 2005.

3. voluntary curtailment in conformance with the fuse for mitigation or water replacement arrangements embodied in the March 15, 2004 and a Spreement between the State of Idaho, ground water districts, and certain spring users.

4. be irrigated with ground water during the final season. If a crop can be produced on the Irrigated Parcel without the aid of irright a crop in 2005.

Ттр	Rge	Sec.	Τ	N	14			NW:
			NEW	NWY.	SWY.	68%	NEK	NWY
85	215	30			Ι			
				I T				
	1		†	1			1	
	<b>.</b>		<u> </u>	<b></b>	<b></b> ,	╉┈╍╼╸	ŧ	┫╼╼╍╸╌╴┤╴╺
			<b></b>	<u>                                     </u>	ļ			┠ <u>─</u> ──┤ ·
				1	1	L	<b>I</b>	

5. The Irrigated Parcel is more than the described as follows:

6. The ground water right(s) us

36-2672 36-7008

The Irrigated Parcel was irrigated in 2004, or was not irrigated in 2004 due to

Pursuant to this Commitment to a Comming, the Irrigated Parcel will get merve the right to oultivate and raise such

S	N%			S)	14		Torsia
 WWW.	BWY		<b>MON</b>	NWW Y	<b>SW</b> 14	6 <b>01%</b>	
 							20.4
					·		
		1					1
		<b></b>		1			1
 <u> </u>		t			<b> </b> "		<u> </u>
 	المسلم	•	مور بر الم مراجع الم	r in 200		<u> </u>	0.4

the Irrigated Parcel is/are as follows:

2005 Irrigation Season

Gerold F. Frwin, hereby certify and attest as follows: I.

I am the owner (or authorized agent having control) of the ground water-irrigated 1. land in Water District 130 described below (the "Irrigated Parcel").

2. In response to recent orders issued by the Director, Idaho Department of Water_ Resources ("Director"), and with the intent to participate in the [circle one] North Snake/Magic_ Valley Ground Water District's mitigation or water replacement plan, I am voluntarily curtailing all ground water pumping to serve the Irrigated Parcel during the 2005 irrigation season. I will cooperate with the watermaster for Water District 130 to provide any necessary assurance that the Irrigated Parcel will not be irrigated with ground water in 2005.

The Irrigated Parcel was irrigated in 2004, or was not irrigated in 2004 due to 3. voluntary curtailment in conformance with the interim mitigation or water replacement arrangements embodied in the March 15, 2004 Interim Agreement between the State of Idaho, ground water districts, and certain spring users.

4. Pursuant to this Commitment to Curtail Pumping, the Irrigated Parcel will not be irrigated with ground water during the 2005 irrigation season. If a crop can be produced on the Irrigated Parcel without the aid of irrigation, I reserve the right to cultivate and raise such a crop in 2005.

5. The Irrigated Parcel is more particularly described as follows:

Twp	Rge	Sec.		N	E¼			N	N'/4			SV	V¼			SI	E¼		Totals
1.05	I MEY	DEC	NE%	NW%	SW%	SE%	NE4	NW%	SW%	SE%	NE%	NW%	SW%	SE%	NE¼	NW%	SW%	SE%	
085	27E	7			20	//					35			35	15	37	23		
				[															
									<u> </u>	<u>†                                    </u>									

All 176 acres in water Bank in 2004 6. The ground water right(s) used to irrigate the Irrigated Parcel is/are as follows:

36-2069, 36-15217

<u>Cerold F. Irwin</u> Print name <u>Verold F. Irwin</u> Signature

2005 Irrigation Season

I, KAlvin Miller____, hereby certify and attest as follows:

1. I am the owner (or authorized agent having control) of the ground water-irrigated land in Water District 130 described below (the "Irrigated Parcel").

2. In response to recent orders issued by the Director, Idaho Department of Water Resources ("Director"), and with the intent to participate in the [circle one] North Snake/Magic Valley Ground-Water District's mitigation or water replacement plan, I am voluntarily curtailing all ground water pumping to serve the Irrigated Parcel during the 2005 irrigation season. I will cooperate with the watermaster for Water District 130 to provide any necessary assurance that the Irrigated Parcel will not be irrigated with ground water in 2005.

3. The Irrigated Parcel was irrigated in 2004, or was <u>not</u> irrigated in 2004 due to voluntary curtailment in conformance with the interim mitigation or water replacement arrangements embodied in the March 15, 2004 Interim Agreement between the State of Idaho, ground water districts, and certain spring users.

4. Pursuant to this Commitment to Curtail Pumping, the Irrigated Parcel will not be irrigated with ground water during the 2005 irrigation season. If a crop can be produced on the Irrigated Parcel without the aid of irrigation, I reserve the right to cultivate and raise such a crop in 2005.

NE¼ NW% SW¼ SE% Sec. Totals Twp Rge SW4 SE4 NE% NW% SW% SE% NE% NW% NE% NW% SW% SE% NE% NW% SW% SEV 2 23 73 13 2 21 74 13 28 1.8 2.8 2.8 2.8 2.8 2.8 2.8 11 Total acres not irrigated in 2004 473 a cres not irrigated in <math>2004 6. The ground water right(s) used to irrigate the Irrigated Parcel is/are as follows:  $22.4 a crus \qquad 36-2576$   $100 t irrigated \qquad 36-2522 \qquad Kalvin Miller$   $36-2522 \qquad Kalvin Miller$   $36-2251 \qquad Print name$ <u>Kalvin Miller</u> Print name

5. The Irrigated Parcel is more particularly described as follows:

Signature

2005 Invigation Season

, hereby certify and attest as follows:

1. I am the owner (or authorized agent having control) of the ground water-irrigated land in Water District 130 described below (the "Irrigated Paroel").

2. In response to recent orders issued by the Director, Idaho Department of Water Resources ("Director"), and with the intent to participate in the [circle one] North Snake/Magic Valley Ground Water District's mitigation or water replacement plan, I am voluntarily extrailing all ground water pamping to serve the Irrigated Parcel during the 2005 irrigation senson. I will cooperate with the watermaster for Water District 130 to provide any necessary assurance that the Irrigated Parcel will not be irrigated with ground water in 2005.

3. The Irrigated Parcel was irrigated in 2004, or was <u>not</u> irrigated in 2004 due to voluntary curtailment in conformance with the interim mitigation or water replacement arrangements embodied in the March 15, 2004 Interim Agreement between the State of Idaho, ground water districts, and cartain spring users.

4. Pursuant to this Commitment to Curtail Pumping, the Irrigated Parcel will not be irrigated with ground water during the 2005 irrigation season. If a crop can be produced on the Irrigated Parcel without the aid of irrigation, I reserve the right to cultivate and mise such a crop in 2005.

Тур	Rge	Sec		N	C%			. In	N'4			67	V:4			31	174		Totals
	1.24	<u></u>	-	NWA	<b>5T</b> H	LCH.	REM	Name:	3111	57.W	NES	THE			MEN		STAX	Sala	
75	24F	17									4.7	4.7	4.7	4.7	4.2	4.7	4.7	4.7	37.6
75	8.4E	21													2.5	2.5	2.5	2.5	10.D
75	246	12										10	13.6		2.4	5.2	1.2	1.2	33.6
75	24	18	6.5	525				5.25	6.8			6.05			6.05				2.2
45	23E	34					2.5	25	2.5	25	2.5	2.5	2.5	2.5					20

5. The Irrigated Parcel is more particularly described as follows:

Total acres not irrigated with ground water in 2005

The ground water right(s) used to irrigate the Irrigated Percel is/arc as follows: TOLAL 354.9

36-2197A	36-7287
36-2067	36-10848
36-4263	36-7047
36-16127	36-7430
36-16129	36-7088
36-2194	
36-16128	
36-16130	
36-15173	

б.

2005 Irrigation Season

1. Richard Do lles Jane 2 , hereby certify and attest as follows:

1. I am the owner (or authorized agent having control) of the ground water-irrigated land in Water District 130 described below (the "Irrigated Parcel").

2. In response to recent orders issued by the Director, Idaho Department of Water Resources ("Director"), and with the intent to participate in the [circle one] North Snake/Magic Valley Ground Water District's mitigation or water replacement plan, I am voluntarily curtailing all ground water pumping to serve the Irrigated Parcel during the 2005 irrigation season. I will cooperate with the watermaster for Water District 130 to provide any necessary assurance that the Irrigated Parcel will not be irrigated with ground water in 2005.

3. The Irrigated Parcel was irrigated in 2004, or was <u>not</u> irrigated in 2004 due to voluntary curtailment in conformance with the interim mitigation or water replacement arrangements embodied in the March 15, 2004 Interim Agreement between the State of Idaho, ground water districts, and certain spring users.

4. Pursuant to this Commitment to Curtail Pumping, the Irrigated Parcel will not be irrigated with ground water during the 2005 irrigation season. If a crop can be produced on the Irrigated Parcel without the aid of irrigation, I reserve the right to cultivate and raise such a crop in 2005.

Twp	Rge	Sec.		NI	34	······		NV	N14			SV	V%			SI	214		Totals
			NE%	NW%	SW%	SE%	NE%	NW%	SW14	SE%	NE%	NW%	SW14	SE%	NEX	NW%	SW½	SE%	
15	25E	30					5.4	5.9	4.4	6.6									22.3
75	25F	29	5.5	5.7	4.5		6.0	6.5	4.8	6.4			L			6.1	5.4	5.6	565
75	25E	28					5.5	5.0					5.1	5.5					21.1
85	26E	18	72	47	3.6	8-6	8.3	7.6	5	6			15	16.8		3			85.8
85	26E	17		{				4.9	8.2		5.4			53					23.8
85	26E	19					4	4	Т	otal aci	res not	irrigat	ed with	groun	d wate	r in 200	05		80
															toti	4/ 09:	2	d	217.5

5. The Irrigated Parcel is more particularly described as follows:

6. The ground water right(s) used to irrigate the Irrigated Parcel is/are as follows:

Print name

Signature

2005 Irrigation Season

Mickelsen_, hereby certify and attest as follows:

1. I am the owner (or authorized agent having control) of the ground water-irrigated land in Water District 130 described below (the "Irrigated Parcel").

2. In response to recent orders issued by the Director, Idaho Department of Water Resources ("Director"), and with the intent to participate in the [circle one] North Snake/Magic (Valley Ground Water District's mitigation or water replacement plan, I am voluntarily curtailing all ground water pumping to serve the Irrigated Parcel during the 2005 irrigation season. I will cooperate with the watermaster for Water District 130 to provide any necessary assurance that the Irrigated Parcel will not be irrigated with ground water in 2005.

The Irrigated Parcel was irrigated in 2004, or was not irrigated in 2004 due to 3. voluntary curtailment in conformance with the interim mitigation or water replacement arrangements embodied in the March 15, 2004 Interim Agreement between the State of Idaho, ground water districts, and certain spring users.

Pursuant to this Commitment to Curtail Pumping, the Irrigated Parcel will not 4. be irrigated with ground water during the 2005 irrigation season. If a crop can be produced on the Irrigated Parcel without the aid of irrigation, I reserve the right to cultivate and raise such a crop in 2005.

5. The Irrigated Parcel is more particularly described as follows:

Twp	Rge	Sec.		N	614			NV	V%			51	N%			ŞI	E%		Totals
1.1.1			NE%	NW%	SW%	SE%	NE%	NW%	SWY4	SE%	NE%	NW4	SW4	SE%	NE%	NW4	SW%	SE%	
85	25E							2.92	2.91										5.83
75	25E	15					2.03	3.07	2.68	2.69	3.9	3.9	20.2	20.2		1			58.67
																			1
			[																1
				1															
ł	ئىي		<b></b>			A	<u> </u>		T	ntal aci	res not	irrigat	ed with	groun	d wate	r in 201	15	• <u>·</u>	64.5

The ground water right(s) used to irrigate the Irrigated Parcel is/are as follows: 6.

36-02521 36-2258A

Pof these acres were m 10 te bank in 2004 15 25E 15 NW/4

Print name Fand Mickelsen

2005 Irrigation Season

**I**, _ _____, hereby certify and attest as follows:

I am the owner (or authorized agent having control) of the ground water-irrigated 1. land in Water District 130 described below (the "Irrigated Parcel").

In response to recent orders issued by the Director, Idaho Department of Water-2. Resources ("Director"), and with the intent to participate in the [circle one] North Snake/Magic Velley Ground Water District's mitigation or water replacement plan. I am voluatarily curtailing all ground water pumping to serve the Irrigated Parcel during the 2005 irrigation sensor. I will cooperate with the watermaster for Water District 130 to provide any necessary assurance that the Irrigated Parcel will not be irrigated with ground water in 2005.

3. The Irrigated Parcel was irrigated in 2004, or was not irrigated in 2004 due to volustary curtailment in conformance with the interim mitigation or water replacement arrangements embodied in the March 15, 2004 Interim Agreement between the State of Idaho, ground water districts, and certain spring users.

4. Pursuant to this Commitment to Curtail Pumping, the Irrigated Parcel will not be irrigated with ground water during the 2005 irrigation season. If a crop can be produced on the Irrigated Parcel without the aid of irrigation, I reserve the right to cultivate and raise such a crop in 2005.

Twp	Ret	Bev.		N	E%			hT.	W14		]	9	N 14			Ģ	<b>E</b> %		Totals
- ••• <b>#</b>		<b>DU</b> CI	NEK	NWK.	89/4	<b>1 1 X</b>	NEV	NWV.	8.44	SEK	NEM	NWX.		SE H	NEX	HWK.	6WK		
<u> </u>	2LE	7		7	7	I	7			1 1							٦	Ι	42
15	21E	14		17	Ĩ		1	7	-	17									42
15	ЪE	ß	1	Π	T	63	ή	7		1	3	4		[. 	2	3	Ι	I	71.3
ष <u> ८</u>	AE.	14							20						141				341.1
									I				[	I					
									T	otal ac	res not	irrigat	ed with		ad wate	r in 26	94	1 29	4

5. The Irrigated Parcel is more particularly described as follows:

tal acres not irrigated

б. The ground water right(s) used to brighte the Irrighted Parcel is/are as follows:

Print name by Jeff Hunt Print name by Juff Hunt

2005 Irrigation Season

1. OPLO MaugHAN, hereby certify and attest as follows:

I am the owner (or authorized agent having control) of the ground water-irrigated 1. land in Water District 130 described below (the "Irrigated Parcel").

2. In response to recent orders issued by the Director, Idaho Department of Water Resources ("Director"), and with the intent to participate in the [circle one] North Snake/Magic Valley Ground Water District's mitigation or water replacement plan. I am voluntarily curtailing all ground water pumping to serve the Irrigated Parcel during the 2005 irrigation season. I will cooperate with the watermaster for Water District 130 to provide any necessary assurance that the Irrigated Parcel will not be irrigated with ground water in 2005.

The Irrigated Parcel was irrigated in 2004, or was not irrigated in 2004 due to 3. voluntary curtailment in conformance with the interim mitigation or water replacement arrangements embodied in the March 15, 2004 Interim Agreement between the State of Idaho, ground water districts, and certain spring users.

4. Pursuant to this Commitment to Curtail Pumping, the Irrigated Parcel will not be irrigated with ground water during the 2005 irrigation season. If a crop can be produced on the Irrigated Parcel without the aid of irrigation, I reserve the right to cultivate and raise such a crop in 2005.

Twp	Rgc	Sec.		N	514	······	[	N	N14			SV	¥%			SI	14		Totals
			NE%	NW%	SW/4	SE%	NE%	NW%	SW%	9E%	NE%	NW%	SW%	SE%	ME%	NW%	\$₩%	SE%	EUGAI
7	22	12													13.8			32	17
7	23	17		14.1		2.2	14.1				6				7.5		7.5		51.4
7	23	18	34									·							34
7	23	20			7.5	7.5													15
7	23	27			1940 4.5	Serle							30	30					60

5. The Irrigated Parcel is more particularly described as follows:

Total acres not irrigated with ground water in 2005

117.4

The ground water right(s) used to irrigate the Irrigated Parcel is/are as follows:

36-2266

6.

- 36-2362
- 36 237**E**
- 36 15/91
- 36 7669
- 36 7883 B
- 36 7964 B
- 36 7964 A

36-2175

Orlo Maughan Print name Orlo Maughan

2005 Irrigation Season & Art Dun Ford 1, Srott evenson, hereby certify and attest as follows:

1. I am the owner (or authorized agent having control) of the ground water-irrigated land in Water District 130 described below (the "Irrigated Parcel").

2. In response to recent orders issued by the Director, Idaho Department of Water Resources ("Director"), and with the intent to participate in the [circle one] North Snake/Magic Valley Ground Water District's mitigation or water replacement plan, I am voluntarily curtailing all ground water pumping to serve the Irrigated Parcel during the 2005 irrigation season. I will cooperate with the watermaster for Water District 130 to provide any necessary assurance that the Irrigated Parcel will not be irrigated with ground water in 2005.

3. The Irrigated Parcel was irrigated in 2004, or was <u>not</u> irrigated in 2004 due to voluntary curtailment in conformance with the interim mitigation or water replacement arrangements embodied in the March 15, 2004 Interim Agreement between the State of Idaho, ground water districts, and certain spring users.

4. Pursuant to this Commitment to Curtail Pumping, the Irrigated Parcel will not be irrigated with ground water during the 2005 irrigation season. If a crop can be produced on the Irrigated Parcel without the aid of irrigation, I reserve the right to cultivate and raise such a crop in 2005.

Ттр	Rge	Sec.	NE%				NW14				<u>SW%</u>				SE%				Totals
			NE%	NW4	SW%	SE%	NE%	NW%	SW%	SE%	NE%	NW4	\$₩%	SE%	NEV4	NW%	SW1/2	SE%	
95	22 E	18		[			4.7		5.1	3.7						[			13.5
95	ZZE	19			5.1		1			1									5.1
85	ZE	11					6.1	4.2	9.3		10.7		8.0	6.9					45.2
				L	ļ								ļ				ļ <u>.</u> ,	ļ	ļ
	1							L					L		v				

5. The Irrigated Parcel is more particularly described as follows:

Total acres not irrigated with ground water in 2005 63.80

6. The ground water right(s) used to irrigate the Irrigated Parcel is/are as follows:

36-7651-Scott Stevenson Scott Stevenson 36-2562 Art Ounford Signature