37.03.08 - WATER APPROPRIATION RULES

000. LEGAL AUTHORITY (RULE 0).

The Director of the <u>Idaho</u> Department of Water Resources adopts these rules under the <u>legal</u> authority provided by of Section 42-1805(8), Idaho Code. (3-18-22)(________)

001. TITLE AND SCOPE (RULE 1).

01.	Title. These rules are titled IDAPA 37.03.08, "Water Appropriation Rules."	(3-18-22)
02.	Scope.	(3-18-22)

a. Background and Purpose. The 1985 Idaho Legislature authorized reallocation of certain hydropower water rights to new upstream beneficial uses. The reallocation is to be accomplished using statutes designed to provide for the appropriation of unappropriated public water supplemented by a public interest review of those reallocations which significantly reduce existing hydropower generation. These rules provide set the procedures for obtaining the right a permit to divert and use unappropriated public water as well as s or a permit for a Reallocation of Trust Water within the Swan Falls Trust wWater previously appropriated for hydropower use which has been placed in trust with the State of Idaho and is subject to reallocation <u>Area</u>. Guidelines are provided for <u>These rules govern</u> the filing and processing of applications, for permit to appropriate waterand eriteria are established for determining the actions to be taken by the Director pending on or after the adoption of these rules. (3-18-22)(___)

b. Scope and Applicability. These rules are applicable to appropriations from all sources of unappropriated public water in the state of Idaho under the authority of Chapter 2, Title 42, Idaho Code. Sources of public water include rivers, streams, springs, lakes and groundwater. The rules are also applicable to the reallocation of hydropower water rights held in trust by the state of Idaho. The rules are applicable to all applications to appropriate water filed with the Department of Water Resources prior to the effective date of these rules upon which an action to approve or deny the application is pending and to all applications filed subsequent to adoption of the rules are and regulations. In addition, the rules are applicable to existing permits to appropriate water required to be reviewed under the provisions of Section 42-203D, Idaho Code. (3-18-22)

002. -- 009. (RESERVED)

010. DEFINITIONS (RULE 10).

Unless the context otherwise requires, the following definitions govern these rules: <u>The terms "consumptive use,"</u> "digital boundary," "local public interest," "municipality," "municipal provider," "municipal purposes," "planning horizon," "reasonably anticipated future needs," and "service area" have the meaning given for those terms in Section 42-202B, Idaho Code. The terms "ground water" and "low temperature geothermal resource" have the meaning given for those terms in Section 42-203D, Idaho Code. The term "critical ground water area" has the meaning given for that term in Section 42-233a, Idaho Code.

01. Acre-Foot (AFaf). A volume of water sufficient to cover one (1) acre of land one (1) foot deep and is equal to forty-three thousand five hundred sixty (43,560) cubic feet. (3-18-22)(_____)

O2. Advertisement. The action taken by the Director to provide notice, usually by publication of a legal
notice in one (1) or more newspapers, of a proposed appropriation or other notice required in administration of his
duties and responsibilities.
 (3-18-22)

032. Applicant. The person, corporation, association, firm, governmental <u>entity or agency</u>, or other entity, or the holder of a permit being reprocessed pursuant to Section 42-203D, Idaho Code, who initiates an appropriation of water or related water matter for the Director's consideration applies to divert and beneficially use <u>public waters</u>. (3-18-22)(____)

Section 000

Page 1

054. Board. The Idaho Water Resource Board.

(3-18-22)

06. Beneficial Use. One (1) or more of the recognized beneficial uses of water including but not limited to, domestic, municipal, irrigation, hydropower generation, industrial, commercial, recreation, stockwatering and fish propagation uses for which permits to appropriate water can be issued as well as other uses which provide a benefit to the user of the water as determined by the Director. Industrial use as used for purposes of these rules includes, but is not limited to, manufacturing, mining and processing uses of water. (3-18-22)

075. Cubic Foot Per Second (CFScfs). A rate of flow approximately equal to four hundred forty-eight and eight-tenths (448.8) gallons per minute and also equals to fifty (50) Idaho miner's inches. (3-18-22)(____)

OB._____DCMI. An acronym for domestic, commercial, municipal and industrial. In these rules it designates certain classes of these uses presumed to satisfy public interest requirements. Domestic use, for purposes of this definition, is water for one or more households and water used for all other purposes including irrigation of a residential lot in connection with each of the households where the diversion to each household does not exceed thirteen thousand (13,000) gallons per day. Also for purposes of this definition, commercial, municipal and industrial uses are any such uses which do not deplete the system containing the trust water more than two (2) acre feet per day.

096. Department. The Idaho Department of Water Resources.

(3-18-22)

 107.
 Director. The Director of the Idaho Department of Water Resources or a Department employee

 with authority delegated under Section 42-1701(3), Idaho Code.
 (3-18-22)(___)

— 11._ Legal Subdivision. A tract of land described by the government land survey and usually is described by government lot or quarter quarter, section, township and range. A lot and block of a subdivision plat recorded with the county recorder may be used in addition to the quarter quarter, section, township and range description. (3-18-22)

Q8. Generally Described Place of Use. A place of use authorized by an existing water right or permit consist with Sections 42-202, 42-219, 42-222, or 42-1411, Idaho Code consisting of a general area or boundary within which water diverted under the water right or permit is used.

09. Murphy Gage. The United States Geological Survey stream gage station (site identification number 13172500) located on the right bank of the Snake River at river mile 456.8, approximately 8.5 miles east-northeast of Murphy, Idaho and 0.9 miles downstream from the Swan Falls power plant at latitude 43° 15' 17. 33" N, longitude 116° 23' 26. 30" W, North American Datum of 1983, in the NW ¼ of the NW ¼ of Section 18, T.2S., R.1E., Boise Meridian, Hydrologic Unit 17050103.

120. Permit or Water Right Permit. The water right document issued by the Director authorizing the diversion and use of unappropriated public waters of the state or water held in t reallocated Trust by the state Water.

 (3 18 22)(___)

131. Priority, or Priority of Appropriation, or Priority Date. The date of appropriation established in the development of a water right. The priority of a water right for public water or trust water is used to determine the order of water delivery from a source during times of shortage. The earlier or prior date being the better right when an Application is filed in acceptable form unless a different date is set in accordance with applicable law.
(3-18-22)(

142. Project Works. A general term—which that_includes diversion works, conveyance—works infrastructure, and any devices which may be used to apply the water to the intended use. Improvements which have been made as a result of application of water, such as land preparation for cultivation, are not a part of the project

Section 000

Page 2

MWeaver_11012022

Formatted: Font: Bold

Formatted: Font: Bold	
Formatted: Font: Bold	

works. (3-18-22)(____)

— 15. _____ Single Family Domestic Purposes. Water for household use or livestock and water used for all other purposes including irrigation of up to one half (1/2) acre of land in connection with said household where total use is not in excess of thirteen thousand (13,000) gallons per day. (3-18-22)

13. Public Interest. The interests that the people of the state of Idaho have in the effects of a proposed Reallocation of Trust Water per Section 42-203C(2), Idaho Code.

_______**14.** Reallocation of Trust Water. Appropriation of Trust Water for a use other than hydropower generation to the extent the Water Rights Held in Trust are subordinated to permits issued for such other uses of water pursuant to Section 42-203C, Idaho Code. (_______)

_____165. Subordinated Water Right. A water right used for hydropower generation purposes that is subject to diminishment or depletion without compensation by upstream water rights which are initiated later in time and which are for a purpose other than hydropower generation purposes.

16. Swan Falls Trust Water Area. The reach of the Snake River extending downstream from Milner Dam (located in Sections 28 and 29, Township 10 South, Range 21 East, Boise Meridian) to Swan Falls Dam (located in Section 18, Township 2 South, Range 1 East, Boise Meridian) and all surface and ground water sources tributary to that reach of the Snake River. The area within which ground water is presently designated tributary to the reach of the Snake River extending downstream from Milner Dam to Swan Falls Dam is depicted in APPENDIX A. The Swan Falls Trust Water Area excludes any reach of the Snake River upstream of Milner Dam, the Snake River downstream of Swan Falls Dam, any surface or ground water tributary to the Snake River downstream of Swan Falls Dam. ()

17. Trust Water. That portion of an unsubordinated wWater right used in excess of the state established minimum stream flow at the Murphy Gage that was originally appropriated for hydropower generation purposes which is in excess of a minimum stream flow established by state action either with agreement of the holder of the hydropower right as provided by Section 42 203B(5), Idaho Code or without an agreement as provided by Section 42 203B(3), Idaho Code by the Water Rights Held In Trust that is made available for reallocation to uses other than hydropower generation to the extent the Water Rights Held in Trust are subordinated to permits issued for such other uses pursuant to Section 42-203C, Idaho Code.

18. Trust Water Right. A water right acquired pursuant to Sections 42-203B and 42-203C, Idaho Code which diverts water first appropriated under a Water Right Held in Trust. ()

 198.
 Unappropriated Water. The public waters of the state of Idaho in streams, rivers, lakes, springs, or ground_water-in exceeding the amount necessary to satisfy prior water rights including prior rights reserved by federal law.

 (3-18-22)(____)

20, Water Right Held in, Trust. A water right used for hydropower generation purposes that is in excess of a minimum stream flow established by state action and is held in trust by the state of Idaho in accordance with subsection (2) or subsection (3) of Section 42-203B, Idaho Code. The Water Rights Held in Trust for the Swan Falls Trust Water Area decreed by the Snake River Basin Adjudication are 02-02001A, 02-02001B, 02-02032B, 02-02036, 02-02065, 02-04000B, 02-04001B, 02-01035, 36-02013, 36-02018, 36-02026, 37-02128, 37-02471, 37-02472, 37-20709, and 37-20710. (1)

011. -- 024. (RESERVED)

025. GENERAL DESCRIPTION OF THE PROCEDURE TO BE USED FOR ALLOCATION-(RULE 25).

01. Applications to Appropriate Unappropriated Water-and Water Held in Trust. Applications The Director will process an Application to appropriate unappropriated-water and water held in trust as provided by Section 42-203B(3), Idaho Code, will be evaluated public waters as described in Section 040, and evaluate them as

Section 000

Page 3

MWeaver_11012022

-	Formatted: Font: Bold
1	Formatted: Font: Bold
-	Formatted: Font: Bold

Formatted: Font: Bold

Formatted: Font: Bold

Format	tted:	Font:	Bold
--------	-------	-------	------

described in Subsection 045.01, using the criteria of Section 42-203A(5), Idaho Code, which requires an assessment to be made of the impact of the proposed use on water availability for existing water rights, the adequacy of the water supply for the proposed use, whether the application is filed for speculative purposes, the financial ability of the applicant to complete the project, and the effect of the proposed use on the local public interest. (3-18-22)(____)

02. Applications to Appropriate Water from Sources Held by State in the Swan Falls Trust Water Area. Applications The Director will process an Application to appropriate water from sources on which the state holds water in trust, pursuant to Section 203B(5), Idaho Code, will be processed in a three-step analysis. Evaluation will consider the purposes of "trust water" established in Section 42-203B, Idaho Code. Swan Falls Trust Water Area as described in Section 040, and evaluate them as follows: (3-18-22)(___)

a. First, the proposed use must be evaluated Director will evaluate the Application as described in Subsection 045.01, using the procedures and criteria of Section 42-203A(5), Idaho Code._____()

i. If the Application is seeking unappropriated water within the Swan Falls Trust Water Area rather than a Reallocation of Trust Water and it satisfies all criteria of Section 42-203A(5), Idaho Code, -are-satisfied, the application Director may-be approved approve the Application for unappropriated water. An Application for unappropriated water within the Swan Falls Trust Water Area must demonstrate the public waters sought for appropriation exceed the amount necessary to satisfy all prior water rights, including the Water Rights Held in Trust.

______ii. ____If the applicationApplication does not satisfy the criteria of Section 42-203A(5)-(b), c, d, and e through (g), Idaho Code, or is found to reduce the water to existing water rights other than those held a Water Right Held in trust by the state Trust, the application will be denied Director may deny the Application.

iii. If the application Application satisfies all criteria of Section 42-203A(5), Idaho Code, except Section 42-203A(5), Idaho Code, but it is found to reduce the water held available to a Water Right Held in trust by the state Trust, it is seeking Reallocation of Trust Water and the application will be reviewed Director will review the Application under-criteria of Section 42-203C, Idaho Code Paragraph 025.02.b. (3-18-22)()

b. Second, the Director will evaluate the Application as described in Subsection 045.02, to determine whether it would cause a significant reduction under Section 42-203C(1), Idaho Code, requires a determination of whether the proposed use will significantly reduce, individually or cumulatively with existing uses and other uses reasonably likely to exist within twelve months of the proposed use, the amount of trust water available to the holder of the water right used for power production that is defined by agreement pursuant to subsection (5) of Section 42-203B, Idaho Code (hereinafter termed "significant reduction"). ()

i. If the Application will not cause a significant reduction-will not occur under Section 42-203C(1), the application may be approved Director may approve the Application without an additional evaluation of the public interest criteria of Section 42-203C(2), Idaho Code. (3-18-22)(___)

ii. If the Application will cause a significant reduction under Section 42-203C(1), Idaho Code, the Director will review the Application under Paragraph 025.02.c. ()

c. Third, based upon a finding of if the Application will cause a significant reduction, the proposed use will be evaluated Director will evaluate the Application as described in Subsection 045.03, to determine if the proposed reduction is in terms of the public interest Public Interest under the criteria of Section 42-203C(2), Idaho Code. If the Application is in the Public Interest, the Director may approve the Application. If the Application is not in the Public Interest, the Director may deny the Application. (3-18-22)(____)

026. -- 02934. (RESERVED)

030. LOCATION AND NATURE OF TRUST WATER (RULE 30).

Formatted: Section Name TOC2

Section 000

Page 4

01. Snake River Water Rights Agreement. The legislation ratifying the Snake River water rights agreement between the state of Idaho and Idaho Power Company places in trust a part of the flows available to Idaho Power Company under its hydropower water rights in the Snake River Basin between Swan Falls Dam and Milner Dam. The flows subject to the trust water provisions and reallocation under Section 42-203C(2), Idaho Code, are as follows: (3-18-22)

a. Trust water flows under the Snake River water rights agreement are located in the Snake River between Swan Falls Dam located in Section 18, Township 2 South, Range 1 East, Boise Meridian (B.M.) and Milner Dam located in Sections 28 and 29, Township 10 South, Range 21 East, Boise Meridian (B.M.) and all surface and groundwater sources tributary to the Snake River in that reach. (3-18-22)

b. Surface water and groundwater tributary to the Snake River upstream from Milner Dam is not trust water. After giving notice and considering public comment, the Director will designate the area in which groundwater is presumed to be tributary to the Snake River upstream from Milner Dam. Modification or changes in the designated boundary may be made only after providing notice and considering public comment. The area presently designated as tributary to the Snake River in the Milner Dam to Swan Falls Dam reach is appended to these rules (See Attachment A in APPENDIX A located at the end of this chapter), for information purposes only.(3–18–22)

c. Trust water flows under the Snake River water rights agreement are those occurring in the Snake River and tributaries in the geographic area designated in Subsection 030.01.a. that exceed the established minimum stream flows but are less than the water rights for hydropower generating facilities in the Swan Falls Dam to Milner Dam reach of Snake River, to the extent such rights were unsubordinated prior to the Snake River water rights agreement. Minimum average daily flows have been established by action of the Board and legislature at the U.S. Geological Survey gauging station located near Murphy (Section 35, Township 1 South, Range 1 West B.M.) in the amount of three thousand nine hundred (3900) efs from April 1 to October 31 and five thousand six hundred (5600) efs from November 1 to March 31, and at Milner gauging station located in Section 29, Township 10 South, Range 21 East, B.M. in the amount of zero (0) efs from January 1 to December 31. (3-18-22)

O2. Trust Water Created by State Action. Section 42-203B(3), Idaho Code, provides that trust water can be created by state action establishing a minimum flow without an agreement with the holder of the hydropower water right. Allocation of trust water so established will be pursuant to state law except the criteria of Section 42-203C, Idaho Code, will not be considered.
 (3-18-22)

03. Sources of Public Water Not Trust Water. The following sources of public water are not trust water and are not subject to the public interest provisions of Section 42-203C, Idaho Code: (3-18-22)

a. Sources or tributaries to sources upon which no hydropower generating facilities are located downstream within the state of Idaho. (3-18-22)

b. Sources or tributaries to sources which have a state hydropower water right permit or license or Federal Energy Regulatory Commission license which have not been subordinated, and the state of Idaho has not entered into an agreement with the holder of the hydropower water right pursuant to Section 42-203B(2), Idaho Code, and the State of Idaho has not established a minimum stream flow for purposes of protecting hydropower generation. (3-18-22)

c. Sources or tributaries to sources for which a state hydropower water right permit or license, or the Federal Energy Regulatory Commission license included a subordination condition. Such flows are considered to be public waters subject to appropriation under the provisions of Section 42-203A, Idaho Code. (3-18-22)

d. Flows in excess of established rights including rights used for hydropower purposes. Such flows are unappropriated waters subject to allocation under Section 42-203A, Idaho Code. (3-18-22)

e. Flows in the Snake River upstream from Milner Dam and all surface and groundwater tributaries to that reach. Such flows are subject to allocation under Section 42-203A, Idaho Code, without consideration of water rights existing downstream from Milner Dam (Reference: 42-203B(2), Idaho Code). (3-18-22)

Section 000

Page 5

031.--034. (RESERVED)

035. APPLICATION REQUIREMENTS (RULE 35).

01. General Provisions.

(3-18-22)

a. No person shall commence the construction of any project works or commence the diversion of the public water or trust water of the state of Idaho from any source without first having filed an application for permit to appropriate the water or other appropriate form with the department and received approval from the Director, unless exempted by these rules or by statute. (3-18-22)

 b.
 Any person proposing to commence a diversion of the public water or the trust water of the state of Idaho from a groundwater source for single family domestic purposes is exempt from the application and permit requirements of Subsection 035.01.a.

 (3-18-22)

c. Any person watering livestock directly from a natural stream or natural lake without the use of a constructed diversion works is exempt from Subsection 035.01.a. (3-18-22)

da. All application<u>An Applications for permit to appropriate public water or trust water of the state of</u> Idaho shall must be filed:

i. -On the form-provided, which may include attachments, prescribed by the dDepartment entitled "Application for Permit to Appropriate the Public Waters of the State of Idaho;"-and include ()

ii. In accordance with IDAPA 37.01.01, "Rules of Procedure of the Idaho Department of Water Resources," Section 053, either on paper, in PDF format, or through the Department's online filing process; ()

iii. With the applicable filing fee set forth in Section 42-221A, Idaho Code; and

iv. With all necessary information as described in Subsection 035.03.

b. The filing fees in Section 42-221A, Idaho Code, are based on the total rate (in cfs) or the total storage volume (in af) to be appropriated. Whenever the Application diversion rate and storage volume elements lead to different filing fees, the higher amount is the applicable filing fee. ()

 c.
 The Department will determine whether an Application is acceptable for filing under Subsection

 035.03 or if it requires clarification or correction.
 ()

e. The department will correspond with the applicant concerning applications which have been-When an Application is accepted for filing-by the department which but requires clarification or correction of the information required by Subsection 035.03. If the additional or corrected information is supplied after thirty (30) days, the priority date of the application will be determined by the date the additional or corrected information is received by the department unless the applicant has requested within the thirty (30) day period additional time to provide the information, has shown good reasons for needing additional time, and the Director has granted additional time, the Department will proceed as directed in Section 42-204(1), Idaho Code. (3-18-22)(___)

f. Failure to submit the additional or corrected information is cause for the Director to void the

Section 000

Page 6

MWeaver_11012022

Formatted: Font: Bold

Formatted: Font: Bold

department's re	ecords of the application.	(3-18-22)
02.	Effect of an Application.	(3-18-22)
a.	Any application that seeks to appropriate water from a source upon water an application for appropriation of unappropriated water. If the Dire	
water is not ave	ailable, the application to appropriation of anappropriated water. If the Dife ailable, the application, if otherwise approvable, will be reviewed for C, Idaho Code.	
acceptable for	The priority <u>date</u> of an <u>application for unappropriated or trust water</u> ate the <u>application is received</u> <u>Department receives the Application is</u> filing with the statutory filing fee in any official office of the depart <u>plication</u> remains fixed unless changed by <u>an</u> action of the Director in a $\frac{22}{10}$	n -complete <u>a</u> form-along with ment. The priority <u>date</u> of the
	An application for permit to appropriate water Application is not a wa e of water until approved by the Director in accordance with statutes the plication is approved. 22)()	
the application to another perso the assignment, the Application Water Resource	An-applicant's <u>Applicant's interest in an application for permit to apply</u> rty. An assignment of interest in an application must include evidence of was not filed for speculative purposes <u>Applicant may convey</u> (assign) on or entity. The person or entity to whom the <u>Application is conveyed</u> , in writing, within thirty (30) days after the assignment and notify other 1 is protested in accordance with IDAPA 37.01.01, "Rules of Procedu es," Section 202. The Department will not accept an assignment of A after the assignment if the Department issued a decision for the <u>Applic</u> 22)()	satisfactory to the Director that their interest in an Application must notify the Department of parties in the contested case if re of the Idaho Department of application received more than
03.	Requirements for Applications to Be Acceptable for Filing	(3-18-22)
a. with the statuto is acceptable for following infor	The following information shall be shown on an application for perm ry fee to an office of the department before the application for permit m or filing by the department, if it is filed in a manner stated in Paragra mation:	ay be accepted An Application
<u>ia</u> .	The nName and post office mailing address of the applicant shall be	listed Applicant Formatted: Font: Bold
i. its all directors	If the application Applicant is in the name of a corporation, also inclu and officers shall be provided	
	If the application <u>Applicant</u> is filed by or on behalf of a partnership he application shall provide_also include the names and addresses o ame of the managing member or partner, if any.	
ii <u>b</u> .	The name of the water sSource sought of water to be appropriated-st	hall be listed () Formatted: Font: Bold
i. divert water fro	Identify only one water source unless the Application is for a single is om more than one source.	interconnected system that will ()
ii.	For a surface water sources, the source of water shall be identified by the U.S. United States Geological Survey (USGS) Quadrangle map. If	the <u>surface water</u> source has is
not-been named	d <u>on the USGS Quadrangle map</u> , it can be described as "unnamed," but <u>irce</u> is tributary shall be identified . If the water source sinks into the grou	·

numed on the USOS Quadrangle map, describe the tributary as "sinks". If the water source flows into a tributary nume don the USOS Quadrangle map, for part of the year, additify the tributary as the numed source on the USOS Quadrangle map. iii. For ground a water sources under the ground surface, identify the source-shall-be-listed as "ground water." Only one-source shall be listed on an application unless the application is for a single-system which will have nore than one source. iv. For a low temperature geothermal resource, state how the source will be used primarily for its heat rahe and secondarily for its value as water or how the use qualifies for an exemption consistent with Section 42-233, data of the source of t	on the USGS Quadrangle map for part of the year and sinks into the ground for the other part the tributary as the named source on the USGS Quadrangle map. iii. For ground a water sources under the ground surface, identify the source shall be listed Only one source shall be listed on an application unless the application is for a single system wh an one source. iv. For a low temperature geothermal resource, state how the source will be used primaril d secondarily for its value as water or how the use qualifies for an exemption consistent with Sec	rt of the year, () ed as "ground hich will have ()
named on the USGS Quadrangle map. for part of the year and sinks into the ground for the other part of the year. (on the USGS Quadrangle map for part of the year and sinks into the ground for the other part the tributary as the named source on the USGS Quadrangle map. iii. For ground a water sources under the ground surface, identify the source shall be listed Only one source shall be listed on an application unless the application is for a single system wh an one source. iv. For a low temperature geothermal resource, state how the source will be used primaril d secondarily for its value as water or how the use qualifies for an exemption consistent with Sec	rt of the year, () ed as "ground hich will have ()
named on the USCS Quadrangle map for part of the year and sinks into the ground for the other part of the year. i(i) identify the tributary as the named source on the USCS Quadrangle map. (i) iii. For growed a water sources under the ground suffice; identify the source-shell-be-listed as "ground water." Only one source shall be listed on an application unless the application is for a single system which will have more than one source. (ii) iv. For a low temperature geothermal resource, state how the source will be used pullifies for an exemption consistent with Section 42-233, Idaho Code. (ii) 418-229() v. For an Application within the Swan Falls Trust Water Area, state if the application is seeking unappropriated water or Reallocation of Thust Water. (iii) iiig. The He gal description of the point of diversion and have place of use shall be isseed. (iii) iii. The Describe the location of the point of diversion and have place of use shall be hown to the merest fort (40) are subdivision on the S. United States Government Lot of the Public Land Survey System. (iii) iii. Subdivision makes, lot and block numbers, and any name in local common usage for the point of diversion, or place of use shall be the set is a proposed, state the number of ares to be irrigated to the merest one for (40) are subdivision of the point. (10) ares shall be listed is a merest on earting which and lock a map diversion dives is a Generally Described Place of Use indivision of the spine shall be listed as a function of the spine shall be listed as a more the app	on the USGS Quadrangle map for part of the year and sinks into the ground for the other part the tributary as the named source on the USGS Quadrangle map. iii. For ground a water sources under the ground surface, identify the source shall be listed Only one source shall be listed on an application unless the application is for a single system wh an one source. iv. For a low temperature geothermal resource, state how the source will be used primaril d secondarily for its value as water or how the use qualifies for an exemption consistent with Sec	rt of the year, () ed as "ground hich will have ()
ii. For ground a water sources under the ground surface, identify the source shall be listed as "ground water." Only one source shall be listed on an application unless the application is for a single system which will have more than one source. iv. For a low temperature geothermal resource, state how the source will be used primarily for its shart water and the secondarily for its value as water or how the use qualifies for an exemption consistent with Section 42:233, Idaho Code. (2) v. For an Application of the point of diversion and place of use shall be listed. (2) vig. The ellocation of the point of diversion and place of use shall be listed. (2) iii. The Describe the location of the point(s) of diversion and place of use shall be listed. (2) iii. The Describe the location of the point(s) of diversion and place of use shall be listed. (2) iii. Subdivision names, lot and block numbers, and any name in local common usage for the point of diversion; or place of use subdivision of the place of use scent acrease shall be listed to the nearest tent (10) are explication form. (1) iii. If irrigation + listed as a purpose of use is proposed, state the number of ares to be irrigated to the means of the place of use scente acrease shall be listed used. Formatted: Font: Bold iii. If irrigation + listed as a purpose of use is proposed, state the number of ares to be irrigated to the means of the flace of Use for an acristing water right or permit. If the Application form. <td< td=""><td>iii. For ground a water sources under the ground surface, identify the source shall be listed. Only one source shall be listed on an application unless the application is for a single system whan one source. iv. For a low temperature geothermal resource, state how the source will be used primaril d secondarily for its value as water or how the use qualifies for an exemption consistent with Secondarily for its value as water or how the use qualifies for an exemption consistent with Secondarily for its value as water or how the use qualifies for an exemption consistent with Secondarily for its value as water or how the use qualifies for an exemption consistent with Secondarily for its value as water or how the use qualifies for an exemption consistent with Secondarily for its value as water or how the use qualifies for an exemption consistent with Secondarily for its value as water or how the use qualifies for an exemption consistent with Secondarily for its value as water or how the use qualifies for an exemption consistent with Secondarily for its value as water or how the use qualifies for an exemption consistent with Secondarily for its value as water or how the use qualifies for an exemption consistent with Secondarily for its value as water or how the use qualifies for an exemption consistent with Secondarily for its value as water or how the use qualifies for an exemption consistent with Secondarily for the secondarily for the</td><th>ed as "ground nich will have ()</th></td<>	iii. For ground a water sources under the ground surface, identify the source shall be listed. Only one source shall be listed on an application unless the application is for a single system whan one source. iv. For a low temperature geothermal resource, state how the source will be used primaril d secondarily for its value as water or how the use qualifies for an exemption consistent with Secondarily for its value as water or how the use qualifies for an exemption consistent with Secondarily for its value as water or how the use qualifies for an exemption consistent with Secondarily for its value as water or how the use qualifies for an exemption consistent with Secondarily for its value as water or how the use qualifies for an exemption consistent with Secondarily for its value as water or how the use qualifies for an exemption consistent with Secondarily for its value as water or how the use qualifies for an exemption consistent with Secondarily for its value as water or how the use qualifies for an exemption consistent with Secondarily for its value as water or how the use qualifies for an exemption consistent with Secondarily for its value as water or how the use qualifies for an exemption consistent with Secondarily for its value as water or how the use qualifies for an exemption consistent with Secondarily for its value as water or how the use qualifies for an exemption consistent with Secondarily for the	ed as "ground nich will have ()
<pre>water." Only one source shall be listed on an application unless the application is for a single system which will have more than one source</pre>	Only one source shall be listed on an application unless the application is for a single system when one source. iv. For a low temperature geothermal resource, state how the source will be used primaril d secondarily for its value as water or how the use qualifies for an exemption consistent with Sec	nich will have
iv For a low temperature geothermal resource, state how the source will be used primarily for its heat value and secondarily for its value as water or how the use qualifies for an exemption consistent with Section 42-233, Idaho Code. () + 18-23() v. For an Application within the Swan Falls Trust Water Area, state if the application is seeking unappropriated water or Reallocation of Trust Water. () iig. The Legal description of the point of diversion and place of use shall be listed. () iig. The Describe the location of the point of diversion and place of use shall be described to the nearest for (40) are subdivision or U-S. United States Government Lot of the Public L and Survey System. () The location of aprings shall be described to the nearest ten (10) are state if the application form, () () iii If irrigation is listed as a purpose of use is an any name in local common usage for the point of diversion, or place of use shall may be included in the comments section of farm, () () iiii If irrigation is listed as a purpose of use is proposed, state the number of acres to be irrigated to the nearest encettenth (0.10 for an Application of less than ten (10) acres shall be listed uses sing water is a Generally Described Place of Use is and nexiting water ingbit or permit that authorizes a Generally Described Place of Use with an established digital boundary, state the name of the generally Described Place of Use and neuble a map depicting the Generally Described Place of Use and include a map depicting use equeested proposed, using values with a maximum of three simintent figures with no more	iv. For a low temperature geothermal resource, state how the source will be used primaril d secondarily for its value as water or how the use qualifies for an exemption consistent with Sec	()
relue and secondarily for its value as water or how the use qualifies for an exemption consistent with Section 42-233. Idaho Code. (3-148-22)() 	d secondarily for its value as water or how the use qualifies for an exemption consistent with Sec	ly for its heat
Idaho Code. (3-18-22)() v. For an Application within the Swan Falls Trust Water Area, state if the application is seeking unappropriated water or Reallocation of Trust Water. (a) iig. The-IL-egal description of the point of diversion and place of use shall be listed. (b) iig. The-IL-egal description of the point (a) of diversion and the place of use shall be described to the nearest forty (40) are subdivision or +L-S. United States Government Lot of the Public Land Survey System. (c) the location of springs shall be described to the nearest ten (10) erre truet. (c) (c) iii. If irrigation is listed as a purpose of use is proposed, state the number of acres to be irrigated to the nearest whole acre in each forty (40) are subdivision of the place of use except acreage shall be blace of use shall may be included in the comments section of the place of use is a Generally Described Place of Use for an existing water right or permit that autorizes a Generally Described Place of Use shall be listed uses in a Generally Described Place of Use and include a map depicting the Generally Described Place of Use and include a map depicting the Generally Described Place of Use and include a map depicting the Generally Described Place of Use and include a map depicting the Generally Described Place of Use and include a map depicting the Generally Described Place of Use and include a map depicting the Generally Described Place of Use and include a map depicting the Generally Described Place of Use and include a map depicting the Generally Described Place of Use and include a map depicting the Generally Described Place of Use and include a map depicting the general to proxee, (c) + 2-2)		
unappropriated water or Reallocation of Trust Water. (
iiig. The-lL egal description of the point of diversion and place of use shall be-listed. Formatted: Font: Bold i. The Describe the location of the point(s) of diversion and the place of use shall be described to the nearest forty (40) acre subdivision or U.S. United States Government Lot of the Public Land Survey System. The location of springs shall be described to the nearest ten (10) acre tract. iii. Subdivision names, lot and block numbers, and any name in local common usage for the point of diversion, or place of use shall may be included in the comments section of the application form. ()) iii. If irrigation is listed as a purpose of use is proposed, state the number of acres to be irrigated to the nearest whole acre in each forty (40) acre subdivision of the place of use except acreage shall be shown to the nearest one-tenth (0.10) for an Application of less than ten (10) acres shall be listed anless the place of use is a Generally Described Place of Use with an established digital boundary, state the name of the Generally Described Place of Use and include a map depicting the Generally Described Place of Use and include a map depicting the Generally Described Place of use to purpose of beneficial use requested proposed, using values with a maximum of three significant figures with no more precision than hundredths for rate and tenths for volume. () wij. Impoundment (storage) applications shall show. For an Application to store water, the maximum acre feet application includes a plan of operation for filling the reservor facility more than once precision than hundredths for rate and tenths for volume. () Formatted: Font: Bold wij. <t< th=""><th></th><th>on is seeking</th></t<>		on is seeking
i. The Describe the location of the point(s) of diversion and the place of use shall be described to the nearest forty (40) acre subdivision or U-S. United States Government Lot of the Public Land Survey System.	priated water or Reallocation of Trust Water.	()
nearest forty (40) acre subdivision or U.S. United States Government Lot of the Public Land Survey System.() The location of springs shall be described to the nearest ten (10) acre tract. 	iiic. The IL egal description of the point of diversion and place of use shall be listed.	() Formatted: Font: Bold
The location of springs shall be described to the nearest ten (10) are tract. i. Subdivision names, lot and block numbers, and any name in local common usage for the point of diversion, or place of use shall may be included in the comments section of the application form. (
diversion; or place of use shall may be included in the comments section of the application form. (stem.()
diversion; or place of use shall may be included in the comments section of the application form. (ii. Subdivision names, lot and block numbers, and any name in local common usage for	or the point of
nearest whole acre in each forty (40) acre subdivision of the place of use except acreage shall be shown to the nearest one-tenth (0.10) for an Application of less than ten (10) acres shall be listed unless the place of use is a Generally Described Place of Use for an existing water right or permit. If the Applicant owns an existing water right or permit that authorizes a Generally Described Place of Use and include a map depicting the Generally Described Place of Use boundary. (3- the 22)(
one-tenth (0.10) for an Application of less than ten (10) acres shall be listed unless the place of use is a Generally Described Place of Use for an existing water right or permit. If the Applicant owns an existing water right or permit that authorizes a Generally Described Place of Use with an established digital boundary, state the name of the Generally Described Place of Use and include a map depicting the Generally Described Place of Use boundary. (3- 18-22)(
that authorizes a Generally Described Place of Use with an established digital boundary, state the name of the Generally Described Place of Use and include a map depicting the Generally Described Place of Use boundary. (3- ivgl. The qQuantity of water to be diverted shall be listed as a. () i. Include the rate of flow in cubic feet per second cfs and/or as a the volume to be stored of water to be stored in acre-feet af per year for each purpose of beneficial use requested proposed, using values with a maximum of three significant figures with no more precision than hundredths for rate and tenths for volume. (3-18-22)() wij. Impoundment (storage) applications shall show For an Application to store water, the maximum acre-feet requirement af per year which shall may not exceed the storage facility capacity of the impoundment structure unless the application describes Application includes a plan of operation for filling the reservoir facility more than once per year. The refill plan may include refills for seepage, evaporation, use from storage, and other purposes the		
Generally Described Place of Use and include a map depicting the Generally Described Place of Use boundary. (3-18-22)(
ivgl. The qQuantity of water to be diverted shall be listed as a. () Formatted: Font: Bold i. Include the rate of flow in cubic feet per second cfs and/or as a the volume to be stored of water to be stored in acre-feet af per year for each purpose of beneficial use requested proposed, using values with a maximum of three significant figures with no more precision than hundredths for rate and tenths for volume. (3-18-22)() Formatted: Font: Bold vii. Impoundment (storage) applications shall show For an Application to store water, the maximum acre-feet requirement af per year which shall may not exceed the storage facility capacity of the impoundment structure unless the application includes a plan of operation for filling the reservoir facility more than once per year. The refill plan may include refills for seepage, evaporation, use from storage, and other purposes the		
i. Include the rate of flow in-cubic feet per second cfs and/or-as a the volume to be stored of water to be stored in acre-feet af per year for each purpose of beneficial use requested proposed, using values with a maximum of three significant figures with no more precision than hundredths for rate and tenths for volume. (3-18-22)() vij. Impoundment (storage) applications shall show For an Application to store water, the maximum acre-feet requirement af per year which shall may not exceed the storage facility capacity of the impoundment structure unless the application describes Application includes a plan of operation for filling the reservoir facility more than once per year. The refill plan may include refills for seepage, evaporation, use from storage, and other purposes the		
be stored in aere-feet af per year for each purpose of beneficial use requested proposed, using values with a maximum of three significant figures with no more precision than hundredths for rate and tenths for volume. (3-18-22)() vii. Impoundment (storage) applications shall show For an Application to store water, the maximum aere-feet requirement af per year which shall may not exceed the storage facility capacity of the impoundment structure unless the application describes Application includes a plan of operation for filling the reservoir facility more than once per year. The refill plan may include refills for seepage, evaporation, use from storage, and other purposes the	ived. The qQuantity of water to be diverted shall be listed as a.	() Formatted: Font: Bold
of three significant figures with no more precision than hundredths for rate and tenths for volume. (3-18-22)() vii. Impoundment (storage) applications shall show For an Application to store water, the maximum acre-feet requirement af per year which shall may not exceed the storage facility capacity of the impoundment structure unless the application describes Application includes a plan of operation for filling the reservoir facility more than once per year. The refill plan may include refills for seepage, evaporation, use from storage, and other purposes the		
acre-feet requirement af per year which shall may not exceed the storage <u>facility</u> capacity of the impoundment structure unless the application describes <u>Application includes</u> a plan of operation for filling the <u>reservoir facility</u> more than once per year. The refill plan may include refills for seepage, evaporation, use from storage, and other purposes the		
unless the application describes <u>Application includes</u> a plan of operation for filling the <u>reservoir facility</u> more than once per year. <u>The refill plan may include refills for seepage</u> , evaporation, use from storage, and other purposes the		
once per year. The refill plan may include refills for seepage, evaporation, use from storage, and other purposes the		
	year. The refill plan may include refills for seepage, evaporation, use from storage, and other	purposes the
show facility, include a maximum rate of diversion to storage as well as and the total storage volume. Unless the	cility, include a maximum rate of diversion to storage as well as and the total storage volume	e. <u>Unless the</u>
storage facility is the end use of water, the Application need not include short-term (24-hour or less) storage that facilitates operation of a water distribution system if the capacity of the storage facility is equal to or less than the		
volume of water diverted within 24-hours at the requested diversion rate in combination with existing water rights utilizing the same system and short-term storage operations will not interfere with existing water rights. (3-18-22)(of water diverted within 24-hours at the requested diversion rate in combination with existing	g water rights
)		
viig. The nature of the proposed bBeneficial use or uses of the water shall be listed. While the purpose Formatted: Font: Bold	vije. The nature of the proposed bBeneficial use or uses of the water shall be listed. While	e the purpose Formatted: Font: Bold
may be		
i. dDescribed the proposed use of the water. So long as a narrative or other Application material		
	i. dDescribed the proposed use of the water. So long as a narrative or other Applica	ition material
Section 000 Page 8 MWeaver_11012022		

describes details of the proposed use, the description used in the purpose of use field may be in general terms such as irrigation, industrial, or municipal, a description sufficient to identify the proposed use or uses of the water shall also be included. (3-18-22)(____)

ii. For a municipal purposes Application, attach a complete "Municipal Water Right Application Checklist." The "Municipal Water Right Application Checklist" is a form attachment available from the Department.

iii. For a municipal purposes Application that proposes to appropriate water for reasonably anticipated future needs, include justification for the service area, planning horizon, population projection, and water demand within the service area at the end of the planning horizon. Also include a gap analysis showing the existing water right is insufficient to meet the municipal purposes need at the end of the planning horizon.

iv. For a municipal purposes Application that does not propose to appropriate water for reasonably anticipated future needs, include a water requirement narrative with a map of the service area, current water needs, water needs after five years, and any existing plan for assigning the water right to a subdivision homeowners association or other local entity.

v. For a municipal purposes or multi-domestic use Application where the Applicant intends to sell a portion of the place of use to an individual parcel or lot owner resulting in different place of use property ownership before the proof of beneficial use due date, describe the plan the Applicant has to convey the permit, resulting from Application approval, to the system operator prior to conveying individual parcels or lots. ()

 viiif.
 The pPeriod of each year during which water will be diverted, stored and beneficially used shall be listed. The period of use.

. A period of use must be listed for each beneficial use proposed in the Application.

ii. fFor irrigation purposes shall use, the period of use must coincide with the annual periods of use shown in Figure 1 in APPENDIX B (located at the end of this chapter), unless it can be shown to the satisfaction of the Director that a different period of use is necessary. (3-18-22)(____)

ixg. The proposed method of diversion, conveyance system and system All proposed project works for diverting, distributing, and using the water-shall be described. (3-18-22)(_______)

h. Any other water right used at the place of use for the same purpose. Include water right number or name of the delivery organization, such as a municipal provider, canal company, irrigation district, ditch user association, or other delivery entity that supplies water for the same use at the Application place of use, if any. Also state if the Applicant is entitled to distribution of water from the entity's distribution system, but the entity's distribution system is incapable of delivering water to the Application place of use. ()

i. Ownership or other legal access to the point of diversion, place of use, and conveyance system. If someone other than the Applicant owns the property at the point of diversion, place of use, or conveyance system, include a description of the arrangement, or proposed arrangement, enabling the Applicant to access the property for the purposes proposed in the Application. ()

xj. The pPeriod of time required for completion of the project works and application of water to the proposed beneficial use shall be listed. This While a permit holder may request extensions of the permit development period under Section 42-204, Idaho Code, the period of time shall stated on an Application may not exceed the time required to diligently and uninterruptedly apply the water to beneficial use and shall not exceed five (5) years unless the Application is for municipal reasonably anticipated future needs. (3-18-22)(____)

xik.A mMap or plat of sufficient scale-(not less than two (2) inches equal to one (1) mile) to show the
proposed project-proposed shall be included. The map or plat shall agree with the legal descriptions and other
information shown on the application.(3-18-22)(____)

Formatted: Font: Bold

Formatted: Numbered + Level: 1 + Numbering Style: i, ii, iii, ... + Start at: 1 + Alignment: Left + Aligned at: 0.5" + Indent at: 1"

Formatted: Font: Bold

Section 000

Page 9

xiil. The application form shall be signed by the applicant listed on the application. Applicant signature or evidence must be submitted to show that the signatory has authority to sign the application.

i. <u>An applicationFor an Application</u> in more than one (1) name-shall be signed by <u>, include the</u> signature of each applicant unless <u>"or" connects</u> the names are joined by "or" or "and/or.".(3-18-22)(______)

xiii. Applications-For an Application by a corporations, companies-ory, municipalitiesy, governmental entity or agency, or other organizations shall be signed by, include the signature and title of an officer of the corporation or company or an elected official of the municipality or an individual authorized by the governmental entity or agency or other organization to sign the application<u>Application</u>. The signator's title shall be shown with the signature. Alternatively, the Application may be signed by an authorized agent of the Applicant in accordance with Subparagraph 035.03.1.iii. (3-18-22)(___)

 xiviji.
 Applications may be signed by a person having a current "power of attorney" If the signatory is an

 authorized by agent of the applicant. A copy of the "Applicant, include a power of attorney" shall be included with

 the application or other documentation demonstrating the signatory has legal authority to sign on behalf of the

 Applicant. If the signatory is a licensed attorney, power of attorney is not required.
 (3-18-22)(___)

 xv. Applications to appropriate water in connection with Carey Act or Desert Land Entry proposals shall include evidence that appropriate applications have been filed for the lands involved in the proposed project.
 (3-18-22)

04. Amended Applications. (3-18-22)

a. Applications for permit shall be amended whenever significant changes to the place, period or nature of the intended use, method or location of diversion or proposed use of the water <u>An Applicant or the Applicant's agent must amend an Application if the Applicant intends to change the purpose of use, period of use, point of diversion, place of use, method or location of water diversion, amount of diversion, or make other substantial changes from that shown on the pending application are intended. An application shall be amended if the proposed change will result in a greater rate of diversion or depletion (see Subsection 035.04.c.), if the point of diversion, place of use, or point of discharge of the return flow are to be altered, if the period of the year that water will be used is to be changed. The Department may clarify source or tributary names or the irrigation period of use that do not meet Paragraph 035.03.b. and 035.03.f. requirements by documenting the official record without the Applicant amending the Application. (3-18-22)(____)</u>

b. An <u>application can be amended Applicant or the Applicant's agent may amend an Application to clarify the name of the source of water but may not be amended an <u>Application</u> to change the source of water. (3-18-22)(____)</u>

c. An amendment which that increases the rate of diversion, increases the volume of water diverted per year or the volume of water depleted, lengthens the period of use, or adds an additional purpose of <u>beneficial</u> use shall will result in the <u>Department changing the Application</u> priority-of the application for permit being changed date to the date the <u>Department received the</u> amended application is received by the department <u>Application</u>. (3-18-22)(

d. An-application for permit may be amended by endorsement by the applicant or his the Applicant's agent may amend an Application by:

i. Striking each item to be changed on the original-application for permit Application form-which endorsement shall be initialed and-dated. If the changes required to the information on the application are, in the judgment of the Director, substantial enough to cause confusion in interpreting the application form, the amended application shall be submitted on initialing and dating each change;

Section 000

Page 10

ii. Filing a new-application for permit <u>Application</u> form to be designated as an amended-application. <u>Application</u>; or (____)

iii. Changing an Application electronically via the Department's online filing process. (3-18-22)(_____)

e. An-If the amendment increases the total diversion rate or total storage volume requested, the amended-application shall be accompanied by Application must include the additional filing fee required by Section 42-221A, Idaho Code, if the total rate of diversion or total volume of storage requested is increased and by the fee required by Section 42-221F, Idaho Code, for readvertising if notice of the original application has been published. (3-18-22)(____)

f. If the <u>applicant's Applicant's</u> name or mailing address changes, the <u>applicant shall in writing</u> <u>Applicant or the Applicant's agent must</u> notify the <u>department</u> <u>Department</u> of the change <u>in writing</u>. (3-18-22)(_____)

036. DELAYED PROCESSING.

()

An Applicant may request in writing that the Department delay commencement or interrupt processing of the Applicant's Application for a period not to exceed one (1) year. The Department may approve the request unless the delay will injure existing water rights, the Applicant seeks the delay for speculative purposes, or the delay does not serve the interest of the people of Idaho. The Department may approve a request for delay for a shorter period or upon conditions and may renew the approval upon written request.

0367.--_039. (RESERVED)

040. PROCESSING APPLICATIONS FOR PERMIT AND REPROCESSING PERMITS (RULE 40).

	General.	(3-18-22)
a. the following	Unprotested applications, whether for unappropriated water or trust water, will be pr general steps:	ocessed using (3-18-22)
——i .	Advertisement and protest period;	(3-18-22)
ii. determined to	Department review of applications and additional information, including department be necessary by the Director;	field review if (3-18-22)
<u> </u>	Fact finding hearing if determined to be necessary by the Director;	(3-18-22)
iv	Director's decision;	(3-18-22)
	Section 42-1701A, Idaho Code, hearing, if requested; and	(3-18-22)
	Director's decision affirmed or modified.	(3-18-22)
b. following gen	Protested applications, whether for unappropriated water or trust water, will be proce eral steps:	ssed using the (3-18-22)
<u> </u>	Advertisement and protest period;	(3-18-22)
——————————————————————————————————————	Hearing and/or conference;	(3-18-22)
	Department review of amplications, bearing record and additional information include	a donortmont

 iii.
 Department review of applications, hearing record and additional information including department

 field review if determined to be necessary by the Director.
 (3-18-22)

Section 000

MWeaver_11012022

Formatted: Section Name TOC

iv.	Proposed decision (unless waived by parties); (3-	18-22)
v.	Briefing or oral argument in accordance with the department's adopted Rules of Procedure.	10 22)
vi.	-Director's decision accepting or modifying the proposed decision. (3-	18-22)

c. The Director's decision rejecting and denying approval of an application for permit filed for diversion from a source previously designated as a critical groundwater area or upon which a moratorium has previously been entered may be issued without advertisement of the application. (3-18-22)

d. An applicant may request in writing that commencement of processing of his or her application be delayed for a period not to exceed one (1) year or that processing be interrupted for a period not to exceed six (6) months. The Director at his discretion may approve the request unless he determines that others will be injured by the delay or that the applicant seeks the delay for the purpose of speculation, or that the public interest of the people of Idaho will not be served by the delay. The Director may approve a request for delay for a shorter period of time or upon conditions, and may renew the approval upon written request. (3-18-22)

021. Public Notice Requirement.

(3-18-22)

a. Applications for permit which have not been advertised Publication of an Application will be in accordance with Section 42-203A, Idaho Code. (3-18-22)(

i. Advertisement of applications for permit proposing a rate of diversion of ten (10) cfs or less or storage of one thousand (1000) AF or less shall comply with Section 42-203A, Idaho Code. The first required advertisement will be published on the first or third Thursday of a month when published in daily newspapers and on the first or third publishing day of the month for weekly newspapers. (3-18-22)

ii. Advertisement of applications for permit in excess of the amounts in Subsection 040.02.a.i. shall comply with Subsection 040.02.a.i. and shall also be published in a newspaper or newspapers to achieve statewide circulation. (3-18-22)

iiib. Statewide For an Application that proposes diversion in excess of ten (10) cfs or one thousand (1,000) af, the Department will accomplish statewide circulation with respect to required by Section 42-203A(2), Idaho Code, shall be obtained by publication of a legal notice at least once each week for two (2) successive weeks in; (

i. - A newspaper, as defined in Section 60-106, Idaho Code, of general circulation in the county in which the point of diversion is located; and by publication ()

ii. of a legal notice at least once each week for two (2) successive weeks in at At least one (1) daily newspaper, as defined in Section 60-107, Idaho Code, published in each of the department's Department's four (4) administrative regions and determined by that the Director to be determines is of general circulation within the department's Department's region within which it is published. The administrative regions of the department are identified on Figure 2 in APPENDIX C (located at the end of this chapter). The

iii. Upon request, the Department will supply the names of newspapers used for statewide publication are available from any department office.

b. Applications for permit which have been advertised. (3-18-22)

i. Notice of applications for permit for water from the Snake River between Swan Falls Dam and Milner Dam or surface and groundwater tributaries to that reach of Snake River which were advertised prior to July 1, 1985 and have been held without final action by the department due to the Swan Falls controversy shall be

Section 000

Page 12

MWeaver_11012022

readvertised by the Director in accordance with Subsection 040.02.a. as appropriate to allow opportunity for protests to be entered with respect to the public interest criteria of Section 42-203C(2), Idaho Code. (3-18-22) - Applications for permit from the Snake River or surface and groundwater sources upstream from Milner Dam which have been held without action due to the Swan Falls controversy may be processed without readvertisement. (3 - 18 - 22)- The applicant shall pay the readvertisement fee provided in Section 42-221F, Idaho Code, prior to iii. the readvertisement. (3 - 18 - 22)-Failure to pay the readvertising fee within thirty (30) days after the applicant is notified to do so is iv cause for the Director to void the application. (3-18-22)(3-18-22) Notice of existing permits. Existing permits appropriating water held in trust by the state of Idaho issued prior to July 1, 1985, unless exempted by Subsection 040.02.c.ii. shall be subject to the review requirements of Section 42-203D, Idaho Code, and shall be readvertised in accordance with Subsection 040.02.a. as appropriate. The review is limited to the criteria described in Section 42-203C(2), Idaho Code. (3 - 18 - 22)ii. Permits exempt from the provisions of Section 42-203D, Idaho Code, include: (3 - 18 - 22) Permits appropriating water not held in trust by the state of Idaho; (3-18-22)(1)(2) Permits for DCMI uses, stockwater uses and other essentially non-consumptive uses as determined by the Director; and (3 - 18 - 22)Permits for which an acceptable proof of beneficial use submittal was received by the department (3) prior to July 1, 1985, or permits for which an acceptable proof of beneficial use was submitted after July 1, 1985, if evidence satisfactory to the Director has been received to show that the permit was fully developed prior to July 1, 1985 to the extent claimed on the proof of beneficial use. (3 - 18 - 22)Holders of permits subject to the review requirement of Section 42-203D, Idaho Code, shall pay in advance, upon the request of the Director, the readvertising fee required by Section 42-221F, Idaho Code. (3-18-22) Failure to pay the readvertising fee within thirty (30) days after the applicant is notified to do so is iv. cause for the Director to cancel the permit. -(3-18-22)The Department shall make an Application accepted for filing available on the Department's website c. in accordance with Section 42-203A(3), Idaho Code. Publication in the newspaper in accordance with Section 42-203A(2), Idaho Code constitutes the official notice of the Application. An Application amended pursuant to Paragraph 035.04.a. after publication requires republication. The Applicant must file the amended Application with the republication fee prescribed in Section 42-221F, Idaho Code. The Director may deny approval of an Application filed for diversion of ground water in a f. designated critical ground water area without publication of the Application if the Director believes that there is insufficient water available for the proposed water use. If a moratorium order is amended or repealed allowing the Director to continue processing an Application previously held without final action by the Director, the Department will republish an Application that was published prior to being held for the moratorium. The Applicant must pay the republication fee prescribed in Section 42-221F, Idaho Code prior to the republication.

Section 000

Page 13

MWeaver_11012022

<u>h.</u>	Failure to pay a required republication fee within thirty (30) days after the Applicant is notified to	Formatted: Font: Bold
$\frac{do \ so \ is \ cause \ f}{36.}$	or the Department to void the application, unless a processing delay is approved pursuant to Section	
0 <u>32</u> .	Protests, Intervention, Hearings, and Appeals. (3-18-22)	
_	Protests. (3-18-22)	
а.		
i. comply Section	Protests against the approval of an application for permit or against a permit being reprocessed shall 42-203A, Idaho Code governs protests against approval of an Application. The Department will	
	test in accordance with the requirements for pleadings as described in the department's adopted IDAPA s of Procedure of the Idaho Department of Water Resources."	
	22)()	
	Protests against the approval of an application for permit or against a permit being reprocessed will	
	vred if received by the department after receipt of the application by the department and prior to the e protest period announced in the advertisement unless the protestant successfully intervenes in the	
proceeding.	(3-18-22)	
	General statements of protest (blanket protests) against appropriations for a particular class of use ular source of water will not be considered as valid protests by the Director. (3-18-22)	
b.	Intervention. Requests to intervene in a proceeding pending before the department shall comply	
with the Depart	ment's adopted Rules of Procedure. (3-18-22)	
c. of Procedure.	Hearings. Hearings will be scheduled and held in accordance with the department's adopted Rules (3-18-22)	
d. Idaho Code.	Appeals. Any final decision of the Director may be appealed in accordance with Section 42-1701A, -(3-18-22)	
b. the same inform	A protest may be filed on a form prescribed by the Department or in any other format that includes nation as the Department's prescribed form. ()	Formatted: Font: Bold
	The Department will not accept a protest or petition to intervene unless the protest or petition to d with the statutory filing fee prescribed in Section 42-221L, Idaho Code except any subdivision of ined in Section 67-2301, Idaho Code, is exempt from paying filing fees.	Formatted: Font: Bold
	If a single protest names more than one individual protestant and does not identify a representative, will consider the first person listed the spokesperson and primary contact for service of documents for	Formatted: Font: Bold
the group of inc	lividuals named as protestants. ()	
e,	The Department will not consider a general protest (blanket protest) against Applications for a of use or from a particular source of water a valid protest. A protest must identify a specific Application	Formatted: Font: Bold
as the matter pr		
04 <u>3</u> .	Burden of Proof. (3-18-22)	
a.	Burden of proof is divided into has two (2) parts: first, the burden of coming forward with producing sent a prima facie case, and second, the ultimate burden of persuasion. $(3-18-22)($	
b. followsFor eval	The burden of coming forward with evidence is divided between the applicant and the protestant as uation of Section 42-203A(5), Idaho Code criteria for a protested Application: (3-18-22)()	
i.	The applicant shall bear Applicant has the initial burden of coming forward with producing evidence	
G	D14	
Section 000	Page 14 MWeaver 11012022	

for the evaluation of the criteria (a) through (d) of in Sections 42-203A(5)(a) through (d), Idaho Code; and of producing evidence of which the Applicant is knowledgeable for the evaluation of the criteria in Sections 42-203A(5)(e) through (g), Idaho Code. (3-18-22)(____)

ii. The applicant shall bear the initial burden of coming forward with evidence for the evaluation of criterion (e) of Section 42-203A(5), Idaho Code, as to any factor affecting local public interest of which he is knowledgeable or reasonably can be expected to be knowledgeable. The protestant shall bear <u>has</u> the initial burden of coming forward with producing evidence of which the protestant can reasonably be expected to be more cognizant than the Applicant for those factors relevant to criterion (e) of the evaluation of the criteria in Sections 42-203A(5)(e) through (g), Idaho Code, of which the protestant can reasonably be expected to be more cognizant than the applicant.

 iii.
 The applicant has the ultimate burden of persuasion of the criteria in Sections 42-203A(5)(a) through

 (g). Idaho Code.
 ()

 iii.
 The protestant shall bear the initial burden of coming forward with evidence for the evaluation of

<u>For evaluation of Section 42-203C(2)</u>, Idaho Code, and of demonstrating criteria for a protested

i. The protestant has the initial burden of producing evidence, as outlined in Subsection 045.02, that the Application will cause a significant reduction, except that the applicant shall provide details Applicant has the initial burden of producing evidence of the proposed project design, construction, and operation of the project, and directly associated operations to allow the impact of the project to be evaluated of which the Applicant is knowledgeable or can reasonably be expected to be knowledgeable. (3-18-22)(___)

c. The applicant has

the public interest criteria of

ii. The protestant has the ultimate burden of persuasion for the criteria of Section 42-203A, Idaho Code, and the protestant has the ultimate burden of persuasion for on whether the Application causes a significant reduction, as outlined in Subsection 045.02, and whether it meets the Public Interest criteria of in Section 42-203C(2), Idaho Code, as outlined in Subsection 045.03. (3-18-22)(______)

d. For an unprotested applications or permits to be reprocessed Application or an Application for which all protests have been resolved, the Director will evaluate the applicationApplication, any information submitted filed pursuant to Subsections 040.05.e., 045.01, 045.02, and 045.03, and information in the files and records of the department, and the results of any studies the department may conduct Department to determine compliance with the appropriate criteria Sections 42-203A(5) and 42-203C, Idaho Code. For an unprotested Application or an Application for which all protests have been resolved, the Applicant has the burden of producing evidence and the ultimate burden of persuasion on whether the Application satisfies the applicable statutory criteria. (3-18-22)(

e. In protested matters the Director will take official notice of information as described in the department's adopted Rules of Procedure, and will, prior to considering, circulate to the parties information from department studies and field examinations concerning the protested application or permit being reprocessed, if such information has not otherwise been made a part of the hearing record. (3-18-22)

054. Additional Information Requirements.

(3-18-22)

a. For unprotested applications and permits being reprocessed, The Director may require the Applicant to file any of the additional information required by Subsection described in Paragraphs 040.05.ee. or 040.05.f. if the official record for the Application does not contain sufficient information to evaluate the applicable criteria in Section 045 and other statutory criteria. shall be submitted within thirty (30) days after the Director notifies The Director will specify the additional information required in the information request to **the** applicant that the application upon request by the applicant and upon a showing of good cause. Failure to submit the required information within the time period allowed will be cause for the Director to void an application or to advance the priority of a permit being reprocessed by the information submittal is late. The Director will provide opportunity for hearing as

Section 000

Page 15

MWeaver 11012022

provided in Section 42-1701A, Idaho Code Applicant. ()	
b. Unless the Director determines otherwise, information described in Paragraphs 040.05.e. or	Formatted: Font: Bold
040.05.f. is not required for: (3-18-22)()	
i. An Application that seeks to appropriate five (5) cfs or less, or store five hundred (500) af or less of unappropriated water.	
ii. An Application that seeks to use water from a source in the Swan Falls Trust Water Area to irrigate two hundred (200) acres or less or any other use that the Director determines will reduce the flow of the Snake River measured at the Murphy Gage by two (2) af per day or less. ()	
g. Unless the Director determines otherwise, information described in Paragraph 040.05.f. is required for an Application that seeks the use of water from a source in the Swan Falls Trust Water Area for irrigation of more	Formatted: Font: Bold
than two hundred (200) acres or any other use that the Director determines will reduce the flow of the Snake River measured at the Murphy Gage by more than two (2) af per day.	
bd . For protested applications or protested permits being reprocessed, the information required by Subsection 040.05.e. may be requested by the Director to be submitted Unless the Director extends the time for filing additional information, the Applicant must file the additional information within thirty (30) days after notification by the Director, may be made a part of the record of the hearing held to consider the protest, or may be made available in accordance with any pre-hearing discovery procedures notifies the Applicant of the additional information requirements.	
i. The Director will only grant an extension of time to file the required additional information if the Applicant files a written request showing good cause. ()	
ii. If the required <u>additional</u> information is <u>not filed</u> within the time <u>period</u> allowed <u>will be cause for</u> , the Director-to <u>may</u> void-an <u>application</u> the <u>Application</u> or to advance the <u>Application</u> priority of a <u>permit being</u> reprocessed <u>date</u> by the number of days that the information submittal is late. (3-18-22)()	
eg. The following For purposes of evaluating the criteria in Subsection 045.01, the Director may request additional information shall be submitted for applications to appropriate unappropriated water or trust water and for permits being reprocessed for trust water. The additional information submittal requirements of this rule are waived for filings which seek to appropriate five (5) of sor less or storage of five hundred acre feet (500 AF) or less and for filings seeking reallocation of trust water which the Director determines will reduce the flow of the Snake River measured at Murphy Gauge by not more than two (2) acre-feet per day. For filings proposing irrigation as a purpose of see, the additional information is required if more than two hundred (200) acres will be irrigated. However, the	
Director may specifically request submittal of any of the following information for any filing, as he determines necessary. Information relative to the effect on existing water rights, Section 42-203A(5)(a), Idaho Code, shall be submitted as follows, including but not limited to the following: (3-18-22)()	
i. For applications appropriating springs or surface streams with five (5) or fewer existing users, either the identification number, or the name and address of the user, and the location of the point of diversion and nature of use for each existing water right shall be submitted. (3-18-22)	
ii. For applications appropriating groundwater, a plat shall be submitted locating the proposed well relative to all existing wells and springs and permitted wells within a one-half mile radius of the proposed well. (3-18-22)	
iii. Information shall be submitted concerning any <u>Project</u> design, construction, or operation techniques which, or mitigation measures that the Applicant will be employed to eliminate or reduce the impact on other water rights. (3-18-22)()	
d. Information relative to sufficiency of water supply, Section 42-203A(5)(b), Idaho Code, shall be	
Section 000 Page 16 MWeaver_11012022	

C11	hmitted	l as fol	lows.
94	ommee	140 101	10 11 5.

(3-18-22)

ii. Information shall be submitted on the <u>The proposed project</u> water requirements of the proposed project, including, but not limited to, the required diversion rate during the peak use period and the average use period, the volume to be diverted per year, the period of year that <u>when</u> water is required, and the volume of water that will be consumptively used per year. (3-18-22)()

iii. Information shall be submitted on the <u>The</u> quantity of water available from the source applied for, including; but not limited to, information concerning the flow rates for surface water sources available during periods of peak and average project water demand, information concerning the properties of the aquifers that from which water is to be taken from for ground_water sources, and information on other sources of supply that may be used to supplement the applied for water source proposed in the Application. (3-18-22)(___)

e. Information relative to good faith, delay, or speculative purposes of the applicant, Section 42-203A(5)(c), Idaho Code, shall be submitted as follows: (3-18-22)

iv. The applicant shall submit copies of deeds, leases, easements or applications for rights-of-way from federal or state agencies Evidence documenting a possessory interest in the lands necessary for all project facilities and the place of use-or if including copies of deeds and leases. In the instance of a project diverting water from or conveying water across land not in the Applicant's ownership, the Applicant must submit evidence documenting the Applicant has access or has contacted the landowner to initiate action to obtain the necessary interest, right-of-way, or other arrangement with the landowner prior to development of the permit. If such interest can be obtained by eminent domain proceedings, the applicant must show that appropriate actions are being taken the Applicant has authority to exercise eminent domain to obtain the interest. Applicants for hydropower uses shall also submit information required to demonstrate

()

v. For hydropower use, evidence demonstrating compliance with Sections 42-205 and 42-206, Idaho Code. (3-18-22)()

f. Information Relative to Financial Resources, Section 42-203A(5)(d), Idaho Code, shall be submitted as follows: (3-18-22)

<u>vii</u>. The applicant shall submit a current financial statement certified to show the accuracy of the information contained therein, or a financial commitment letter along with the financial statement of the lender or other evidence Evidence to show that it is reasonably probable that financing will be available to appropriate the water and apply it to the beneficial use proposed. (3-18-22)(

viii. The applicant shall submit pPlans and specifications along with and estimated construction costs for the project works. The plans shall be definite enough to allow for determination of project impacts and implications. (3-18-22)(

ix. If the Applicant is a governmental entity proposing to use taxing, bonding, or contracting authority to raise the funds needed to commence and pursue project construction, a plan demonstrating the taxing, bonding, or contracting authority will be exercised in accordance with the project construction schedule.

Formatted: Font: Not Bold

gx Information Relative to Conflict with the Local Public Interest, Section 42-203A(5)(e), Idaho Code, shall be submitted as follows: The applicant shall seek comment and shall submit all l_etters of comment requesting comment and any responding comment on the effects of the construction and operation of the proposed project construction and operation effects from the governing body of the city and/or_county and, or tribal reservation within which the point of diversion and place of use are located, the Idaho Department of Fish and Game, the Idaho Department of Fish and Game And Part (Fish and Ga

Section 000

Page 17

within which the proposed project is located, and from other <u>people or</u> entities <u>in the local area who may be affected</u> by the proposed water use, as determined by the Director. (3-18-22)(____)

xi. Design, construction, operation techniques, or mechanical equipment that will be employed to achieve efficiency in conveyance or use of water and to minimize waste. ()

xii. Evidence demonstrating compliance with the Idaho State Water Plan. (

hf. The following information Relative to the Public Interest Criteria For purposes of evaluating the criteria of Section 42-203C(2), Idaho Code, shall be submitted by an applicant seeking reallocation of trust water for a project which the Director determines will reduce the flow of the Snake River by more than two (2) acre feet per day. For filings proposing irrigation as a purpose of use, the additional information is required if more than two hundred (200) acres will be irrigated. The the Director may request any or all of additional information, including but not limited to the following information for any filing seeking the reallocation of trust water.: (3-18-22)(____)

i. A project design and estimate of cost of development shall be submitted. For applications appropriating more than twenty-five (25) cfs, or ten thousand (10,000) AF of storage, or generating more than five (5) megawatts, the information shall be prepared and submitted by a qualified engineer licensed under the provisions of Chapter 12, Title 54, Idaho Code, unless waived by the Director. The design shall be definite enough to reflect the project's impacts and implications as required in subsequent rules. (3-18-22)

ii. If the project proposes development for If the project proposes irrigation purposes, information shall be submitted on use, the crop rotation, including acreages acres under each crop type, for newly developed lands when newly developed. (3-18-22)(_____)

iiiii. Information shall be submitted concerning the <u>The</u> number and kinds of jobs that will be created or eliminated as a direct result of project development including both the <u>project</u> construction and operating phases of the project. If jobs are seasonal, <u>include</u> the estimated number of months per year of employment shall be submitted. (3-18-22)(

ivii. For applications or permits being reprocessed for an Application that proposes appropriating more than twenty-five (25) cfs, or more than ten thousand (10,000) AF af of storage, or generating more than five (5) megawatts of power, information shall be submitted concerning the changes to community services that will be required during the project construction and operation phases of the project including, but not limited to, changes to schools, roads, housing, public utilities, and public health and safety facilities, if any. (3-18-22)()

iv. Information shall be submitted concerning the The source of energy for diverting and using water for the project, the estimated instantaneous demand and total amount of energy that will be used, the efficiency of use, and energy conservation methods. (3-18-22)(___)

vi. Information shall be submitted concerning the <u>The</u> location, amount, and quality of return flow water, and any water conservation features of the proposed project.

vii. If the project proposes irrigation as a use; information shall be submitted concerning the kinship, if any, of the operator of the land to be irrigated by the project to the applicant; Applicant; the location and acreage of other irrigated lands owned, leased, or rented by the applicant; Applicant; the names, addresses and number of shares held by each shareholder if the applicant is a corporation, evidence of tax exempt status if a corporation is so claiming, a soil survey prepared in accordance with the U.S. Soil <u>Natural Resources</u> Conservation Service irrigated land classification system; and a schedule for bringing into production the project lands; the name, address, and number of shares held by each shareholder if the Applicant is a corporation; and evidence of tax-exempt status if the Applicant is a corporation so claiming. (3-18-22)(____)

vii. The availability, foreseeability, and cost of alternative energy sources to ameliorate the economic impact the proposed use will have on electric utility rates in the state of Idaho. ()

Section 000

Page 18

041. -- 044. (RESERVED)

045. EVALUATION CRITERIA (RULE 45).

01. Criteria for <u>Evaluating</u> All Applications to Appropriate Water. The Director will use the following criteria in evaluating whether an <u>applicationApplication</u> to appropriate <u>unappropriated water or trust</u> water should be approved, denied, approved for a smaller amount of water, or approved with conditions. (3-18-22)(____)

a. <u>Criteria for determining whether the proposed use will reduce the quantity Reduction</u> of water <u>available</u> under existing water rights (<u>injury</u>) <u>criteria</u>. A proposed use will be determined to reduce the quantity of water under an existing water right (<u>i.e., injure another water right</u>) if: (<u>3-18-22)(</u>)

i. The amount of water available under an existing water right will be reduced below the amount recorded <u>authorized</u> by permit, license, decree, or valid claim or the historical amount beneficially used by the water right holder <u>under of such recorded rights permit, license, decree, or valid claim</u>, whichever is less: (3-18-22)(______)

ii. The holder of an existing water right will be forced to an unreasonable effort or expense to divert his water for an existing water right. Protection of existing groundwater rights are subject to The reasonable pumping level provisions of Section 42-226, Idaho Code govern protection of existing ground water rights; or (3-18-22)(_______)

iii. The quality of the water available to the holder of an existing water right is would be made unusable for the purposes of the by an existing user's water right, and the water cannot could not be restored to usable quality without unreasonable effort or expense. (3-18-22)()

iv. An application that would otherwise be denied because of injury to another water right may be approved upon conditions which will that mitigate losses of water to the holder of for an existing water right, as determined by the Director.

 The provision not intended to require compensation or mitigation for loss of flow to holders of <u>If an</u> existing water right is subordinated hydropower rights or those from which trust water is reallocated to future beneficial uses which include the Application's proposed use, the existing subordinated water right cannot be injured. (<u>3 18 22)(___)</u>

b. Criteria for determining whether the <u>Sufficiency of water supply is insufficient for the proposed use criteria</u>. The water supply will be determined to be insufficient for the proposed use if water is not available for an adequate time interval in quantities sufficient to make the project economically feasible (direct benefits to applicant must exceed direct costs to applicant), unless there are noneconomic factors that justify application approval. In assessing such noneconomic factors, the Director will also consider the impact on other water rights if the project is abandoned during construction or after completion, the impact on public resource values, and the cost to local, state and federal governments of such an abandonment accomplish the proposed beneficial use.

c. Criteria for determining whether the application is made in good Good faith criteria. The criteria requiring that the Director evaluate evaluation of whether an application Application is made in good faith or whether it is made for delay or speculative purposes requires an analysis of the <u>Applicant's</u> intentions of the applicant with respect to the filing and diligent pursuit of application follow Application requirements and diligently pursue permit development. The judgment of another person's intent can only be based upon the substantive actions that encompass the proposed project. Speculation for the purpose of this rule is an intention to obtain a <u>water right</u> permit to appropriate water without the intention of applying the water to beneficial use with reasonable diligence. Speculation does not prevent an <u>applicant Applicant</u> from subsequently selling the <u>developed</u> project for a profit or from making a profit from the water. An application will be found to have <u>not</u> been made in good faith if: (3-18-22)(____)

i. The applicant shall have does not have legal access to the property necessary to construct and operate the proposed project, has the authority to exercise eminent domain authority to obtain such access, or in. In the instance of a project diverting water from or conveying water across land in state or federal ownership, has filed all

Section 000

Page 19

applications for a right-of-way. Approval of applications involving Desert Land Entry or Carey Act filings will not be issued until the United States Department of Interior, Bureau of Land Management has issued a notice classifying the lands suitable for entry; and not in the Applicant's ownership, there must be evidence that the Applicant intends to take action to obtain the necessary interest, right-of-way, or other arrangement with the landowner prior to permit development for the Director to find the Application is made in good faith. If such interest can be obtained by eminent domain proceedings, there must evidence that the Application is made in good faith; (3-18-22)(____)

ii. The applicant is <u>not</u> in the process of obtaining other permits, <u>licenses</u>, <u>and approvals</u> needed to construct and operate the project; <u>andor</u> (3-18-22)(_____)

iii. There are no obvious impediments that prevent the successful completion of the project. (3-18-22)(

d. Criteria for determining whether the applicant has sufficient friendly in the sufficient friendly (3-18-22) (3-18-22)

An applicant will be found to have sufficient financial resources upon: ()
 Upon a showing that it is reasonably probable that funding is or will be available for project construction or upon a financial commitment letter acceptable to the Director. This showing is required as described in Subsection 040.05.c. or at the time the hearing provided by Subsection 040.05.e. is conducted.; or (3-18-22)()

ii. A-If the Applicant is a governmental entity will be determined to have satisfied this requirement if it has with the taxing, bonding, or contracting authority necessary to raise the funds needed to commence and pursue project construction in accordance with the construction schedule.

e. <u>Criteria for determining whether the project conflicts with the local public interestLocal Public</u> <u>Interest criteria</u>. The Director will consider the following, along with any other factors he finds to be appropriate, in determining whether the project will conflict with the <u>local public interestLocal Public Interest</u>. <u>(3-18-22)()</u>

i. The effect the project will have on the economy of the local area affected by the proposed use as determined by the employment opportunities, both short and long term, revenue changes to various sectors of the economy, short and long term, and the stability of revenue and employment gains; (3-18-22)

ii. Whether the greatest possible benefit from the public water resources is achieved by considering the effect the project will have on the availability of water for alternative uses of water that might be made within a reasonable time.

iii. Although the Director has independent responsibility for the overall assessment and balancing of factors weighing on the Local Public Interest, the Director shall give due regard to expertise of other state and federal regulatory agencies charged with assessing individual issues identified in Subparagraphs 045.01.e.i. and ii., recognizing that it is into the primary job of the Department to protect the health and welfare of Idaho's citizens and visitors.

iv. The Director may condition approval of an Application on compliance with orders, rules, requirements, and authorizations issued or to be issued by state and federal regulatory agencies with jurisdiction over subject matter relevant to the Local Public Interest.

Section 000

)

Page 20

 iiiv.
 An application which the <u>The</u> Director <u>determines</u> will <u>deny</u> an <u>Application that</u> conflicts with the local public interest will be denied <u>Local Public Interest</u> unless the <u>Director determines that an over-riding state or national need exists for the project or that</u> the project can be approved with conditions to resolve the conflict with the local public interest.

 local public interest.
 (3-18-22)(___)

<u>f.</u> Conservation of water resources within the state of Idaho criteria. The Application will be determined to conflict with the conservations of water resources if: (____)

i. A diversion rate greater than 0.02 cfs per acre is proposed, but is not necessary for irrigation use; (

ii. Design, construction, operation techniques, or mechanical equipment will not be employed to achieve a water use efficiency consistent with contemporary engineering, industry, and regulatory standards; (

iii. A proposed storage facility will exceed a seepage rate of 0.2 feet per day. This criterion does not apply if the proposed storage facility will be used as an infiltration basin for ground water recharge, an excavated pond filled by intercepting ground water, or an impoundment for irrigation use not exceeding five (5) af of stored water per acre of irrigation; or ()

iv. The place of use of a ground water Application proposes primary irrigation use when it has appurtenant surface water rights for irrigation purposes or is entitled to distribution of surface water from a water delivery entity for irrigation purposes and the water delivery entity's distribution system is capable of delivering water to the Application place of use. ()

g. In the case where the place of use is outside the watershed or local area where the source of water originates, the project effect on the local economy or local area criteria. The Director will consider the extent of adverse effect on the local economy of the watershed or local area within which the source of water for the proposed use originates.

h, Compliance with the Idaho State Water Plan criteria. The Director will consider whether the proposed diversion and use of water complies with the Idaho State Water Plan, including plans developed for specific geographic areas. ()

02. Criteria for Evaluating Whether a Proposed Use of an Application for Reallocation of Trust Water in the Swan Falls Trust Water Area Will Cause a Significant Reduction under Section 42-203C(1), Idaho Code. Reference: Section 42-203C(1), Idaho Code and Subsection 025.02.b. For purposes of reallocating trust water made available by the Snake River water rights agreement, an application for permit or a permit being reprocessed. The Director will find an Application for Reallocation of Trust Water within the Swan Falls Trust Water Area will cause a significant reduction when the proposed use, individually or cumulatively with other existing uses and uses reasonably likely to exist within twelve months of the proposed use, would significantly reduce the amount of Trust Water available to the user for hydropower generation purposes under a Water Right Held in Trust. The Director will presume an Application of Reallocation of Trust Water within the Swan Falls Trust Water Area willbe presumed to not cause a significant reduction if the Director determines that it complies with the Application meets both the individual and cumulative tests for evaluating significant reduction as prescribed-ovided in Subsections Paragraphs 045.02.a. and 045.02.b. (3-18-22)(

a. Individual test for evaluating significant reduction. A proposed use will be presumed to not cause a significant reduction if when fully developed and its impact is fully felt, the use will individually reduce the flow of the Snake River measured at Murphy Gauge by not more than two (2) acre-feet per day. An <u>The Director will presume</u>

i. A proposed use, when fully developed and its impact fully felt, that individually does not reduce the flow of the Snake River at the Murphy Gage by more than two (2) af per day does not cause a significant reduction;

An irrigation project of two hundred (200) acres or less located anywhere in the Snake River Basin

Section 000

Page 21

MWeaver 11012022

Formatted: Font: Bold

above Murphy Gauge proposing to use trust water is presumed to diverting from a source other than the Snake River or springs directly tributary to the Snake River located in the Swan Falls Trust Water Area will not reduce the flow at Murphy-Gauge Gage by more than two (2)-acre-feet af per day and does not cause a significant reduction. The However, this presumption of this section is not applicable to applications or permits to be reprocessed an Application which the Director determines to be part of a larger development. (3-18-22)(___)

iii. Domestic, commercial, municipal, and industrial uses do not cause a significant reduction; and

iv. An irrigation project diverting water directly from the Snake River or springs directly tributary to the Snake River in the Swan Falls Trust Water Area does cause a significant reduction. (

b. Cumulative test for evaluating significant reduction. A The Director will presume a proposed use will be presumed to not cause a significant reduction, meets the cumulative test if the use, when fully developed and its impact is fully felt-and when considered cumulatively with other existing uses and other uses reasonably likely to exist within twelve (12) months of the proposed use, will not deplete the flow of Snake River measured at Murphy Gauge Gage by more than: (3-18-22)(___)

i. Forty thousand (40,000) acree feet af per calendar year when considered with all other uses approved for development of trust water Trust Water during that calendar year; (3-18-22)(___)

ii. Forty thousand (40,000)-acre-feet af per calendar year using a four (4) year moving average when considered with all other uses approved for development of trust water Trust Water during that four (4) year period; and (3-18-22)(

iii. Twenty thousand (20,000) acre-feet <u>af</u> per calendar year from filings approved for <u>reallocation</u> <u>Reallocation</u> of <u>trust water</u> <u>Trust Water</u> which meet the criteria of <u>Subsection Paragraph</u> 045.02.a. (3-18-22)(______)

c. The Director will determine on a case by case basis from available information whether a permit to be reprocessed or an application for trust water which exceeds the flow depletion limits of Subsection 045.02, or one which meets the flow depletion limits but has been protested, will The presumptions in Section 02, Paragraph 045.02.a. and Paragraph 045.02.b. may be rebutted by the protestant, for a protested application, as outlined in Paragraph 040.03.c. and by the Applicant, for an unprotested application. In rebutting the presumptions that an Application does not cause a significant reduction. In making this determination, the Director will may consider: (3-18-22)(

i. The amount of the reduction in hydropower generation that the proposed use will cause individually and cumulatively with other uses expected to be developed within twelve (12) months of the proposed use as compared to the existing hydropower generation output of the affected facility or facilities. (3-18-22)

ii. The relative importance of the affected hydropower facility or facilities to other sources of electrical power generation available to the holder of the facility or facilities. (3-18-22)

iii. The timing of the reduction in hydropower generation both on an annual basis and on a long-term basis considering the lag time between the beginning of diversion by the proposed use and the resulting reduction in hydropower generation. (3-18-22)

iv. The effect of the reduction in hydropower generation on the unit cost of hydropower from the facility or facilities and the average cost of electrical power offered by the <u>facility</u> holder of the facility. (3-18-22)(

v. The terms of contracts, mortgages, or regulatory permits and licenses which that require the hydropower generation facility holder of the hydropower generation facility to retain the capability to produce hydroelectric power at a specific level. (3-18-22)()

d. Other provisions of these rules not withstanding, applications or permits to be reprocessed proposing a direct diversion of water for irrigation purposes from the Snake River between Milner Dam and Swan Falls Dam or

Section 000

Page 22

from	tributary	enringe	in this	reach are	presumed to cause	a significant reduction	(3	18	2-2'	2)
HOIH	ti ioutai y	opringo	III tille	reach are	presumed to eause	a significant reduction.		-	-+++		-

Other provisions of these rules not withstanding, applications or permits to be reprocessed for DCMI purposes are presumed to not cause a significant reduction. (3-18-22)

03. Criteria for Evaluating-Whether an Application for Reallocation of Trust Water in the Swan Falls Trust Water Area is in the Public Interest under Section 42-203C(2), Idaho Code. If the Director determines that a proposed use of trust water held by the state pursuant to Section 42-203B(5), Idaho Code, an Application for Reallocation of Trust Water within the Swan Falls Trust Water Area will cause a significant reduction, the Director will consider the criteria of Section 42-203C(2), Idaho Code, before acting on approving or denying the application or permit being reprocessed Application. The Director shall consider and balance the relative benefits and detriments for each factor required to be weighed under Section 42-203C(2), Idaho Code, to determine whether a proposed reduction of the amount of water available for power production serves the greater public interest. The Director shall evaluate whether the proposed use sought in the permit being reprocessed or the application will provide the greater benefit to the people of the state of Idaho when balanced against other uses for the same water resource. The Director will presume an Application is in the Public Interest if it proposes a use consistent with Paragraph 045.03.f. The Director will presume an Application is not in the Public Interest if it proposes a use consistent with Paragraph 045.03.g. In evaluating the public interest Public Interest criteria, the no single Public Interest criterion will be entitled to greater weight than any other Public Interest criterion. When evaluating the Public Interest criteria, the Director will use the following guidelines consider: (3-18-22)(

The Director will consider the potential benefits, both direct and indirect, and that the proposed use я. would provide to the state and local economy. The economic appraisal shall evaluation will be based upon generally accepted economic analysis procedures which uniformly evaluate the following factors within the state of Idaho and the county or counties directly affected by the project: (3-18-22)(______

)

i. Direct project benefits. (3-18-22)

Indirect benefits including net revenues to the processing, transportation, supply, service, and ii. government sectors of the economy. (3-18-22)

Direct project costs, to include the opportunity cost of previous land use. (3 - 18 - 22)iii

Indirect project costs, including verifiable costs to government in net lost revenue and increased ivii. regulation costs, verifiable reductions in net revenue resulting from losses to other existing instream uses, and the increased cost of replacing reduced hydropower generation from unsubordinated hydropower generating facilities. (3-18-22)

h. The Director will consider the impact the economic impact the proposed use would have upon the electric utility rates in the state of Idaho, and the availability, foreseeability, and cost of alternative energy sources to ameliorate such impact. These evaluations will include the following considerations: (3-18-22)(_

Projections of electrical supply and demand for Idaho and the Pacific Northwest made by the Bonneville Power Administration and the Northwest Power Planning Council and information available from the Idaho Public Utilities Commission or from the electric utility from whose water right trust water Trust Water is being reallocated.

(3-18-22)(

ii. The long-term reliability of the substitute source and the cost of alternatives including the resulting impact on electrical rates. (3-18-22)

The Director will consider whether Whether the proposed use will promote the family farming c. tradition in the state of Idaho. For purposes of this evaluation, the Director will use the following factors. (3-18-22)

If presume the Application promotes the family farming tradition if the total land to be irrigated by

Section 000

Page 23

MWeaver 11012022

Formatted

Formatted

the applicant <u>Applicant</u>, including currently owned and leased irrigated land and land proposed to be irrigated in the application<u>Application</u> and other <u>applications <u>Applications</u> and permits of the <u>applicant <u>Applicant</u></u>, do not exceed nine hundred sixty (960) acres, the <u>application will be presumed to promote the family farming tradition.(3-18-22)</u></u>

e. _____For an Application proposing to divert water within the service area of a water delivery organization or to divert water through infrastructure shared by otherwise independent farming operations, the Director will evaluate this presumption on an individual basis within the relevant service area or place of use. This presumption may be rebutted by the protestant, for a protested application, as outlined in Paragraph 040.03.c. and by the Applicant, for an unprotested Application. If the requirement of Subsection 045.03.c.i. is presumption above does not met apply, the Director will consider the extent whether the applicant conforms to proposed use has the following characteristics: (3-18-22)(____)

i. The farming operation developed or expanded as a result of the application Application is operated by the applicant Applicant or a member of his the Applicant's family (spouse, parents or grandparents, lineal descendants, including those that are adopted, lineal descendants of parents: and spouse of lineal descendants); (3-18-22)(____)

ii. In the event the application Application is filed in the name of a partnership, one or more of the partners shall operates the farming operation; and (3-18-22)(____)

iii. If the application<u>Application</u> is in the name of a corporation, the number of stockholders does not exceed fifteen (15) persons, and one or more of the stockholders operates the farming operation unless the application<u>Application</u> is submitted filed by an irrigation district, drainage district, canal company or other-water entity authorized to appropriate water for landowners within the district or for stockholders of the company all of whom shall meet satisfy the family farming criteria presumption in Paragraph 045.03.c. (3-18-22)(____)

 fd.
 The Director Whether the proposed project will-consider the promotion of promote full economic and multiple use development of the water resources of the state of Idaho. In this regard, the extent to which the project proposed complies with the following factors will be considered:
 (3-18-22)(___)

i. Promotesing and conformsing with the adopted Idaho State Water Plan; (3-18-22)()

ii. Providesing for coordination of proposed and existing uses of water to maximize the beneficial use of available water supplies; (3-18-22)(____)

iii. Utilizesing technology economically available to enhance water and energy use efficiency; (3-18-

 iv.
 Providesing multiple uses of the water, including multipurpose storage;
 (3-18-22)(

 v.
 Allowsing opportunity for reuse of return flows;
 (3-18-22)(

vi. Preservesing or enhancesing water quality, fish, wildlife, recreation, and aesthetic values; or (3-18-22)(____)

vii. Providesing supplemental water supplies for existing uses with inadequate supplies.(3-18-22)(____)

gc. The Director will consider wWhether a proposed use, which includes irrigation, development will conform to a staged development policy of up to twenty thousand (20,000) acres per year or eighty thousand (80,000) acres in any four (4) year period in the Snake River drainage above Murphy Gauge. In applying this these criteria, the Director will consider the following: (3-18-22)(___)

i. For purposes of Paragraph 045.03.e., "Above above the Murphy gGauge" means the reach of the Snake River and between Milner Dam and the Murphy Gage, as well as any of its surface or ground water-tributaries upstream from Murphy gauge which gauge is located on the Snake River approximately four (4) miles downstream from Swan Falls Dam from which trust water is to be reallocated tributary to that reach of the Snake River;

Section 000

22)(

Page 24

(3-18-22)()

ii. Twenty thousand (20,000) acres per year or eighty thousand (80,000) acres per four (4) year period is a four (4) year moving average of Twenty twenty thousand (20,000) acres/per year of permits issued during a calendar year for irrigation development. If permits for development of less than twenty-thousand (20,000) acres are issued in a year, additional development in excess of twenty-thousand (20,000) acres can be permitted in succeeding years. Likewise, if more than twenty thousand (20,000) acres is permitted in one year (recognizing that a single large project could exceed twenty thousand (20,000) acres) the permitted development in succeeding years must be correspondingly less to maintain no greater than a twenty thousand (20,000) acres/per year average for any four (4) year period; (3-18-22)()

iii. The criteria of <u>Subsection Paragraph</u> 045.03.<u>ge</u>. applies to multiple-use projects with irrigation as a principal <u>purpose use</u>. Projects <u>for</u> which <u>use</u> irrigation<u>as is</u> only an incidental <u>purpose use</u>, such as the land treatment of waste, <u>shall are not be</u> included within this policy; and <u>(3-18-22)()</u>

iv. An application The Director may approve an Application determined by the Director to be otherwise approvable but found to exceed the acreage limitations of Paragraph 045.03.e., when considered with other applications Applications approved for development, may be approved with conditions providing for prescribing the construction of project works and beneficial use of water to be commenced in a future year. (3-18-22)(____)

h. No single public interest criterion will be entitled to greater weight than any other public interest criterion. (3-18-22)

if. Until such time as the studies prescribed in Policy 32 I of the State Water Plan are completed and accepted by the Idaho Water Resource Board, applications and permits reprocessed which propose to divert water to The Director will presume an Application is in the Public Interest if it proposes: (____)

i. To store surface storage water from the Snake River and surface tributaries upstream from Murphy Gauging Station shall be presumed to satisfy the public interest criteria of Section 42-203C(2), Idaho Code. Applications or reprocessed permits which are approved prior to completion of the studies, will not be subject to additional reprocessing.(3-18-22)

j. Applications for permit for trust water sources filed prior to July 1, 1985, for projects for which diversion and beneficial use was complete prior to October 1, 1984, are presumed to satisfy the public interest criteria of Section 42-203C(2), Idaho Code.(3-18-22) <u>Gage consistent with the Idaho State Water Plan;</u>

ii. A state of Idaho-sponsored ground water recharge project that is consistent with the Idaho State Water Plan; or (____)

iii. Domestic, commercial, municipal, or industrial use that does not have a maximum consumptive use of more than two af per day.

iv. The presumptions outlined in Subparagraphs 045.03.g.i. through iii. may be rebutted by the protestant, for a protested application, as outlined in Paragraph 040.03.c. and by the Applicant, for an unprotested application. In rebutting these presumptions, the Director may consider the criteria in Paragraphs 045.03.a. through

kg. Applications or permits to be reprocessed proposing a direct diversion of The Director will presume an Application is not in the Public Interest if it proposes an irrigation project diverting water for irrigation purposes directly from the Snake River-between Milner Dam and Swan Falls Dam or from tributary springs directly tributary to the Snake River in this reach are the Swan Falls Trust Water Areapresumed not to be in the public interest as defined by Section 42-203C, Idaho Code. Such proposals, are presumed to prevent the full economic and multiple use of water

Section 000

Page 25

in the Snake River Basin and to adversely affect hydropower availability and electrical energy rates in the state of Idaho. This presumption may be rebutted by the protestant, for a protested application, as outlined in Paragraph 040.03.c. and by the Applicant, for an unprotested application. In rebutting this presumption, the Director may consider the criteria in Paragraphs 045.03.a. through e. (3-18-22)(___)

I. Proposed DCMI uses which individually do not have a maximum consumptive use of more than two acre-feet/day are presumed to meet the public interest criteria of Section 42-203C(2), Idaho Code, unless protested.(3-18-22)

046. -- 049. (RESERVED)

050. CONDITIONS OF APPROVAL (RULE 50).

01. Issuance of Permits with Conditions. The Director may issue permits <u>a Permit</u> with conditions to insure ensure compliance with the provisions of: ()

a. <u>Title 42, Chapter 2, Title 42, Idaho Code, and other statutory and regulatory duties</u> , the public Formatted: Font: Bold	
interest, and specifically to meet: ())
b. Efficient administration of water rights by priority dates; () Formatted: Font: Bold	
c. the The criteria of Section 42-203A, Idaho Code;	
d. and to meet the requirements The Idaho State Water Plan as required by Section 42-1734B(4), Idaho Formatted: Font: Bold	
<u>Code; ()</u>	
e. Requirements of Section 42-203C, Idaho Code, to the fullest extent possible including conditions Formatted: Font: Bold	
to promote efficient use and conservation of energy and water; or ()	
f. The intent of agreements entered into by and between the state of Idaho and holders of water rights Formatted: Font: Bold	J
for power purposes and the state of Idaho's obligation to continually review the Reallocation of Trust Water consistent	
with Section 42-203, Idaho Code. (3-18-22)()	
02. Requirements to Mitigate Impact of Flow Depletion. Permits to be reprocessed or applications	
approved to appropriate water from the main stem of the Snake River between Milner and Murphy gauging station	
for diversion to off stream storage during the period November I to March 3I shall include requirements to mitigate,	

03. Applications and Existing Permits That Are Junior and Subordinate. Applications and existing permits approved for hydropower generation shall be junior and subordinate to all rights to the use of water, other than hydropower, within the state of Idaho that are initiated later in time than the priority of the application or existing hydropower permit. A subordinated permit shall not give rise to any right or claim against future rights to the use of water, other than hydropower, within the state of Idaho initiated later in time than the priority of the application or existing hydropower permit. A permit issued for hydropower purposes shall contain a term condition on the hydropower use in accordance with Section 42-203B(6), Idaho Code. (3-18-22)

in accordance with the State Water Plan, the impact of flow depletions on downstream generation of hydropower.

 Other
 Permanent Flow Measuring Device Requirement. Applications approved for on-stream storage reservoirs will, unless specifically waived by the Director, require permanent flow measuring devices both upstream and downstream from the reservoir.

 (3-18-22)

O5. Well Spacing and Well Construction Requirements. Applications approved for diversion of groundwater may include conditions requiring well spacing and well construction requirements.
 (3-18-22)

- 06. Reprocessed Permits. Permits reprocessed pursuant to Section 42-203D, Idaho Code, may be

Section 000

Page 26

MWeaver 11012022

(3-18-22)

cancelled, modified or conditioned by the Director to make the permit comply in every way with any permit that would be issued for the same purpose based upon a new application processed under these rules. (3-18-22)

072. Voiding Approval of Permit. Permits may be conditioned to authorize the Director to void the approval of the <u>permit Permit if he the Director</u> determines that the <u>applicant submitted</u> false or misleading information on the <u>application Application</u> or supporting documents. (3-18-22)(___)

08. Retention of Jurisdiction. The Director may condition permits to retain jurisdiction to insure compliance with the design, construction and operation provisions of the permit. (3-18-22)

O9. Insuring Minimum Stream Flows and Prior Rights. The Director may condition permits to insure
that established minimum stream flows and prior rights including prior rights reserved by federal law are not injured.
 (3-18-22)

 10.
 Insuring Compliance with Water Quality Standards. The Director may condition permits to insure compliance with Idaho's water quality standards.
 (3-18-22)

11. Insuring Assignment of Interest. The Director may condition a permit issued for trust water to require that any amendment (Section 42-211, Idaho Code), transfer (Section 42-222, Idaho Code), or assignment of interest in the permit by any method whatsoever shall not result in the project failing to meet the public interest eriteria of Section 42-203C, Idaho Code except, however, lenders obtaining title to the project through default will have a reasonable period of time, as determined by the Director, to meet such criteria or to convey the project to a person or entity that does meet the criteria. (3-18-22)

051. -- 054. (RESERVED)

055. MORATORIUM (RULE 55).

01. Applications for Permit or Undeveloped Permits. (3-18-22)(____)

a. The Director may cease to approve applications for permit action on Applications or stay further development of Permits for which the permit holder has not submitted proof of beneficial use in a designated geographical area upon finding a need to:
(3-18-22)(

i. Protect existing water rights; (3-18-22)

ii. Insure Ensure compliance with the provisions of Chapter 2, Title 42, Idaho Code; and or(3-18-22)(

iii. Prevent reduction of flows below a minimum stream flow which has been established by the Director or held by the board Board pursuant to applicable law.

i. <u>Summary</u>Order served by certified mail upon the then existing affected-<u>applicants_Applicant or</u> permit holder; and______

____(<u>3-18-22)(</u>____

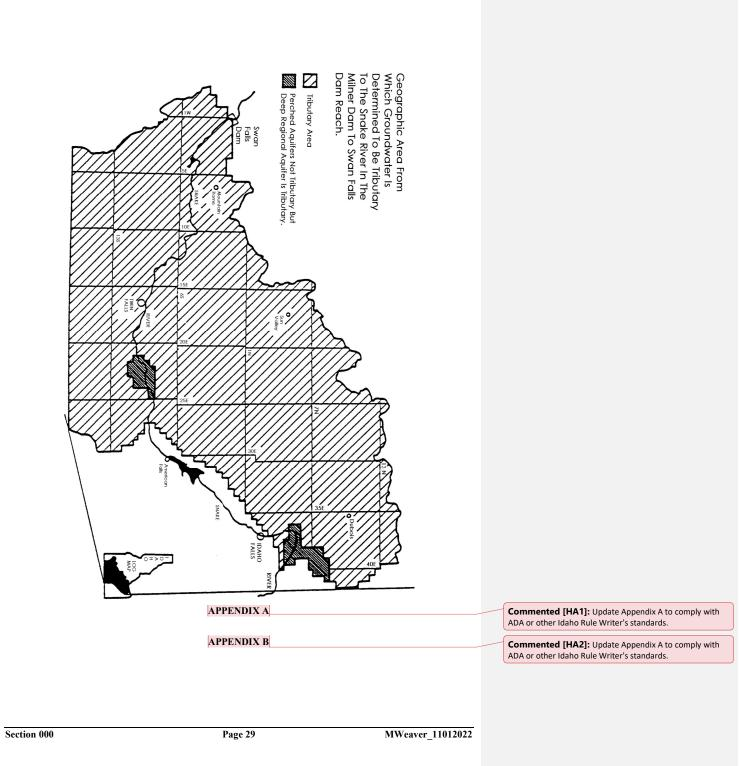
Publication of the order for three (3) consecutive weeks in a newspaper-or newspapers of general circulation in the area affected.
 (3-18-22)(___)

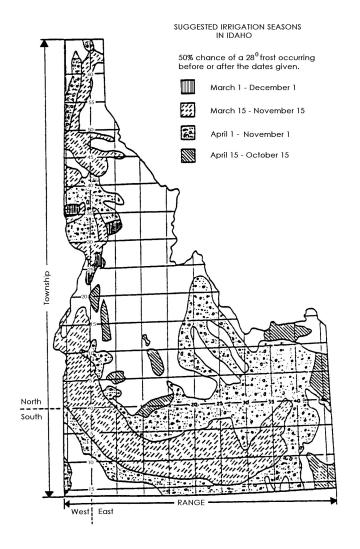
Section 000

)

Page 27

c. The order of the Director's action to stay further development of a Permit will require a permit holder to file, within sixty (60) days of order issuance, either;	Formatted: Font: Bold
i. Proof of beneficial use for the extent of diversion and beneficial use accomplished prior to issuance	
of the order; or ()	
ii. A response with supporting information demonstrating the permit holder made a substantial investment, prior to receipt of the order, in facilities to divert and beneficially use water under the Permit that merits the granting of additional time to complete all or part of the project.	
iii. Failure to submit proof of beneficial use or a response will result in suspension of further development on the entirety of the Permit.	
ed. Objections to the Director's action shall will be considered under the department's adopted IDAPA 37.01.01, "Rules of Procedure of the Idaho Department of Water Resources" and applicable law. (3-18-22)	
<u>- 02. Permits. (3-18-22)</u>	
a. To the extent a permit has not been developed, the Director may cancel, or modify permits for which proof of beneficial use has not been submitted in a designated geographical area as an extension of Subsection 055.01. (3-18-22)	
b. Notice of the Director's action to cancel or modify permits shall be by: (3-18-22)	
i. Summary Order served by certified mail upon the affected permit holders in the designated area. (3-18-22)	
ii. Publication of the order for three (3) consecutive weeks in a newspaper or newspapers of general circulation in the area. (3-18-22)	
c. Objections to the Director's action shall be considered under the department's adopted Rules of Procedure and applicable law. (3-18-22)	
056 999. (RESERVED)	



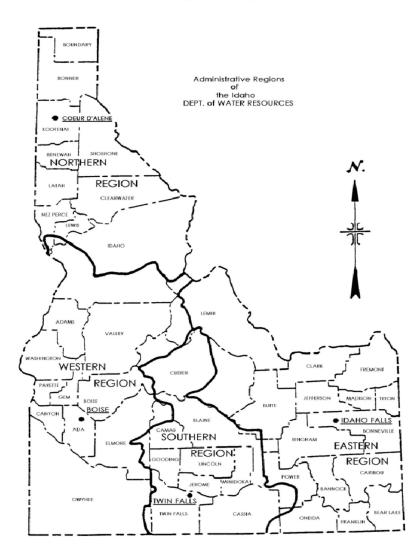


Section 000

1

Page 30

APPENDIX C



Commented [HA3]: Delete Appendix C map.

Section 000

Page 31