#### BEFORE THE DEPARTMENT OF WATER RESOURCES

#### OF THE STATE OF IDAHO

IN THE MATTER OF DISTRIBUTION OF WATER ) TO VARIOUS WATER RIGHTS HELD BY OR FOR ) THE BENEFIT OF A&B IRRIGATION DISTRICT, ) AMERICAN FALLS RESERVOIR DISTRICT #2, ) BURLEY IRRIGATION DISTRICT, MILNER ) IRRIGATION DISTRICT, MINIDOKA IRRIGATION ) DISTRICT, NORTH SIDE CANAL COMPANY, ) AND TWIN FALLS CANAL COMPANY )

SECOND AMENDED FINAL ORDER REGARDING METHODOLOGY FOR DETERMINING MATERIAL INJURY TO REASONABLE IN-SEASON DEMAND AND REASONABLE CARRYOVER

This Second Amended Final Order Regarding Methodology for Determining Injury to Reasonable In-Season Demand and Reasonable Carryover corrects an omission in the June 16, 2010 Amended Methodology Order that limits mitigation to storage water. This order recognizes that other activities by junior water right holders may also provide mitigation benefits to senior water right holders. This order supersedes the June 16, 2010 Amended Methodology Order.

#### FINDINGS OF FACT

#### I. Procedural Background

1. On September 5, 2008, the Director of the Idaho Department of Water Resources ("Director" or "Department") issued a final order in this matter ("2008 Final Order"), in which he ruled on all issues raised at hearing, with the exception of stating his methodology for determining material injury to the Surface Water Coalition's ("SWC") reasonable in-season demand ("RISD") and reasonable carryover. R. Vol. 37 at 7386.<sup>1</sup>

<sup>&</sup>lt;sup>1</sup> For purpose of convenience, all citations in this Final Order are to material that was admitted during the hearing and is part of the final agency record on appeal, which was lodged with the Fifth Judicial District Court on February 6, 2009.

2. On July 24, 2009, the Honorable John M. Melanson issued his *Order on Judicial Review*, which found that the Director's decision to bifurcate his orders was unlawful under the IDAPA. *Order on Judicial Review* at 32. The court remanded this issue "for further proceedings consistent with this decision." *Id.* at 33. Petitions for rehearing were filed by the City of Pocatello ("Pocatello") and the Idaho Ground Water Appropriators, Inc., North Snake Ground Water District, and Magic Valley Ground Water District (collectively referred to herein as the "IGWA"). At times, this order will refer to IGWA and Pocatello collectively as "ground water users" or "GWU."

3. On March 4, 2010, the court issued its Order Staying Decision on Petition for Rehearing Pending Issuance of Revised Final Order. The order was issued pursuant to Idaho Appellate Rule 13(b)(14) and tasked the Director to issue a final order determining material injury to RISD and reasonable carryover by March 31, 2010. On March 29, 2010, the court extended the deadline to April 7, 2010. Order Granting Unopposed Motion for Extension of Time to File Order on Remand.

4. On April 7, 2010, the Director issued his Final Order. Petitions for reconsideration were filed by the parties. Because the hearing record did not contain 2008 data, the Director set a hearing for the parties to contest and rebut the Director's use of 2008 data. Hearing occurred on May 24, 2010.

5. The purpose of this amended Final Order is to set forth the Director's methodology for determining material injury to RISD and reasonable carryover to members of the SWC. The amended Final Order is issued in response to the petitions for reconsideration and hearing on 2008 data. Issued contemporaneously with the Final Order is the Director's order on reconsideration. The purpose of issuing the amended Final Order is to provide the parties with a single, cohesive document by which the Director will quantify material injury in terms of reasonable in-season demand and reasonable carryover. The amended Final Order supersedes the Final Order issued April 7, 2010.

# II. Methodology for Determining Material Injury to Reasonable In-Season Demand

## A. Background to Reasonable In-Season Demand

6. The May 2, 2005 Amended Order ("May 2005 Order") and its progeny used the concept of a minimum full supply to quantify the amount of water members of the SWC needed during an irrigation season to ensure a reasonable supply. The minimum full supply was established by reviewing diversion records over a fifteen-year period (1990-2004), and selecting a single year with the smallest annual diversion amount that had full headgate deliveries absent the lease of any storage water. R. Vol. 37 at 7065. The year that best fit these criteria was 1995. *Id.* at 7066.

7. The May 2005 Order and its progeny were the subject of a fourteen-day hearing before hearing officer Gerald F. Schroeder ("Hearing Officer"). During the hearing, the Department presented its use of the minimum full supply analysis for determining material injury to in-season diversions. The parties presented competing proposals that were based on a water budget method. R. Vol. 37 at 7096.

8. In the Hearing Officer's April 29, 2008 *Opinion Constituting Findings of Fact, Conclusions of Law and Recommendation* ("Recommended Order"), he stated he could not reconcile the water budget methods advanced by the parties. R. Vol. 37 at 7096-97. The Hearing Officer stated that "the Department must modify the minimum full supply analysis as a method of establishing a baseline of predicted water need for projecting material injury." R. Vol. 37 at 7098. Reasons for modifying the Director's method were as follows:

Predictions of need should be based on an average year of need, subject to adjustment up or down depending upon the particular water conditions for the irrigation season. This is the initial concept behind the minimum full supply. The development of an acceptable baseline subject to adjustment for changing conditions retains the value of having senior rights while providing some level of protection against unnecessary curtailment. The concept is good, but the minimum full supply identified by the Director has no defenders from the parties. A brief summary of objections to the Director's minimum full supply can be stated:

a. It is based on a wet year. To get to an average moisture year an adjustment would be necessary to determine how much greater the minimum full supply would be if the weather equated to an average year when an adequate amount of water was delivered.

b. It is based on a decade old year that does not reflect current efficiencies such as the increased use of sprinkler irrigation and computer monitoring or changes in the amount of land irrigated.

c. It has an emphasis on supply rather than need. That is the amount of water that provided full headgate deliveries. Those may or may not have been needed in that wet year.

R. Vol. 37 at 7096.

9. For purposes of future administration, the Hearing Officer provided the following guidance:

a. To the extent 1995 is utilized it should be adjusted to determine how much the need for irrigation water was depressed by the well-above average precipitation and how much less loss from evaporation there would have been from depressed temperatures compared to a normal temperature year. This would result in an increase in the baseline utilized by the Director. The objection that arriving at a baseline by using the amount delivered in a specific year emphasized supply rather than need is worthy of consideration. However, the evidence does not establish waste in the use of water in 1995. Absent evidence of waste it is appropriate to assume that the water was applied to a beneficial use.

**b.** If there have been significant cropping changes resulting in either greater or less need for water, those should be factored. This is an area of caution. Cropping decisions are matters for the irrigators acting within their water rights. Those decisions should be driven by the market. The fact that a particular crop may take less water does not dictate that it be planted.

c. Changes in facilities, diversion, conveyance, and irrigation practices from earlier years should be considered, e.g. the extent to which conversions to sprinklers have affected water use over time. This again must be considered with caution to avoid rewriting a water right through the process of determining a baseline water need for predictions of material injury. There may be legitimate reasons to revert to gravity flow in the future or change other practices.

**d.** Analysis of soil conditions to determine how water is retained or lost is a factor. Soil may hold water to be used by crops in the future. The fact that water may be applied to the ground when there are no plants growing does not mean the water is wasted. That depends on the nature of the soil and the amount of soil. Some soil retains water well, other does not. This affects the timing and extent of water delivery.

e. Non-irrigated acres should not be considered in determining the irrigation supply necessary for SWC members. IGWA has established that at least 6,600 acres claimed by TFCC in its district are not irrigated. Similar information was submitted concerning the Minidoka Irrigation District, indicating that the claimed acreage of 75,152 includes 5,008 acres not irrigated and Burley Irrigation District has some 2,907 acres of the 47,622 acres claimed not irrigated. These amounts may, of course, change as acreage is removed from irrigation or possibly added back.

**f.** Calculation of a water budget should be based on acres, not shares. The allocation of water within a district is a matter of internal management, but the calculation of a water budget in determining if there will be curtailment should be based on acres not shares.

**g. Full headgate delivery for Twin Falls Canal Company should be calculated at 5/8 inch instead of 3/4 inch.** The former Director accepted Twin Falls Canal Company's response that 3/4 inch constituted full headgate delivery, and TFCC continued to assert that position at hearing. This is contradicted by the internal memoranda and information given to the shareholders in the irrigation district. It is contrary to a prior judicial determination. It is inconsistent with some of the structural facilities and exceeds similar SWC members with no defined reason. Any conclusions based on full headgate delivery should utilize 5/8 inch.<sup>2</sup>

R. Vol. 37 at 7099-7100 (emphasis in original).

10. According to the Hearing Officer, "it is time for the Department to move to further analysis to meet the goal of the minimum full supply but with the benefit of the extended information and analysis offered by the parties and available to its own staff." R. Vol. 37 at 7098. In the 2008 Final Order, the Director recognized the Hearing Officer's recommendations and stated the Director's intention of adjusting his future analysis for determining material injury to RISD and reasonable carryover. R. Vol. 39 at 7386.

11. The methodology for determining material injury to RISD and reasonable carryover should be based on updated data, the best available science, analytical methods, and the Director's professional judgment as manager of the state's water resources. In the future, climate may vary and conditions may change; therefore, the methodology may need to be adjusted to take into account a different baseline year or baseline years.

# **B.** Brief Overview of the Methodology for Determining Material Injury to the SWC's Reasonable In-Season Demand and Reasonable Carryover

12. In-season demand shortfalls will be computed by taking the difference between the RISD and forecast supply ("FS"). Initially RISD will be equal to the historic demands associated with a baseline year or years ("BLY") as selected by the Director, but will be corrected during the season to account for variations in climate and water supply between the BLY and actual conditions. By selecting a BLY to establish RISD prior to the irrigation season, the Director declines to adopt the water balance method of estimating pre-irrigation season RISD

<sup>&</sup>lt;sup>2</sup> This recommendation was accepted by former Director Tuthill in his Final Order. R. Vol. 39 at 7392. In his July 24, 2009 *Order on Judicial Review*, Judge Melanson found that the Director exceeded his authority in making this determination. *Order on Judicial Review* at 31. The court based its decision on the filing of the *Director's Report* in the Snake River Basin Adjudication, which "recommend[ed] ¾ of an inch per acre." *Id.* at 31. In its *Opening Brief on Rehearing*, IGWA asked the court to "clarify that the Director has the authority to determine that in times of shortage Twin Falls Canal Company may not be entitled to its full decreed (or recommended amount)[.]" This issue has been stayed and held in abeyance until after the Director issues his final order regarding his methodology for determining material injury to RISD and reasonable carryover. *Order Staying Decision on Petition for Rehearing Pending Issuance of Revised Final Order* at 3.

proposed by the parties (based on historic crop water need adjusted for estimated project efficiencies and other facts). The reasoning for using a BLY instead of a water balance method is explained later in the findings of fact.

13. In-season demand shortfall is computed using the following equation:

• In-Season Demand Shortfall = RISD – FS

14. Reasonable carryover shortfall will be computed by taking the difference between reasonable carryover and actual carryover, where reasonable carryover is defined as the difference between a baseline year demand and projected typical dry year supply.

• Reasonable Carryover Shortfall = Actual Carryover – Reasonable Carryover

15. The concepts underlying the selection of the BLY, determination of in-season demand shortfall, and reasonable carryover shortfall will be discussed in detail below.

# C. Reasonable In-Season Demand

# i. Considerations for the Selection of a Baseline Year

16. A BLY is a year or average of years that represents demands and supplies that can be used as a benchmark to predict need in the current year of irrigation at the start of the irrigation season. The purpose in predicting need is to project an upper limit of material injury at the start of the season.

17. A BLY is selected by analyzing three factors: (1) climate; (2) available water supply; and (3) irrigation practices. R. Vol. 37 at 7098. To capture current irrigation practices, identification of a BLY is limited to years subsequent to 1999. *Id.* at 7096.

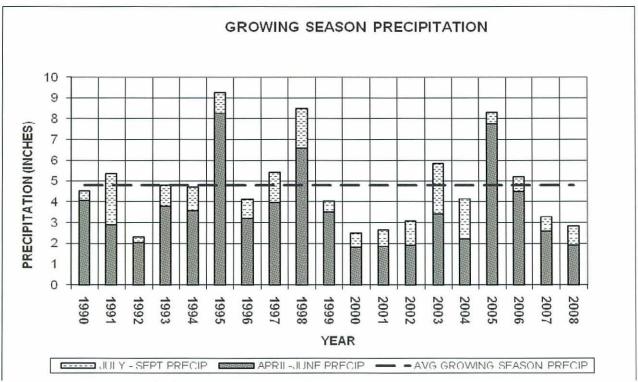
18. The historic diversion volumes from the BLY, along with the predicted supply forecast at the start of the irrigation season, are used to predict the initial in-season demand shortfall, where demand shortfall is the difference between the BLY demand ("BD") and the FS. Demand shortfall increases in magnitude as the difference between BD and FS increases. Demand shortfall increases with increases in BD, decreases in FS, or both. Assuming constant irrigation practices, crop distributions, and total irrigated acres, demand for irrigation water typically increases in years of higher temperature, higher evapotranspiration ("ET"), and lower precipitation. If water demand data is averaged for several years and these averages are used to predict demand shortfall at the start of the season, in a high water demand year, these averages may often underpredict the demand shortfall. In a high water demand year, underprediction of demand shortfall might be acceptable if the junior priority ground water right holders and the senior priority surface water right holders shared equally in the risk of water shortages. Equality in sharing the risk will not adequately protect the senior priority surface water right holder from injury. The incurrence of actual demand shortfalls by a senior surface water right holder resulting from pre-irrigation season predictions based on average data unreasonably shifts the

risk of shortage to the senior surface water right holder. Therefore, a BLY should represent a year(s) of above average diversions, and should avoid years of below average diversions. An above average diversion year(s) selected as the BLY should also represent a year(s) of above average temperatures and ET, and below average precipitation to ensure that increased diversions were a function of crop water need and not other factors. In addition, actual supply (Heise natural flow and storage) should be analyzed to assure that the BLY is not a year of limited supply.

#### a. Climate

19. For the methods outlined herein, climate is represented by precipitation, ET, and growing degree days.

20. <u>Precipitation</u>. Water, in all phases, introduced to Idaho from the atmosphere is termed precipitation. During the growing season, precipitation has a substantial influence on crop water need both as a source of water to growing crops and as an influencing factor on ET. Ex. 3024 at 19. The figure below shows the precipitation recorded during the growing season at the National Weather Service's Twin Falls weather station. *Id.* at 12.

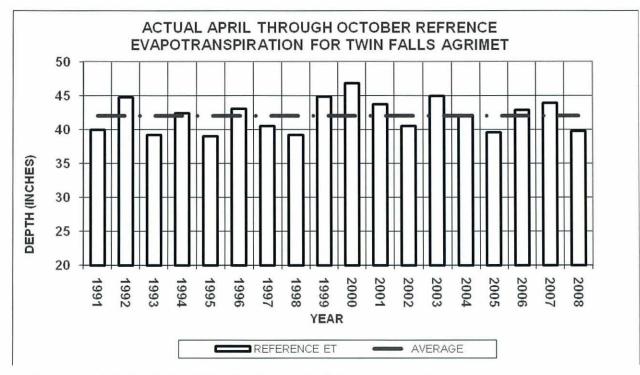


Growing Season Precipitation at National Weather Service's Twin Falls Weather Station 1990–2008.<sup>3</sup>

<sup>&</sup>lt;sup>3</sup> Chart created from raw NOAA National Weather Service total precipitation data obtained from the NCDC's Climatological Data Annual Summary Idaho report series for the Twin Falls 6 E weather station (formerly Twin Falls WBASO and Twin Falls WSO).

21. <u>Evapotranspiration.</u> ET is a combined variable that describes the amount of water that evaporates from the ground from irrigation and transpires from vegetation. ET is an important factor for properly estimating RISD. In its water budget calculations, the SWC proposed the use of ET values from the USBR as part of their Pacific Northwest Cooperative Agricultural Network, i.e. AgriMet. Ex. 8000, Vol. II, Chap. 9; Ex. 8000, Vol. IV, Appdx. AU. The GWU proposed the use of ET values from Richard G. Allen and Clarence W. Robison 2007, Evapotranspiration and Consumptive Irrigation Water Requirements for Idaho, i.e. ETIdaho. Ex. 3007A at 21; Ex. 3024 at 1-58.

22. The use of reference ET calculated using ETIdaho for the Twin Falls (Kimberly) AgriMet site as an indicator of overall crop water need for a season is appropriate for purposes of comparison of historical average water need between seasons. Similar use of ETIdaho crop irrigation requirement data for AgriMet stations were employed in some of the expert reports submitted during hearing. *See* Ex. 3007 at 21. The ETIdaho method includes the contribution of effective precipitation in the reference ET calculation, and is a strong measure of the actual reference ET as opposed to the traditional potential ET, or the amount of ET the reference crop would use if water were not a limiting factor. ETIdaho is used here for the specific task of selecting appropriate BLY candidates. Total April through October reference ET for the period of record from the Twin Falls (Kimberly) AgriMet site is shown below. Since 2000, the years of 2000, 2001, 2003, 2006 and 2007 were years of above average ET.



Actual Reference ET for Twin Falls (Kimberly) AgriMet using ETIdaho Methodology 1991-2008.

Second Amended Final Order Regarding Methodology for Determining Material Injury to Reasonable In-Season Demand and Reasonable Carryover - Page 8 23. <u>Growing Degree Days.</u> Growing degree days define the length and type of growing season. Growing degree days are an arithmetic accumulation of daily mean temperature above a certain base temperature. Ex. 3024 at 10; 117-21. These growth units are a simple method of relating plant growth and development to air temperatures. Different plant species have different base temperatures below which they do not grow. At temperatures above this base, the amount of plant growth is approximately proportional to the amount of heat or temperature accumulated. A higher annual growing degree day value correlates to a higher potential rate of plant growth. The table below shows growing degree days accumulated for April through September for the Twin Falls (Kimberly) AgriMet site. Above average years since 2000 include: 2000, 2001, 2002, 2003, 2006, and 2007.

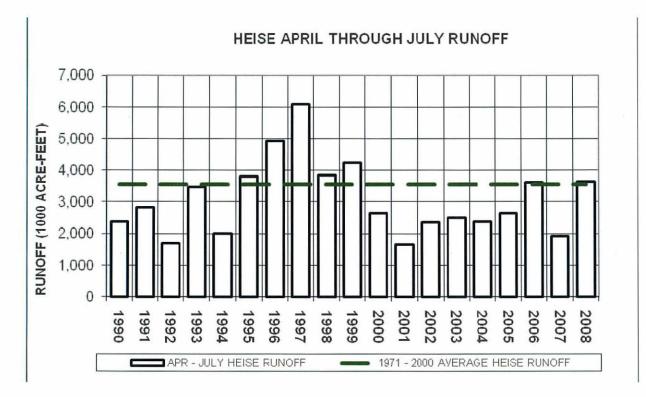
	GDD:	% of		GDD:	% of
Year	April-Sept	Average	Year	April-Sept	Average
1991	2,095.4	86%	2000	2,591.3	107%
1992	2,610.7	107%	2001	2,600.8	107%
1993	2,004.7	83%	2002	2,465.6	101%
1994	2,516.8	104%	2003	2,585.4	106%
1995	2,257.8	93%	2004	2,428.9	100%
1996	2,418.6	100%	2005	2,320.1	95%
1997	2,478.4	102%	2006	2,601.9	107%
1998	2,422.2	100%	2007	2,657.7	109%
1999	2,294.9	94%	2008	2,382.9	98%
		Averag	ge GDD:	2,429.7	

Growing Degree Days ("GDD") for Twin Falls (Kimberly) AgriMet Site 1991-2008, Ex. 3024 at 10.

#### b. Available Water Supply

24. The joint forecast ("Joint Forecast") issued by the United States Bureau of Reclamation ("USBR") and the United States Army Corp of Engineers ("USACE") for the period April 1 through July 31 "is generally as accurate a forecast as is possible using current data gathering and forecasting techniques." R. Vol. 8 at 1379, ¶ 98. The predictions made in this forecast are a good indicator of the total available irrigation water supply for a season. R. Vol. 37 at 7071. The April through July Joint Forecast volume represents the volume of water available for diversion into storage reservoirs and also serves as an indicator of natural flow supplies. *Id.* at 7066. The graph below shows actual unregulated flow volumes at Heise for 1990 through 2008. Recognizing that diversions for each individual member of the SWC are

different, since the 2000 irrigation season, 2006 and 2008 are the only years in which water supply was not severely limited.<sup>4</sup> The current thirty-year average (3,563,000 acre-feet) is indicated by the dashed line.



April through July Unregulated Flow Volume at Heise, 1990-2008. Ex. 8000, Vol. II at 6-37:6-38; R. Vol. 37 at 7018-28 (includes 2008 Joint Forecast projection for Heise).

## c. Irrigation Practices

25. A BLY must be recent enough to represent current irrigation practices. R. Vol. 37 at 7099-7100. Conditions that should be consistent are the net area of the irrigated crops, farm application methods (flood/furrow or sprinkler irrigation), and the conveyance system from the river to the farm. The type of sprinkler systems should be similar between the BLY and the current year, whether side roll systems, hand lines, or center pivot.

26. Sprinkler systems are currently the predominant application system. *Id.* at 7101-02. In order to ensure that current irrigation practices are captured, selection of a BLY for the SWC should be limited to years subsequent to 1999. *Id.* at 7096; 7099-7100.

<sup>&</sup>lt;sup>4</sup> Former Director Dreher found in the May 2005 Order that "since the year 2000 the Upper Snake River Basin has experienced the worst consecutive period of drought years on record." R. Vol. 8 at 1375, ¶ 78. The drought during this time period was determined by former Director Dreher to have a "probability of recurrence of something in excess of 500 years . . ." Tr. p. 327, lns. 20-21.

27. Estimates of irrigated acres from the hearing show a trend of decreasing irrigated acreage. R. Vol. 28, 5205-15; R. Vol. 37 at 7100. According to the Hearing Officer, beneficial use cannot occur on acres that have been hardened or are otherwise not irrigated. R. Vol. 37 at 7100.

## ii. Selection of the Initial Baseline Year

28. If BLY selection is limited to a single year, 2006 is the best fit in the recent past. However, from the standpoint of annual diversion for individual entities, 2006 was a year of below average diversions for Milner, Minidoka Irrigation District ("MID"), and TFCC, at 82%, 98%, and 96%, respectively (*see* Finding of Fact 30). The selection of a single BLY for all entities is challenging, with all years representing average or near average diversions for some entities, but not others. By selecting a BLY that is comprised of the average of multiple years, a BLY can be selected that better represents the required conditions for each and all entities.

29. The Director finds that using the values of 2006 and 2008 (06/08) to arrive at an average BLY fits the selection criteria for all members of the SWC.<sup>5</sup> The 06/08 average has below average precipitation, near average ET, above average growing degree days, and represents years in which diversions were not limited by availability of water supply. When compared to the average of the annual diversions from 1990-2008, the 06/08 diversions were above average. When compared to the average of the annual diversions from 2000-2008, the 06/09 diversion were average.

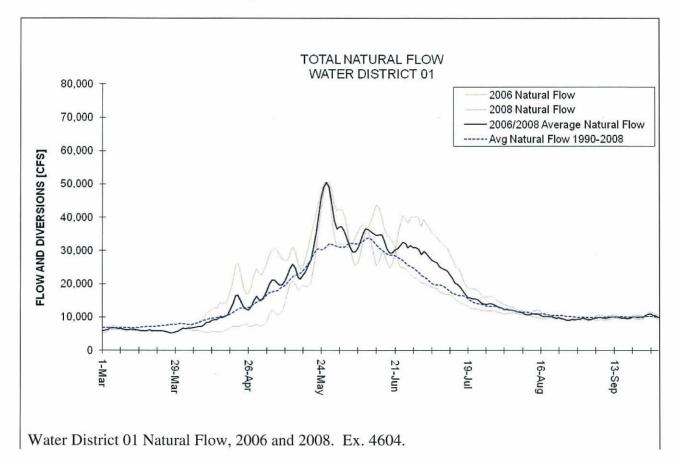
30. When compared to the average season long diversion volume from 2000-2008, the 06/08 average season long diversion volumes are greater for each entity, with the exception of Milner, keeping in mind that the 2000-2008 averages include consecutive drought years from 2000-2005.

	2000-2008 Avg. Diversions	'06/'08 Avg. Total Diversions	'06/'08 % of Avg.
A&B	57,615	58,492	102%
AFRD2	409,865	415,730	101%
BID	245,295	250,977	102%
Milner	50,786	46,332	91%
Minidoka	358,018	362,884	101%
NSCC	955,439	965,536	101%
TFCC	1,031,987	1,045,382	101%
			100%

SWC Diversions for 2006/2008; and 2000 through 2008 Average. Ex. 8000, Vol. IV, Appdx. AS-1-8.

<sup>&</sup>lt;sup>5</sup> In 2006, TFCC delivered ¾ of a miner's inch. Tr. p. 1601, Ins. 1-15.

31. Daily natural flow supply for Water District 01 in 2006 and 2008 are depicted below. When averaged together, the 2006 and 2008 natural flow is near the long term average (1990-2008). The long term average is shown as the blue dashed line.



## D. Calculation of Reasonable In-Season Demand

32. RISD is the projected annual diversion volume for each SWC entity during the year of evaluation that is attributable to the beneficial use of growing crops within the service area of the entity. Given that climate and system operations for the year being evaluated will likely be different from the BLY, the BLY must be adjusted for those differences. As stated by the Hearing Officer, "The concept of a baseline is that it is adjustable as weather conditions or practices change, and that those adjustments will occur in an orderly, understood protocol." R. Vol. 37 at 7098.

## i. Assessment of Water Balance Studies Presented at Hearing

33. The parties proposed a method of computing water need based on ET, referred to as a water balance method, to determine the quantity of water needed by members of the SWC. The parties computed a diversion requirement for crops grown within each SWC entity with the following equation:

1) 
$$Q = \left[ \left( \frac{ET_c \times F_c}{E_a} \right) - W_e \right] \times A_{ID} + S_{loss}$$

Where:

(

 $\begin{array}{l} Q = \mbox{irrigation entity diversion requirement,} \\ ET_c = \mbox{consumptive use of each crop,} \\ F_c = \mbox{fraction of area of each crop in irrigation entity,} \\ E_a = \mbox{field application efficiency,} \\ W_e = \mbox{estimated effective rainfall during growing season,} \\ A_{\rm ID} = \mbox{irrigated area in irrigation entity, and} \\ S_{\rm loss} = \mbox{seepage loss from canals.} \end{array}$ 

34. The variables described above were common to both the SWC and GWU water balance analyses, with the following exceptions. The GWU did not account for effective precipitation ( $W_e$ ). Ex. 3007 at 17-19. Analysis by the GWU included a reduction in the diversion requirement for supplemental ground water used within SWC service areas. *Id.* at 17. Both of these exceptions will be considered for purposes of determining RISD shortfalls.<sup>6</sup>

35. Another component not shown or considered by the parties is the operation loss, or project return flows. SWC experts recognized the lack of data necessary to estimate this factor: "Operational losses and returns within the delivery system were not included in the irrigation diversion estimate since no consistent measured operational waste records are available." Ex. 8000, Vol. II at 9-7.

36. The areal extent of the SWC is large. Obtaining field measurements of canal seepage losses on the vast network of canals and laterals is not presently feasible given the time and resources necessary to complete such a task. The same would be true for determining the true value of farm or field application efficiency. Measuring farm runoff and deep percolation losses out of the crop root zone at a field level scale is also not practical given the time and resources necessary to complete such a task. Lacking measured data for canal seepage losses, farm runoff, and deep percolation, these parameters must be estimated using a water balance method.

37. An example of the range of possible values for seepage loss is shown by comparison of the SWC and GWU expert reports. In the SWC's Exhibit 8201, Pocatello's

<sup>&</sup>lt;sup>6</sup> As stated by former Director Dreher, "In making a determination of how much water is needed, I thought it was important to look at all three of those sources [surface water, storage water, and supplemental ground water]." Tr. p. 25, ln. 25; p. 26, lns. 1-2. All acres identified as receiving supplemental ground water within the boundaries of a single SWC entity will initially be evaluated by assigning an entity wide split of the ground water fraction to the surface water fraction as utilized in the development of the ESPA Model. *See* Ex. 8000, Vol. II, Bibliography at II, referencing *Final ESPA Model, IWRRI Technical Report 06-002 & Design Document DDW-017*. For each entity the ground water fraction to the surface water fraction is as follows: A&B 95:5; AFRD2 30:70; BID 30:70; Milner 50:50; Minidoka 30:70; NSCC 30:70; & TFCC 30:70. If these ratios change with a subsequent version of the ESPA Model, the Department will use the values assigned by the current version of the ESPA Model.

expert analysis of average annual canal seepage loss is presented as 338,984 acre-feet for NSCC. In the same exhibit, the SWC's expert analysis of average annual seepage loss for NSCC is reported as 586,136 acre-feet.

38. In a 1979 study published by the Idaho Water Resource Research Institute, R.G. Allen and C.E. Brockway determined that conveyance losses for the 1977 diversion volume of 794,930 acre-feet for NSCC was 286,012 acre-feet for 755 miles of canals. Ex. 3060 at 193. Brockway and B.A. Claiborne estimated conveyance losses to be 326,418 acre-feet for the same NSCC system, based on the 1974 diversion volume of 1,117,240 acre-feet. Ex. 3059 at 26.

39. The above seepage loss estimates were all calculated using the Worstell procedure, Ex. 3037 at 38, but range in magnitude by a factor of 1.8 for the two estimates with the highest, but similar, average diversion volumes. Clearly, the magnitudes of the conveyance losses are very sensitive to input parameters selected for use in that procedure.

40. The Director must exercise his best professional judgment in quantifying inputs to the water balance study. Differences in judgment affect the numerical results. As stated by the Hearing Officer:

The irony in this case is that surface water and ground water expert testimony used much of the same information and in some respects the same approaches and came up with a difference of 869,000 acre-feet for an average diversion budget analysis of SWC districts for the period from 1990 through 2006. Sullivan Rebuttal Report, November 7, 2007, page 17. The total under the SWC analysis is 3,274,948 acre-feet as compared to the Pocatello analysis of . . . 2,405,861 [acre-feet]. The Director's minimum full supply amount of 3,105,000 falls between the two, though much closer to the SWC analysis.

R. Vol. 37 at 7096.

41. The Hearing Officer also found that the average annual surface irrigation requirements based on 1990 through 2006 for the North Side Canal Company ("NSCC") as calculated by experts for the SWC and GWU differed by 473,217 acre-feet. R. Vol. 37 at 7097. Annual average requirements based on the 1990 through 2006 period for TFCC vary by 310,000 acre-feet. *Id.* These discrepancies do not reflect errors in formulations or calculations, but do demonstrate the range of values in the total irrigation demand that are possible if contributing components to that total demand are calculated using different methods, or with different estimates of unknown parameters.

42. Because of the above reasons, the Director declines to adopt the water balance method of determining the quantity of water needed by SWC members. Instead, the Director selects the BLY method of establishing an adequate supply to compare to the predicted water supply to determine any demand shortfall.

## ii. Project Efficiency

43. Given that the water balance method for estimating annual diversion requirements is subject to varying results based on the range of parameters used as input, an alternate approach is to assume that unknown parameters are practically constant from year-to-year across the entire project. Project efficiency (" $E_p$ ") is a term used to describe the ratio of total volumetric crop water need within a project's boundary and the total volume of water diverted by that project to meet crop needs. It is the same concept as system efficiency, which was presented at hearing. Ex. 3007 at 28-29. Implicit in this relationship are the components of seepage loss (conveyance loss), on-farm application losses (deep percolation, field runoff), and system operational losses (return flows). By utilizing project efficiency and its input parameters of crop water need and total diversions, the influence of the unknown components can be captured and described without quantifying each of the components.

44. Project efficiency is calculated as set forth in Equation 2, below:

(2) 
$$E_p = \frac{CWN}{Q_D}$$

Where:

 $E_p$  = project efficiency, CWN = crop water need, and  $Q_D$  = irrigation entity diversion of water specifically put to beneficial use for the growing of crops within the irrigation entity.

45. Monthly irrigation entity diversions (" $Q_D$ ") will be obtained from Water District 01's diversion records. Ex. 8000, Vol. II, at 8-4, 8-5. Raw monthly diversion values will then be adjusted to remove any water diversions that can be identified to not directly support the beneficial use of crop development within the irrigation entity. Examples of adjustments include the removal of diversions associated with in-season recharge and diversion of irrigation water on the behalf of another irrigation entity. Adjustments, as they become known to the Department, will be applied during the mid-season updates and in the reasonable carryover shortfall calculation. Examples of adjustments that can only be accounted for later in the season include SWC deliveries for flow augmentation, SWC water placed in the rental pool, and SWC private leases. Adjustments are unique to each irrigation season and will be evaluated each year. Any natural flow or storage water deliveries to entities other than the SWC for purposes unrelated to the original right will be adjusted so that the water is not included as a part of the SWC water supply or carryover volume. Water that is purchased or leased by a SWC member may become part of IGWA's shortfall obligation; to the extent that member has been found to have been materially injured. See e.g. R. Vol. 38 at 7201, fn. 11 (Eighth Supplemental Order). Conversely, adjustments will be made to assure that water supplied to private leases or to the rental pool will not increase the shortfall obligation.

46. Monthly project efficiencies will be computed for the entire irrigation season. Project efficiency varies from month-to-month during the season, and will typically be lower during the beginning and ending of the season. Monthly project efficiencies will be divided into actual monthly crop water need ("CWN") values to determine RISD during the year of evaluation. The tables below present average project efficiencies for each SWC member (2001-2008), with project efficiencies during that time span greater or less than two standard deviations excluded from the calculation. By including only those values within two standard deviations, extreme values from the data set are removed.

								Monthly
Month	A&B	AFRD2	BID	Milner	Minidoka	NSCC	TFCC	Avg.
4	1.08	0.24	0.27	1.36	0.17	0.13	0.22	0.50
5	0.42	0.28	0.31	0.59	0.27	0.28	0.32	0.35
6	0.64	0.40	0.48	0.62	0.50	0.44	0.51	0.51
7	0.79	0.44	0.56	0.66	0.64	0.48	0.55	0.59
8	0.68	0.38	0.42	0.56	0.48	0.39	0.41	0.47
9	0.51	0.26	0.32	0.49	0.35	0.29	0.24	0.35
10	0.16	0.41	0.11	0.34	0.11	0.22	0.11	0.21
Season								
Avg.	0.61	0.34	0.35	0.66	0.36	0.32	0.34	0.43

SWC Member Average Monthly Project Efficiencies from 2001-2008.

#### iii. Crop Water Need

47. CWN is the project wide volume of irrigation water required for crop growth, such that crop development is not limited by water availability, for all crops supplied with surface water by the surface water provider. Crop water need is the difference between the fully realizable consumptive use associated with crop development, or ET, and effective precipitation  $(W_e)$  and is synonymous with the terms irrigation water requirement and precipitation deficit. Ex. 3024. For the purposes of the methodology, CWN is calculated as set forth in Equation 3, below:

Where, 
$$CWN = \sum_{i=1}^{n} (ET_i - W_e)A_i$$

CWN = crop water need

 $ET_i$  = consumptive use of specific crop type,

 $W_e$  = estimated effective rainfall,

 $A_i$  = total irrigated area of specific crop type,

i = index variable representing the different specific crop types grown within the irrigation entity, and

n = upper bound of summation equal to the total number of different specific crop types grown within the irrigation entity.

## iv. Evapotranspiration

48. Evapotranspiration ("ET") has been estimated by experts for the parties using theoretically based equations that calculate ET for an individual crop, thus necessitating crop distribution maps for each year. Ex. 3007A at 21, Figure 3, Tables 6-12; Ex. 3024 at 1-58; Ex. 8000, Vol. II at Chapter 9; Ex. 8000, Vol. IV, Appdx. AU.

49. At hearing, values of ET were estimated by the SWC from AgriMet, Ex. 8000, Vol. IV, Appdx. AU-1, and by the GWU from ETIdaho, Ex. 3007A at 21; Ex. 3024 at 1-58. At this time, the Director finds that the use of AgriMet is more appropriate for determining ET than ETIdaho. At this time, AgriMet, is available to all parties in real-time without the need for advanced programming. Accordingly, the methodology will rely on AgriMet derived ET values in the calculations of project efficiency, crop water need, and RISD. In the future, with the development of additional enhancements, ETIdaho may become a more appropriate analytical tool for determining ET.

50. The utilization of AgriMet derived crop specific ET values necessitates crop distribution profiles similar to those described and presented at hearing. R. Vol. 2 at 420-26; Ex. 3007 at 21 & Table 4; and Ex. 3026. The methodology will utilize crop distributions based on distributions from the United States Department of Agriculture's National Agricultural Statistics Service ("NASS"). Ex. 1005 at 1.<sup>7</sup> NASS reports annual acres of planted and harvested crops by county. NASS also categorizes harvested crops by irrigation practice, i.e. irrigated, non irrigated following summer fallow, etc. Crop distribution acreage will be obtained from NASS by averaging the "harvested" area for "irrigated" crops from 1990-2008. Years in which harvested values were not reported will not be included in the average. In the future, the NASS data may not be the most accurate source of data. The Department prefers to rely on data from the current season if and when it becomes usable.

51. AgriMet crop water use (i.e. ET) and weather data are available from the Rupert and Twin Falls (Kimberly) stations for use with the closest SWC entity. Using AgriMet data from Rupert for A&B, Burley Irrigation District ("BID"), and MID provides a reasonable representation of the climate conditions for those entities and are consistent with common standards of practice. Using AgriMet data from Twin Falls (Kimberly) for American Falls Reservoir District No. 2 ("AFRD2"), Milner, NSCC, and TFCC provides a reasonable representation of the climate conditions for those entities and is consistent with common standards of practice. Ex. 8000, Vol. IV at AU-2, AU-8.

<sup>&</sup>lt;sup>7</sup> The ESPA Modeling Committee uses NASS data in the ESPA Model to distribute crop types within the model. *See* Ex. 8000, Vol. 2, Bibliography at II, referencing *Final ESPA Model*, *IWRRI Technical Report 06-002*.

#### v. Effective Precipitation

52. Effective precipitation (" $W_e$ ") is the amount of total precipitation held in the soil horizon available for crop root uptake. Effective precipitation will be estimated from total precipitation (W) utilizing the methodology presented in the USDA Technical Bulletin 1275. Ex. 8000, Vol. IV, Appdx. AU3, AU8. Total precipitation (W) is provided by the USBR as part of its Pacific Northwest Cooperative Agricultural Network, i.e. AgriMet. Ex. 8000, Vol. IV, Appdx. AU3. W<sub>e</sub> values derived from AgriMet based precipitation values are independent of crop type.

53. AgriMet precipitation (W) values are easy to understand and regularly used by the farming, water supply, and water management communities. Accordingly, the methodology will rely on AgriMet derived W values in the calculations of crop water need and RISD.

54. As with ET data, AgriMet precipitation data are available from the Rupert and Twin Falls (Kimberly) stations for use with the closest SWC entity. Using AgriMet data from Rupert for A&B, BID, and MID provides a reasonable representation of the climate conditions for those entities and are consistent with common standards of practice. Using AgriMet data from Twin Falls (Kimberly) for AFRD2, Milner, NSCC, and TFCC provides a reasonable representation of the climate conditions for those entities and is consistent with common standards of practice. Ex. 8000, Vol. IV at AU-2, AU-8.

## vi. Summary of Reasonable In-Season Demand Calculation

55. At the start of the irrigation season, RISD is equal to the baseline demand, or total season adjusted diversions for the baseline year(s). When calculated in-season, RISD is calculated by Equation 4, below.

(4) 
$$RISD_{milestonex_x} = \sum_{j=1}^{m} \left( \frac{CWN_j}{E_{p,j}} \right) + \sum_{j=m+1}^{7} BD_j$$

Where:

 $RISD_{milestone_x} = reasonable in season demand at specified evaluation$ milestones during the irrigation season,<math>CWN = crop water need for month j,  $E_p =$  baseline project efficiency for month j, BD = baseline demand for month j, j = index variable, and m = upper bound of summation, equal to the month calculation occurs, where April = 1, May =2, ... October = 7.

56. Water is sometimes diverted into canals and onto crops fields in support of crop development for reasons other than strictly meeting the consumptive requirement of the crop; such as canal wetting, salt leaching, soil wetting, and soil temperature control. April and October represent months during the irrigation season when the method of calculating RISD

strictly as a function of CWN and  $E_p$  is less reliable, because CWN is often not the driving factor in diversions during these bookend months. To account for uncertainty of RISD calculations during those time periods, April and October RISD adjustments have been developed.

57. <u>April RISD Adjustment</u>: In April, calculated RISD, as a function of CWN and  $E_p$ , can grossly under estimate actual diversion needs. Therefore, for each individual surface water provider, if the calculation of CWN/ $E_p$  for the month of April is less than the April average diversion volume over a record of representative years in the recent past, then RISD will be equal to the April average diversion volume. If the calculation of CWN/ $E_p$  is greater than the April average, then RISD will equal the calculated CWN/ $E_p$  volume.

58. October RISD Adjustment: In October, calculated RISD, as a function of CWN and  $E_p$ , can either grossly under or over estimate actual diversion needs. For each individual surface water provider, if the calculation of CWN/ $E_p$  for the month of October is greater than the October maximum diversion volume, or less than the October minimum diversion volume,<sup>8</sup> over a record of representative years in the recent past, then RISD will be equal to the October average diversion volume, over the same period of representative years. If the calculation of CWN/ $E_p$  is less than the October maximum diversion volume, or greater than the October minimum diversion volume, then RISD will equal the calculated CWN/ $E_p$  volume.

# E. Adjustment of Forecast Supply

59. As stated by the Hearing Officer, "There must be adjustments as conditions develop if any baseline supply concept is to be used." R. Vol. 37 at 7093.

# i. April 1

60. Typically within the first week of April, the USBR and the USACE issue their Joint Forecast that predicts an unregulated inflow volume at the Heise Gage from April 1 to July 31 for the forthcoming year. Given current forecasting techniques, the earliest the Director can predict material injury to RISD "with reasonable certainty" is soon after the Joint Forecast is issued. R. Vol. 2 at 226. With data from 1990 through the water year previous to the current year, a regression equation will be developed for each SWC member by comparing the actual Heise natural flow to the natural flow diverted. *See e.g.* R. Vol. 8 at 1416-22. The regression equation will be used to predict the natural flow diverted for the upcoming irrigation season. *Id.* at 1380. The actual natural flow volume that will be used in the Director's Forecast Supply will be one standard error below the regression line, which underestimates the available supply. *Id.*; Tr. p. 65, Ins. 6-25; p. 66, Ins. 1-2.

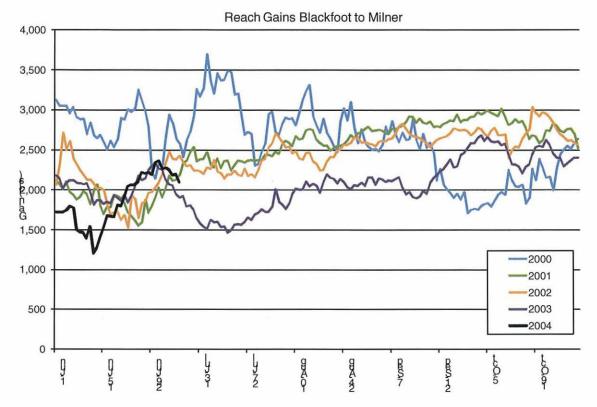
<sup>&</sup>lt;sup>8</sup> Minimum October diversion values will not be considered for years in which a SWC entity had zero carryover storage, as the Department will consider this an indication that October diversions were potentially limited by available water supply.

61. The storage allocation for each member of the SWC will be estimated by the Department following the Joint Forecast. The Department will forecast reservoir fill and storage allocation consistent with the methods established in the *Fifth Supplemental Order Amending Replacement Water Requirements Final 2006 & Estimated 2007.* R. Vol. 23 at 4294-97 as explained below. The Department will evaluate the current reservoir conditions and the current water supply outlook to determine historical analogous year or years to predict reservoir fill. The Department may identify and use a combination of different analogous years to simulate for individual reservoir fill. The analogous year's or years' reservoir fill volume, an estimated evaporation volume, and the previous year's carryover volume will be input into the Department's accounting program as storage. The accounting program will be used to determine the individual storage water allocation for each SWC member. The Forecast Supply (the combination of the forecast of natural flow supply and the storage allocation) for each of SWC member will be determined by the Director shortly after the date of the Joint Forecast.

62. If, at any time prior to the Director's final determination of the April Forecast Supply, the Director can determine with certainty that any member of the SWC has diverted more natural flow than predicted, or has accrued more storage than predicted, the Director will revise his initial, projected shortfall determination.

## ii. Early to Mid-July

63. If necessary, in early to mid-July, the Forecast Supply will be adjusted. The reservoirs will typically have filled to their peak capacity for the season and the storage water will have been allocated. The Department's water rights accounting model will be used to compute the natural flow diverted by each member of the SWC as of the new forecast date. The natural flow diversion for the remainder of the irrigation season will be estimated based on a historical year with similar gains in the Blackfoot to Milner reach. Reach gains for the years 2000 – 2003 and a portion of year 2004 are graphed below. Using 2004 as an example of a current year, and comparing 2004 to the hydrographs for 2000 – 2003, year 2003 has similar reach gains and is appropriately conservative. Therefore, the natural flow diverted in 2003 would be used to predict the natural flow diversions for the remainder of the z004 season. The adjusted Forecast Supply is the sum of the actual natural flow diversions, the predicted natural flow diversions, and the storage allocation.



Example Reach Gain Analysis for 2004.

#### iii. Time of Need

64. The July procedure will be repeated shortly before the Time of Need<sup>9</sup> with the updated water rights accounting data.

## F. Calculation of Demand Shortfall

65. Equation 5, below, is used to determine the amount of predicted demand shortfall during the irrigation season.

$$(5) DS = RISD - FS$$

Where:

DS = demand shortfall for specified evaluation points throughout the season, RISD = Reasonable in-season demand from Equation 4, and FS = forecasted supply for remainder of season after specified evaluation point during the season.

<sup>&</sup>lt;sup>9</sup> The calendar day determined to be the Time of Need is established by predicting the day in which the remaining storage allocation will be equal to reasonable carryover, or the difference between the 06/08 average demand and the 02/04 supply. The Time of Need will not be earlier than the Day of Allocation.

66. The amount calculated represents the volume that junior ground water users will be required to have available for delivery to members of the SWC found to be materially injured by the Director. The amounts will be calculated in April, and, if necessary, at the middle of the season and at the time of need.

## III. Methodology for Determining Material Injury To Reasonable Carryover

67. CM Rule 42.01.g provides the following guidance for determining reasonable carryover: "In determining a reasonable amount of carry-over storage water, the Director shall consider average annual rate of fill of storage reservoirs and the average annual carry-over for prior comparable water conditions and the projected water supply for the system."

## A. Projected Water Supply

68. CM Rule 42.01.g provides that the Director "shall consider . . . the projected water supply for the system." Carryover shortfall will be determined following the completion of the irrigation season. Because it is not possible to adequately forecast the irrigation demand for the following irrigation season at the end of the current irrigation season, the Director must make a projection of need. R. Vol. 37 at 7109 ("Anticipating the next season of need is closer to faith than science."). The average of 2006/2008 BLY will be the projected demand.

69. Similar to projecting demand, the Director must also project supply. The Heise natural flow, for the years 2002 and 2004, were well below the long term average (1971-2000) but were not the lowest years on record. Ex 8000, Vol. II at 6-37:6-28; R. Vol. 8 at 1379-80. The average of the 2002 and 2004 supply will be the projected supply, representing a typical dry year. The 2002 and 2004 supply is computed as follows:

- 2002 supply = natural flow diverted + new fill
- 2004 supply = natural flow diverted + new fill
- Projected supply = average of 2002 supply and 2004 supply

Carryover from the previous years is not included in the 2002 and 2004 supply calculation because it was not new water supplied during the 2002 or 2004 irrigation year.

70. Reasonable carryover is defined as the difference between a baseline year demand and projected typical dry year supply. Reasonable carryover is computed using the following equation:

Reasonable carryover = 2006/2008 average – 2002/2004 average

	Reasonable Carryover 2006/2008 BLY (Acre-Feet)
A&B	17,000
AFRD2	56,000
BID	0
Milner	4,800
Minidoka	0
NSCC	57,200
TFCC	29,700

Reasonable carryover values for the SWC members are as follows:

Reasonable Carryover by Entity (2002/2004 Supply; 2006/2008 BLY).

## B. Average Annual Rate of Fill

71. CM Rule 42.01.g states that the Director "shall consider the average annual rate of fill of storage reservoirs . . ." The average annual reservoir fill serves as a means to evaluate reasonable carryover, calculated as the difference between the projected demand and the projected supply. For purposes of the table below, any water contributed to the rental pool from the previous year was added to the next year's fill volume so that it does not artificially lower the percent fill. R. Vol. 37 at 7108. Water that is supplied to the rental pool lowers carryover and

could impact the following year's fill. The percent fill does not include water deducted for reservoir evaporation. The annual percent fill of storage volume by SWC entity is shown below:

	A&B	AFRD2	BID	Milner	Minidoka	NSCC	TFCC
1995	100%	100%	100%	100%	100%	100%	100%
1996	100%	100%	100%	100%	100%	100%	100%
1997	100%	100%	100%	100%	100%	100%	100%
1998	100%	100%	100%	100%	100%	100%	100%
1999	100%	100%	100%	96%	100%	98%	99%
2000	100%	99%	99%	98%	100%	97%	97%
2001	100%	100%	100%	100%	100%	91%	87%
2002	41%	100%	100%	90%	92%	84%	88%
2003	43%	100%	99%	66%	92%	94%	99%
2004	34%	82%	98%	48%	95%	82%	63%
2005	58%	100%	100%	77%	98%	100%	100%
2006	98%	100%	99%	98%	100%	99%	99%
2007	89%	100%	83%	92%	77%	95%	97%
2008	100%	100%	85%	100%	80%	99%	100%
Average	83%	99%	97%	90%	95%	96%	95%
Std Dev	26%	5%	6%	16%	8%	6%	10%

Annual Percent Fill of Storage Volume by Entity (1995-2008).<sup>10</sup>

## C. Average Annual Carryover

72. CM Rule 42.01.g states that the Director "shall consider the . . . average annual carry-over for prior comparable water conditions . . . ." This factor will be taken into consideration when determining reasonable carryover. Actual carryover volumes were adjusted from values reported in the storage reports so that they did not include water received for mitigation purposes or water rental by the canal company for use within the irrigation district.

<sup>&</sup>lt;sup>10</sup> See e.g. Ex. 4125. Exhibit 4125 accounts for water deducted for evaporation, but does not take into account water supplied to the rental pool.

Heise								
April – Sept Natura	al							
Flow	Year	A&B	AFRD2	BID	Milner	MID	NSCC	TFCC
Very Dry	2001	9,902	4,217	37,430	26,854	55,132	42,421	26,917
<3000 KAF	2007	62,739	7,962	34,639	36,520	61,744	68,947	(21,811)
	2002	30,192	8,570	72,835	14,531	99,488	133,702	32,635
	2004	(3,771)	18,537	47,845	8,735	97,905	19,145	21,551
	2003	9,401	3,649	51,686	6,906	81,673	166,217	(18,169)
	Average	21,693	8,587	48,887	18,709	79,188	86,086	8,225
Dry	2000	66,915	20,787	107,425	43,173	160,183	205,510	52,536
3000 – 4000 KAF	2005	36,665	99,097	90,190	37,593	150,623	365,001	64,452
	Average	51,790	59,942	98,808	40,383	155,403	285,256	58,494
Average	2006	89,311	107,682	102,873	58,755	182,612	365,672	51,187
4000 – 4500 KAF	2008	92,193	102,753	130,762	63,342	182,531	413,408	65,648
	1995	82,567	167,451	134,340	75,451	237,300	441,729	58,675
	Average	88,024	125,962	122,659	65,849	200,814	406,936	58,504
Wet	1998	87,250	144,057	109,014	67,777	193,810	494,664	156,433
>4500 KAF	1999	78,312	121,793	168,545	67,147	205,716	454,338	191,501
	1996	85,209	145,019	127,123	70,250	228,786	472,790	111,459
	1997	89,811	114,324	87,073	65,307	202,475	464,715	136,926
	Average	85,145	131,299	122,939	67,620	207,697	471,627	149,080

R. Vol. 37 at 7108. Actual carryover from 1995 through 2008 was sorted into categories ranging from very dry to wet. The categories are based on the Heise natural flow volumes from April through September.

Actual Carryover Volumes by Entity, Sorted by Heise Natural Flow (1995-2008).

73. In considering the principles articulated in CM Rule 42.01.g, the Director will project reasonable carryover shortfalls for members of the SWC. The following table represents the 2006/2008 BLY diversion volumes and total reservoir storage space by entity. By dividing the total reservoir space by the 2006/2008 diversion volume, a metric is established that describes the total number of seasons the entity's reservoir space can supply water.

	A&B	AFRD2	BID	Milner	Minidoka	NSCC	TFCC
06/08 BLY	58,492	415,730	250,977	46,332	362,884	965,536	1,045,382
Total Reservoir Space	137,626	393,550	226,487	90,591	366,554	859,898	245,930

Total Reservoir Space<sup>11</sup> in Comparison to Demand.

*Second Amended* Final Order Regarding Methodology for Determining Material Injury to Reasonable In-Season Demand and Reasonable Carryover - Page 25

<sup>&</sup>lt;sup>11</sup> See R. Vol. 8 at 1373-74.

# D. Reasonable Carryover

## i. A&B

74. A&B's reservoir space has the lowest average annual rate of fill with the highest variability in fill. *See* Finding of Fact 71. In very dry years, the potential exists that A&B's actual carryover will be less than the reasonable carryover. *See* Finding of Fact 72. A&B has an approximate two-year water supply provided by its total available storage space. *See* Finding of Fact 73. Because of its lower rate of fill, it is likely A&B will experience carryover shortfalls in consecutive dry years. Because of these factors, the estimated reasonable carryover for A&B (17,000 AF) is appropriate. *See* Finding of Fact 70.

## ii. AFRD2

75. AFRD2 has the highest and most consistent reservoir rate of fill of any member of the SWC. *See* Finding of Fact 71. Therefore, any unfilled space in the fall will most likely fill. AFRD2 has, however, an approximate one-year supply available in storage. *See* Finding of Fact 73. In a very dry year, AFRD2's historical carryover volume is often less than the amount needed for reasonable carryover. Because of these factors, the estimated reasonable carryover for AFRD2 (56,000 AF) is appropriate. *See* Finding of Fact 70.

## iii. BID & Minidoka

76. In an average demand year, BID and Minidoka will have enough water to meet demands given a low water supply. *See* Finding of Fact 70. *See also* R. Vol. 37 at 7105. Historically, even in very dry years, BID's and Minidoka's carryover have been well above the calculated reasonable carryover and it is unlikely that they will have reasonable carryover shortfalls in the future. *See* Finding of Fact 72. *See also* R. Vol. 37 at 7105. Because of these factors, the estimated reasonable carryover for BID and Minidoka is 0 AF. *See* Finding of Fact 70. *See also* R. Vol. 37 at 7105.

## iv. Milner

77. Similar to A&B, Milner's reservoir space had the second lowest average annual rate of fill of all entities with a high degree of variability in fill. *See* Finding of Fact 71. In very dry years, the potential exists that Milner's actual carryover will be less than the reasonable carryover. *See* Finding of Fact 72. Milner has an approximate two-year water supply available in storage. *See* Finding of Fact 73. Because of its rate of fill, it is likely Milner will experience carryover shortfalls in consecutive dry years. Because of these factors, the estimated reasonable carryover for Milner (4,800 AF) is appropriate. *See* Finding of Fact 70.

# v. NSCC

78. NSCC has a near average annual rate of fill in comparison to all entities and an approximate one-year water supply available in storage. *See* Findings of Fact 71 and 73. In dry

years, the potential exists that its reasonable carryover will be less than its actual carryover. *See* Finding of Fact 72. Because of these factors, the estimated reasonable carryover for NSCC (57,200 AF) is appropriate. *See* Finding of Fact 70.

# vi. TFCC

79. TFCC has a near average annual rate of fill in comparison to all entities, but only a one-quarter of a year's water supply available in storage. *See* Findings of Fact 71 and 73. In dry years, the potential exists that its reasonable carryover will be less than its actual carryover. *See* Finding of Fact 72. In the 2006 irrigation season, supplies were average, but TFCC's demands were below average. Because of these factors, the estimated reasonable carryover for TFCC (29,700 AF) is appropriate. *See* Finding of Fact 70.

# E. Reasonable Carryover Shortfall

80. Reasonable carryover shortfall is the numerical difference between reasonable carryover and actual carryover, calculated at the conclusion of the irrigation season. Actual carryover is defined as the storage allocation minus the total storage use plus or minus any adjustments. Examples of adjustments include SWC deliveries for flow augmentation, SWC water placed in the rental pool, and SWC private leases. Adjustments are unique to each irrigation season and will be evaluated each year. Any storage water deliveries to entities other than the SWC for purposes unrelated to the original right will be adjusted so that the water is not included as a part of the SWC carryover volume. Water that is purchased or leased by an SWC member may become part of IGWA's carryover shortfall obligation. *See e.g.* R. Vol. 38 at 7201, fn. 11 (Eighth Supplemental Order). Conversely, adjustments will be made to assure that water supplied by a SWC member to private leases or to the rental pool will not increase the reasonable carryover shortfall obligation to the same SWC member.

81. Reasonable carryover shortfall is calculated as follows:

Reasonable Carryover Shortfall = Actual Carryover – Reasonable Carryover

# CONCLUSIONS OF LAW

1. In his September 5, 2008 Final Order, the Director stated his intention to issue a separate, final order "detailing his approach for predicting material injury to reasonable in-season demand and reasonable carryover . . . ." R. Vol. 39 at 7386. On July 24, 2009, the Honorable John M. Melanson issued his *Order on Petition for Judicial Review*, in which he found that the Director's decision to bifurcate the proceedings conflicted with the Idaho Administrative Procedures Act; the court therefore remanded the issue to the Department.

2. Parties to the judicial review proceedings filed petitions for reconsideration with the court for a myriad of issues. Responding to the petition for reconsideration filed by IGWA regarding the issue of bifurcation, the Department stated that "sufficient information exists to

issue an order determining material injury to reasonable carryover and reasonable in-season demand." *IDWR Response Brief on Rehearing* at 3 (November 6, 2009). At oral argument on rehearing, the Department requested that the court "hold in abeyance its decision on rehearing until the Director issues the new order and the time for filing a motion for reconsideration and a petition for judicial review of the order has expired." *Order Staying Decision on Petition for Rehearing Pending Issuance of Revised Final Order* at 2 (March 4, 2010). The court therefore ordered the Department to issue a final order determining material injury to reasonable in-season demand and reasonable carryover by March 31, 2010. "Pursuant to I.A.R. 13(b)(14), the Court shall hold in abeyance any final decision on rehearing until such an order is issued ....." *Id.* at 3. On March 29, 2010, the court extended the deadline for the Director's order to April 7, 2010. *Order Granting Unopposed Motion for Extension of Time to File Order on Remand*.

3. The purpose of this order is to provide the methodology by which the Director will determine material injury to RISD and reasonable carryover to members of the SWC.

4. "The agency's experience, technical competence, and specialized knowledge may be utilized in the evaluation of the evidence." Idaho Code § 67-5251(5); IDAPA 37.01.01.600.

5. Idaho Code § 42-602 states that, "The director of the department of water resources shall have discretion and control of the distribution of water from all natural sources . . . . The director of the department of water resources shall distribute water . . . in accordance with the prior appropriation doctrine." According to the Hearing Officer, "It is clear that the Legislature did not intend to grant the Director broad powers to do whatever the Director might think right. However, it is clear also that the Legislature [in Idaho Code § 42-602] did not intend to sum up water law in a single sentence of the Director's authority." R. Vol. 37 at 7085. The Idaho Supreme Court has recently stated, "Given the nature of the decisions which must be made in determining how to respond to a delivery call, there must be some exercise of discretion by the Director." *American Falls Res. Dist. No. 2 v. Idaho Dept. Water Resources*, 143 Idaho 862, 875, 154 P.3d 433, 446 (2007). The CM Rules incorporate all principles of the prior appropriation doctrine as established by Idaho law. CM Rule 20.03.

6. "Priority of appropriation shall give the better right as between those using the water" of the State. Idaho Const. Art. XV, § 3. "As between appropriators, the first in time is first in right." Idaho Code § 42-106. "A prior appropriator is only entitled to the water to the extent that he has use for it when economically and reasonably used. It is the policy of the law of this state to require the highest and greatest possible duty from the waters of the state in the interest of agriculture and for useful and beneficial purposes." *Washington State Sugar v. Goodrich*, 27 Idaho 26, 44, 147 P. 1073, 1079 (1915).

7. It is the policy of this State to integrate the appropriation, use, and administration of ground water with the use of surface water in such a way as to optimize the beneficial use of water: "while the doctrine of 'first in time is first in right' is recognized, a reasonable exercise of this right shall not block the full economic development of underground water resources." Idaho Code § 42-226. *See also* Idaho Const. Art. XV, § 7; *Baker v. Ore-Ida Foods, Inc.*, 95 Idaho 575, 584, 513 P.2d 627, 636 (1973).

## 8. In *American Falls*, the Court stated as follows:

The presumption under Idaho law is that the senior is entitled to his decreed water right, but there certainly may be some post-adjudication factors which are relevant to the determination of how much water is actually needed. The Rules may not be applied in such a way as to force the senior to demonstrate an entitlement to the water in the first place; that is presumed by the filing of a petition containing information about the decreed right. The Rules do give the Director the tools by which to determine "how the various ground and surface water sources are interconnected, and how, when, where and to what extent the diversion and use of water from one source impacts [others]." A & B Irrigation Dist., 131 Idaho at 422, 958 P.2d at 579. Once the initial determination is made that material injury is occurring or will occur, the junior then bears the burden of proving that the call would be futile or to challenge, in some other constitutionally permissible way, the senior's call.

## American Falls at 877-878, 154 P.3d at 448-449.

9. In the context of conjunctive administration, the Director's methodology for projecting material injury does not impose an obligation upon members of the SWC to reprove their water rights. To the extent water is available, members of the SWC are authorized to divert and store water in accordance with the terms of their licenses or decrees. Nothing established herein reduces that authorization. The question that the CM Rules require the Director to answer in this proceeding is, when water is not available to fill the water rights of the SWC, how much water is reasonably necessary for the SWC to accomplish the beneficial purpose of raising crops; because what is needed to irrigate crops may be less than the decreed or licensed quantities. *American Falls* at 880, 154 P.3d at 451; *Order on Petition for Judicial Review* at 24-25; R. Vol. 37 at 7098 ("Properly applied the minimum full supply approach is an attempt to measure, for purposes of determining if there should be curtailment, the amount of water senior surface water users need to raise crops of their choosing to maturity with the number of cuttings weather conditions will allow.").

10. Holders of senior-priority water rights may receive less than their licensed or decreed quantities and not suffer material injury within the meaning of the CM Rules. As a result, in-season demand should be viewed in light of reasonableness, optimum development of water resources in the public interest, and full economic development. Idaho Const. Art XV, § 7; Idaho Code § 42-226; CM Rules 20 and 42; *Schodde v. Twin Falls Land and Water Co.*, 224 U.S. 107 (1912); *American Falls* at 876-77, 154 P.3d at 447-48.

11. Here, the Director has established a methodology for determining material injury to members of the SWC. The methodology predicts material injury to RISD by taking the difference between RISD and the forecasted supply. At this time, with the recognition that the methodology is subject to adjustment and refinement, RISD will be equal to the historic demands associated with the BLY (2006/2008), and will be corrected during the season to account for variations in climate and water supply between the BLY and actual conditions.

12. The years 2000 through 2008 were used to select the initial BLY because it captured current irrigation practices in a dry climate. Based upon evaluation of the record, members of the SWC were exercising more reasonable efficiencies during this time period than during the 1990s when supplies were more plentiful and the climate more forgiving. During periods of drought when junior ground water users are subject to curtailment, members of the SWC should exercise reasonable efficiencies in order to promote the optimum utilization of the State's water resources. Idaho Cost. Art. XV, § 7; Idaho Code § 42-226; CM Rules 20 and 42.

13. Recognizing that climate and surface water supplies (natural flow and storage) are inherently variable, the Director's predictions of material injury to RISD and reasonable carryover are based upon the best available information and the best available science, in conjunction with the Director's professional judgment as the manager of the State's water resources. Recognizing his ongoing duty to administer the State's water resources, the Director should use available data, and consider new analytical methods or modeling concepts, to evaluate the methodology. As the process of predicting and evaluating material injury moves forward, and more data is developed, the methodology will be subject to adjustment and refinement.

14. If the Director predicts that the SWC will be materially injured, the consequence of that prediction is an obligation that must be borne by junior ground water users. If mitigation water in the amount of the projected RISD shortfall cannot be provided or optioned by junior ground water users to the satisfaction of the Director (*see Order on Petition for Judicial Review* at 19), the Director will curtail junior ground water users to make up any deficit. By requiring that junior ground water users provide or have options to acquire water in place during the season of need, the Director ensures that the SWC does not carry the risk of shortage to their supply. By not requiring junior ground water users to provide mitigation water until the time of need, the Director ensures that junior ground water users provide only the amount of water necessary to satisfy the reasonable in-season demand. All approved methods of mitigation shall be considered in the Director's review of projected RISD shortfall.

15. Unless there is reasonable certainty that junior ground water users can secure the predicted volume of water and provide that water at the time of need, the purpose of allowing junior ground water users to continue to divert by providing water for mitigation is defeated. The risk of shortage is then impermissibly shouldered by the SWC. Members of the SWC should have certainty entering the irrigation season that mitigation water will be provided at the time of need, or curtailment of junior ground water rights will be ordered at the start of the irrigation season. 16. Because climate and the supply that the SWC appropriated (natural flow and storage) are inherently variable, the Director cannot and should not insulate the SWC against all shortages. The Director can, however, protect the SWC against reasonably predicted shortages to RISD.

17. Currently, the USBR and USACE's Joint Forecast is the best predictive tool at the Director's disposal for predicting material injury to RISD. Given current forecasting techniques, the earliest the Director can predict material injury to RISD with reasonable certainty is soon after the Joint Forecast is issued in early April. By using one standard error of estimate, the Director purposefully underestimates the water supply that is predicted in the Joint Forecast. The Director further guards against RISD shortage by using the 2006/2008 BLY, which has above average ET, below average in-season precipitation, and above average growing degree days. The 2006/2008 average represents years in which water supply did not limit diversions. The Director's prediction of material injury to RISD is purposefully conservative. While it may ultimately be determined after final accounting that less water was owed than was provided, this is an appropriate burden for junior appropriators to carry. Idaho Cost. Art. XV, § 3; Idaho Code § 42-106.

18. Just as members of the SWC should have certainty at the start of the irrigation season that junior ground water users will be curtailed, in whole or in part, unless they provide the required volume of mitigation water, in whole or in part, junior ground water users should also have certainty entering the irrigation season that the predicted injury determination will not be greater than it is ultimately determined at the Time of Need (defined in footnote 8, supra). If it is determined at the time of need that the Director under-predicted the demand shortfall, the Director will not require that junior ground water users make up the difference, either through mitigation or curtailment. This determination is based upon the Director's discretion and his balancing of the principle of priority of right with the principles of optimum utilization and full economic development of the State's water resources. Idaho Const. Art. XV, § 3; Idaho Const. Art. XV, § 7; Idaho Code § 42-106; Idaho Code § 42-226. Because the methodology is based upon conservative assumptions and is subject to refinement, the possibility of under-predicting material injury is minimized and should lessen as time progresses. The methodology should provide both the SWC and junior ground water users certainty at the start of the irrigation season.

19. The Director will review, at the end of the season, the volume and efficiencies of application of surface water, the amount of mitigation water provided by junior ground water users, and may, in the exercise of his professional judgment, readjust the reasonable carryover shortfalls to reflect these considerations.

20. According to CM Rule 42.01.g, members of the SWC are entitled to maintain a reasonable amount of carryover storage water to minimize shortages in "future dry years." Guidance for determining reasonable carryover is also found in CM Rule 42.01.g: "In determining a reasonable amount of carry-over storage water, the Director shall consider the average annual rate of fill of storage reservoirs and the average annual carry-over for prior comparable water conditions and the projected water supply for the system."

21. While the right to reasonable carryover is provided by CM Rule 42.01.g, the Court in *American Falls* established that there are limitations upon that right:

At oral argument, one of the irrigation district attorneys candidly admitted that their position was that they should be permitted to fill their entire storage water right, regardless of whether there was any indication that it was necessary to fulfill current or future needs and even though the irrigation districts routinely sell or lease the water for uses unrelated to the original rights. This is simply not the law of Idaho. While the prior appropriation doctrine certainly gives pre-eminent rights to those who put water to beneficial use first in time, this is not an absolute rule without exception. As previously discussed, the Idaho Constitution and statutes do not permit waste and require water to be put to beneficial use or be lost. Somewhere between the absolute right to use a decreed water right and an obligation not to waste it and to protect the public's interest in this valuable commodity, lies an area for the exercise of discretion by the Director. This is certainly not unfettered discretion, nor is it discretion to be exercised without any oversight. That oversight is provided by the courts, and upon a properly developed record, this Court can determine whether that exercise of discretion is being properly carried out.

American Falls at 880, 154 P.3d at 451.

22. While CM Rule 42.01.g contemplates reasonable carryover for future dry years, the Hearing Officer determined that "requiring curtailment to reach beyond the next irrigation season involves too many variables and too great a likelihood of irrigation water being lost to irrigation use to be acceptable within the standards implied in *AFRD#2*." R. Vol. 37 at 7109-10. Therefore, a senior may only seek curtailment of juniors to provide reasonable carryover for a period of one year. *Id.* In his 2008 Final Order, former Director Tuthill accepted the recommendation of the Hearing Officer.

23. In its Order on Petition for Judicial Review, the court held that it was incorrect for the Director to categorically limit the right to carryover storage "for more than just the next season . . . ." Order on Petition for Judicial Review at 22. The court went on to say, however, that the Director, "in the exercise of his discretion, can significantly limit or even reject carry-over for multiple years based on the specific facts and circumstances of a particular delivery call. Ultimately, the end result may well be the same." *Id.* 

24. As discussed in the Findings of Fact, reasonable carryover is determined by projecting the water supply for the system. This is accomplished by projecting the 2002/2004 supply and the 2006/2008 demand. Next, the Director examines the average annual rate of fill of the storage rights held by members of the SWC to determine each entities' relative probability of fill. Finally, the Director examines the average annual carryover for prior comparable water conditions by reviewing Heise natural flow.

25. If, in the fall, the Director finds that a reasonable carryover shortfall exists, the Director will use the ESPA Model to determine the transient impacts of curtailment (year-to-year). The ESPA Model will be used to determine the yearly impacts of curtailment of junior ground water users, if curtailed from April 1 through March 31.<sup>12</sup> It is this volume of water that junior ground water users must provide or have optioned in the fall in order to start the subsequent irrigation season without an order of curtailment. All approved methods of mitigation shall be considered in the Director's review of reasonable carryover shortfall.

26. Recognizing that reservoirs space held by members of the SWC may fill, and in order to prevent the waste of water, junior ground water users are not required to provide the volume of reasonable carryover until after the Day of Allocation (defined in footnote 16, *infra*). Junior ground water users are obligated to provide reasonable carryover to the SWC until reservoir space held by the entities fills. If the reservoir space does not fill, the results of the simulated transient benefits of curtailment must be provided or optioned by junior ground water users in the fall. In addition, the Director will determine shortfalls to the SWC's reasonable carryover for the next irrigation season and use the ESPA Model to determine the transient volume of water that must be provided or optioned. This transient obligation is in addition to the subsequent year's transient obligation.

27. By modeling the impacts of curtailments until the reservoir space held by members of the SWC fills, junior ground water users have an accruing mitigation obligation. In this way, the Director is able to account for reasonable carryover for "future dry years." CM Rule 42.01.g.

28. The Director recognizes that his analysis of the obligation for reasonable carryover differs from his analysis for RISD obligations. In predicting RISD shortages, the Director is able to premise his determination on the Joint Forecast. The Director requires junior ground water users to provide the entire RISD shortage because the Joint Forecast allows determination of material injury with reasonable certainty.

29. In the fall of the subsequent irrigation season, the Director cannot, with reasonable certainty, predict material injury to reasonable carryover. As found by the Hearing Officer, "Anticipating the next season of need is closer to faith than science." R. Vol. 37 at 7109. Because of the uncertainty associated with this prediction, and in the interest of balancing priority of right with optimum utilization and full economic development of the State's water resources, Idaho Const. Art. XV, § 3; Idaho Const. Art. XV, § 7; Idaho Code § 42-106; Idaho Code § 42-226, the Director will use the ESPA Model to simulate transient curtailment of the

<sup>&</sup>lt;sup>12</sup> Version 1.1 of the ESPA Model runs on six-month stress periods. Because an irrigation season is nine months long, simulating curtailment for a period of six months would under estimate the impacts of curtailment and unreasonably shift the risk of shortage to the SWC. Because version 1.1 of the ESPA Model cannot simulate curtailment for nine months, it is appropriate to simulate curtailment for one year, as opposed to six months. Because the methodology is subject to refinement, this determination may be revisited if the stress periods are changed in subsequent versions of the model.

projected reasonable carryover shortage. By requiring that junior ground water users provide water or have options in place in the fall of the subsequent irrigation season in the amount of the first year of curtailment (accruing from season-to-season until reservoir space fills), the Director ensures that a certain volume of water will be carried over from one season to the next. This allows the SWC to plan for the coming irrigation season, and places the risk of reasonable shortage on junior ground water users. In light of the unpredictable nature of the determination of material injury to reasonable carryover, the use of the ESPA Model imposes a reasonable burden on junior ground water users.

#### ORDER

Based upon and consistent with the Findings of Fact and Conclusions of Law, the Director hereby orders that, for purposes of determining material injury to reasonable in-season demand and reasonable carryover, the following steps will be taken:

1. <u>Step 1</u>: By April 1, members of the SWC will provide electronic shape files to the Department delineating the total irrigated acres within their water delivery boundary or confirm in writing that the existing electronic shape file from the previous year has not varied by more than 5%; provided that the total acreage count does not exceed the number of acres to be irrigated within the decreed place of use. Because the SWC members can best determine the irrigated acres within their service area, the SWC should be responsible for submitting the information to the Department. If this information is not timely provided, the Department will determine the total irrigated acres based upon past year cropping patterns and current satellite and/or aerial imagery. If an SWC member fails or refuses to identify the number of irrigated acres as being irrigated if there is uncertainty about whether the acres are or will be irrigated during the upcoming irrigation season. The Department will publish electronic shape files for each member of the SWC for the current water year for review by the parties. In determining the total irrigated acreage, the Department will account for supplemental ground water use.

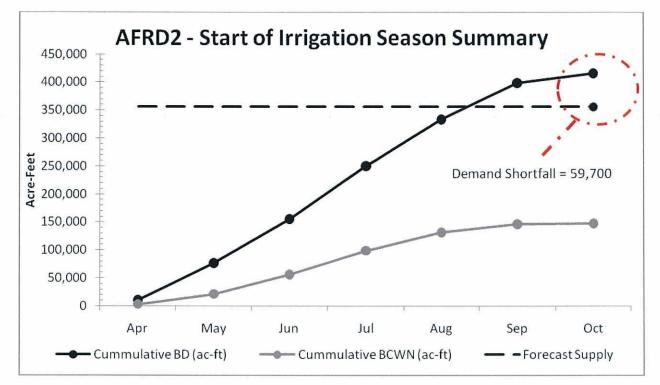
2. Beneficial use cannot occur on lands that are not described in the SWC's water rights. If, however, the acreage count is under reported by more than five percent of the irrigated acreage limit of the water right, then an assessment must be made of the impact of this reduction in use of the water right on any mitigation requirement.

3. <u>Step 2</u>: Starting at the beginning of April, the Department will calculate the cumulative CWN volume for all land irrigated with surface water within the boundaries of each member of the SWC.

• Volumetric values of CWN will be calculated using ET and precipitation values from the USBR's AgriMet program, irrigated areas provided by each entity, and crop distributions based on NASS data.

• Cumulative in-season CWN values will be calculated for each member of the SWC, approximately once a month.

4. <u>Step 3</u>: Typically within the first two weeks of April, the USBR and USACE issue their Joint Forecast that predicts an unregulated inflow volume at the Heise Gage for the period April 1 through July 31. Within fourteen (14) days after issuance of the Joint Forecast, the Director will predict and issue an April Forecast Supply for the water year and will compare the April Forecast Supply to the baseline demand ("BD") to determine if a demand shortfall ("DS") is anticipated for the upcoming irrigation season. A separate April Forecast Supply and DS will be determined for each member of the SWC. See below for an example.<sup>13</sup>



AFRD2 Start of Irrigation Season Summary, Initial Demand Shortfall Prediction.

5. <u>Step 4</u>: If the April DS is greater than the reasonable carryover shortfall from the previous year, junior ground water users will be required to establish, to the satisfaction of the Director, their ability to secure and provide a volume of storage water or to conduct other approved mitigation activities that will provide water to the injured members of the SWC equal to the difference of the April projected demand shortfall and reasonable carryover shortfall, for all injured members of the SWC. If junior ground water users fail or refuse to provide this

<sup>&</sup>lt;sup>13</sup> For the purposes of the illustrative example, AFRD2 was selected as the water user, a dry year was selected as the irrigation season, and 2006/2008 was selected as the BLY. Forecast supply was calculated utilizing historic natural flow and historic reservoir storage data.

information by May 1, or within fourteen (14) days from issuance of the values set forth in Step 3, whichever is later in time, the Director will issue an order curtailing junior ground water users.<sup>14</sup> Modeled curtailment shall be consistent with previous Department efforts. The ESPA Model will be run to determine the priority date necessary to produce the necessary volume within the model boundary of the ESPA. However, because the Director can only curtail junior ground water rights within the area of common ground water supply, CM Rule 50.01, junior ground water users will be required to meet the volumetric obligation within the area of common ground water supply, not the full model boundary.

6. If, at any time prior to the Director's final determination of the April Forecast Supply, the Director can determine with certainty that any member of the SWC has diverted more natural flow than predicted, or has accrued more storage than predicted, the Director will revise his initial, projected demand shortfall determination.

7. If there is no projected demand shortfall in the April Forecast Supply, steps 5, 6, 7, and 8 will not be implemented for in-season purposes.

8. <u>Step 5</u>: If the storage allocations held by members of the SWC fill, there is no reasonable carryover shortfall. If the storage allocations held by members of the SWC do not fill, within fourteen (14) days following the publication of Water District 01's initial storage report, which typically occurs soon after the Day of Allocation,<sup>15</sup> the volume of water secured by junior ground water users to fulfill the reasonable carryover shortfall shall be made available to injured members of the SWC. The amount of reasonable carryover to be provided shall not exceed the empty storage space on the Day of Allocation for that entity. If water is owed in addition to the reasonable carryover shortfall volume, this water shall be provided to members of the SWC at the Time of Need, described below. The Time of Need will be no earlier than the Day of Allocation.

9. <u>Step 6</u>: Approximately halfway through the irrigation season, but following the events described in Step 5, the Director will, for each member of the SWC: (1) evaluate the actual crop water needs up to that point in the irrigation season; (2) estimate the Time of Need date;<sup>16</sup> and (3) issue a revised Forecast Supply.

10. This information will be used to recalculate RISD and adjust the projected DS for each member of the SWC. RISD will be calculated utilizing the project efficiency, baseline

<sup>&</sup>lt;sup>14</sup> This presumes that any reasonable carryover obligation has been met, and that junior ground water users are not already under prior curtailment from deficiencies in meeting the previous year's obligation.

<sup>&</sup>lt;sup>15</sup> The Day of Allocation is the time in the irrigation season when the Water District 01 watermaster is able to issue allocations to storage space holders after the reservoir system has achieved its maximum physical fill, maximum water right accrual, and any excess spill past Milner Dam has ceased. Tr. p. 902, lns. 7-25; p. 903, lns. 1-10.

<sup>&</sup>lt;sup>16</sup> At the earliest established Time of Need for any member of the SWC, junior ground water users are required to provide remaining mitigation to all materially injured members of the SWC.

demand, and the cumulative actual crop water need determined up to that point in the irrigation season. The Director will then issue revised RISD and DS values.

11. If the Director determines that the estimated Time of Need is reasonably certain, Step 7 will not be implemented for in-season purposes.

12. <u>Step 7</u>: Shortly before the estimated Time of Need, but following the events described in Steps 5 and 6, the Director will, for each member of the SWC: (1) evaluate the actual crop water needs up to that point in the irrigation season; (2) issue a revised Forecast Supply; and (3) establish the Time of Need.

13. This information will be used to recalculate RISD and adjust the projected DS for each member of the SWC. RISD will be calculated utilizing the project efficiency, baseline demand, and the cumulative actual crop water need determined up to that point in the irrigation season. The Director will then issue revised RISD and DS values.

14. <u>Step 8</u>: At the Time of Need, junior ground water users are required to provide the lesser of the two volumes<sup>17</sup> from Step 4 (May 1 secured water) and the RISD volume calculated at the Time of Need. If the calculations from steps 6 or 7 indicate that a volume of water necessary to meet in-season projected demand shortfalls is greater than the volume from Step 4, no additional water is required.

15. The Director will review, at the end of the season, the volume and efficiencies of application of surface water, the amount of mitigation water provided by junior ground water users, and may, in the exercise of his professional judgment, readjust the reasonable carryover shortfalls to reflect these considerations.

16. <u>Step 9</u>: Following the end of the irrigation season (on or before November 30), the Department will determine the total actual volumetric demand and total actual crop water need for the entire irrigation season. This information will be used for the analysis of reasonable carryover shortfall, selection of future baseline years, and for the refinement and continuing improvement of the method for future use.

17. On or before November 30, the Department will publish estimates of actual carryover and reasonable carryover shortfall volumes for all members of SWC. These estimates will be based on but not limited to the consideration of the best available water diversion and storage data from Water District 01, return flow monitoring, comparative years, and RISD. These estimates will establish the obligation of junior ground water users in providing water to the SWC for reasonable carryover shortfall. Fourteen (14) days following the publication by the Department of reasonable carryover short fall obligations, junior ground water users will be

<sup>&</sup>lt;sup>17</sup> This refers to the overall volume for the entire estimate. While the overall volume predicted at the start of the season represents with certainty the upper bounds of water that junior ground water users will need to provide to members of the SWC, values predicted at the start of the season may adjust up or down at the time of mid-season re-evaluation.

required to establish, to the satisfaction of the Director, their ability to provide a volume of storage water or to conduct other approved mitigation activities that will provide water to the injured members of the SWC equal to the reasonable carryover shortfall for all injured members of the SWC. If junior ground water users cannot provide this information, the Director will issue an order curtailing junior ground water rights.

18. Step 10: As an alternative to providing the full volume of reasonable carryover shortfall established in Step 9, junior ground water users can request that the Department model the transient impacts of the proposed curtailment based on the Department's water rights data base and the ESPA Model. The modeling effort will determine total annual reach gain accruals due to curtailment over the period of the model exercise. See R. Vol. 8 at 1386-87. In the year of injury, junior ground water users would then be obligated to provide the accrued volume of water associated with the first year of the model run. See id. at 1404, ¶ 5. In each subsequent year, junior ground water users would be required to provide the respective volume of water associated with reach gain accruals for that respective year, until such time as the reservoir storage space held by members of the SWC fills, or the entire volume of water from Step 9 less any previous accrual payments is provided. See id. at 1404, ¶ 6. Modeled curtailment shall be consistent with previous Department efforts. The ESPA Model will be run to determine the priority date necessary to produce the required volume within the model boundary of the ESPA. However, because the Director can only curtail junior ground water rights within the area of common ground water supply, CM Rule 50.01, junior ground water users will be required to meet the volumetric obligation within the area of common ground water supply, not the full model boundary.

IT IS FURTHER ORDERED that the amended Final Order supersedes the Final Order issued April 7, 2010 and the Amended Final Order issued June 16, 2010.

IT IS FURTHER ORDERED that pursuant to sections 67-5270 and 67-5272, Idaho Code, any party aggrieved by the final order or orders previously issued by the Director in this matter may appeal the final order and all previously issued orders in the matter to district court by filing a petition in the district court of the county in which a hearing was held, the final agency action was taken, the party seeking review of the order resides, or the real property or personal property that was the subject of the agency action is located. The appeal must be filed within twenty-eight (28) days: (a) of the service date of the final order; (b) of an order denying petition for reconsideration; or (c) the failure within twenty-one (21) days to grant or deny a petition for reconsideration, whichever is later. *See* Idaho Code § 67-5273. The filing of an appeal to district court does not in itself stay the effectiveness or enforcement of the order under appeal.

Dated this 23 day of June, 2010.

ary Spackman

GARY SPACKMAI Interim Director

Second Amended Final Order Regarding Methodology for Determining Material Injury to Reasonable In-Season Demand and Reasonable Carryover - Page 38

# CERTIFICATE OF SERVICE

I HEREBY CERTIFY that on this 234 day of June, 2010, the above and foregoing, was served by the method indicated below, and addressed to the following:

Honorable John M. Melanson Idaho Court of Appeals P.O. Box 83720 Boise, ID 83720-0101	<ul> <li>U.S. Mail, postage prepaid</li> <li>Hand Delivery</li> <li>Overnight Mail</li> <li>Facsimile</li> <li>Email</li> </ul>
John K. Simpson BARKER ROSHOLT & SIMPSON, LLP P.O. Box 2139 Boise, ID 83701 jks@idahowaters.com	<ul> <li>U.S. Mail, postage prepaid</li> <li>Hand Delivery</li> <li>Overnight Mail</li> <li>Facsimile</li> <li>Email</li> </ul>
Travis L. Thompson Paul L. Arrington BARKER ROSHOLT & SIMPSON, LLP P.O. Box 485 Twin Falls, ID 83303 <u>tlt@idahowaters.com</u> pla@idahowaters.com	<ul> <li>U.S. Mail, postage prepaid</li> <li>Hand Delivery</li> <li>Overnight Mail</li> <li>Facsimile</li> <li>Email</li> </ul>
C. Thomas Arkoosh CAPITOL LAW GROUP, PLLC P.O. Box 32 Gooding, ID 83339 <u>tarkoosh@capitollawgroup.net</u>	<ul> <li>U.S. Mail, postage prepaid</li> <li>Hand Delivery</li> <li>Overnight Mail</li> <li>Facsimile</li> <li>Email</li> </ul>
W. Kent Fletcher FLETCHER LAW OFFICE P.O. Box 248 Burley, ID 83318 wkf@pmt.org	<ul> <li>U.S. Mail, postage prepaid</li> <li>Hand Delivery</li> <li>Overnight Mail</li> <li>Facsimile</li> <li>Email</li> </ul>
Candice M. McHugh RACINE OLSON 101 Capitol Blvd., Ste. 208 Boise, ID 83702 <u>cmm@racinelaw.net</u>	<ul> <li>U.S. Mail, postage prepaid</li> <li>Hand Delivery</li> <li>Overnight Mail</li> <li>Facsimile</li> <li>Email</li> </ul>

Randall C. Budge Thomas J. Budge RACINE OLSON P.O. Box 1391 Pocatello, ID 83204-1391 <u>rcb@racinelaw.net</u> tjb@racinelaw.net	<ul> <li>U.S. Mail, postage prepaid</li> <li>Hand Delivery</li> <li>Overnight Mail</li> <li>Facsimile</li> <li>Email</li> </ul>
Kathleen Carr US Dept. Interior 960 Broadway Ste 400 Boise, ID 83706 <u>kathleenmarion.carr@sol.doi.gov</u>	<ul> <li>U.S. Mail, postage prepaid</li> <li>Hand Delivery</li> <li>Overnight Mail</li> <li>Facsimile</li> <li>Email</li> </ul>
David W. Gehlert Natural Resources Section Environment and Natural Resources Division U.S. Department of Justice 1961 Stout Street, 8 <sup>th</sup> Floor Denver, CO 80294 <u>david.gehlert@usdoj.gov</u>	<ul> <li>U.S. Mail, postage prepaid</li> <li>Hand Delivery</li> <li>Overnight Mail</li> <li>Facsimile</li> <li>Email</li> </ul>
Matt Howard US Bureau of Reclamation 1150 N Curtis Road Boise, ID 83706-1234 mhoward@pn.usbr.gov	<ul> <li>U.S. Mail, postage prepaid</li> <li>Hand Delivery</li> <li>Overnight Mail</li> <li>Facsimile</li> <li>Email</li> </ul>
Sarah A. Klahn WHITE JANKOWSKI 511 16 <sup>th</sup> St., Ste. 500 Denver, CO 80202 <u>sarahk@white-jankowski.com</u>	<ul> <li>U.S. Mail, postage prepaid</li> <li>Hand Delivery</li> <li>Overnight Mail</li> <li>Facsimile</li> <li>Email</li> </ul>
Dean A. Tranmer City of Pocatello P.O. Box 4169 Pocatello, ID 83205 <u>dtranmer@pocatello.us</u>	<ul> <li>U.S. Mail, postage prepaid</li> <li>Hand Delivery</li> <li>Overnight Mail</li> <li>Facsimile</li> <li>Email</li> </ul>
Michael C. Creamer Jeffrey C. Fereday GIVENS PURSLEY LLP P.O. Box 2720 Boise, ID 83701-2720 <u>mcc@givenspursley.com</u> jcf@givenspursley.com	<ul> <li>U.S. Mail, postage prepaid</li> <li>Hand Delivery</li> <li>Overnight Mail</li> <li>Facsimile</li> <li>Email</li> </ul>

William A. Parsons Parsons, Smith & Stone, LLP P.O. Box 910 Burley, ID 83318 wparsons@pmt.org	<ul> <li>U.S. Mail, postage prepaid</li> <li>Hand Delivery</li> <li>Overnight Mail</li> <li>Facsimile</li> <li>Email</li> </ul>
Lyle Swank IDWR—Eastern Region 900 N. Skyline Drive Idaho Falls, ID 83402-6105 <u>lyle.swank@idwr.idaho.gov</u>	<ul> <li>U.S. Mail, postage prepaid</li> <li>Hand Delivery</li> <li>Overnight Mail</li> <li>Facsimile</li> <li>Email</li> </ul>
Allen Merritt Cindy Yenter IDWR—Southern Region 1341 Fillmore St., Ste. 200 Twin Falls, ID 83301-3033 allen.merritt@idwr.idaho.gov cindy.yenter@idwr.idaho.gov	<ul> <li>U.S. Mail, postage prepaid</li> <li>Hand Delivery</li> <li>Overnight Mail</li> <li>Facsimile</li> <li>Email</li> </ul>

Sib Deborah J.

Deborah Gibson Administrative Assistant to the Director