# Historic observation targets

Stephen Hundt

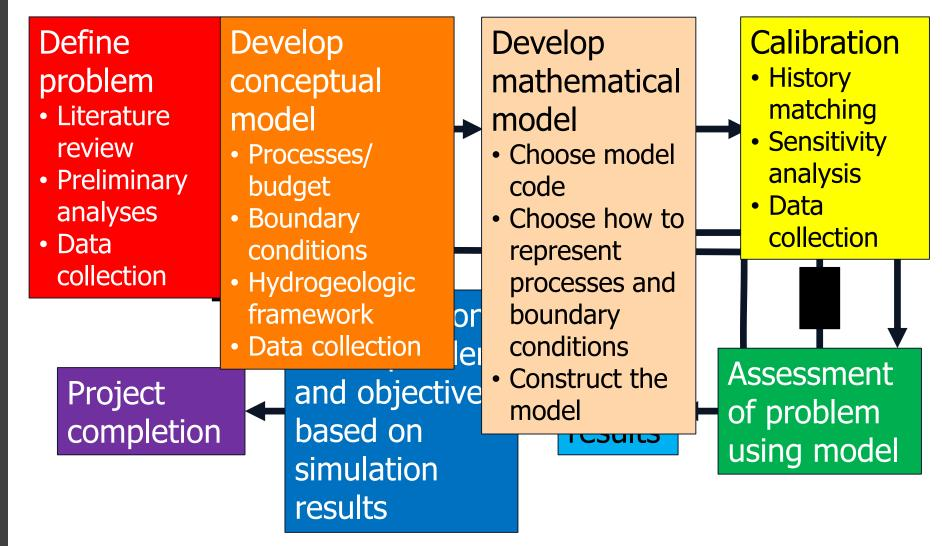


## Context



#### Where we are

### The modeling process



After Reilly (2001) TWRI 3,B8



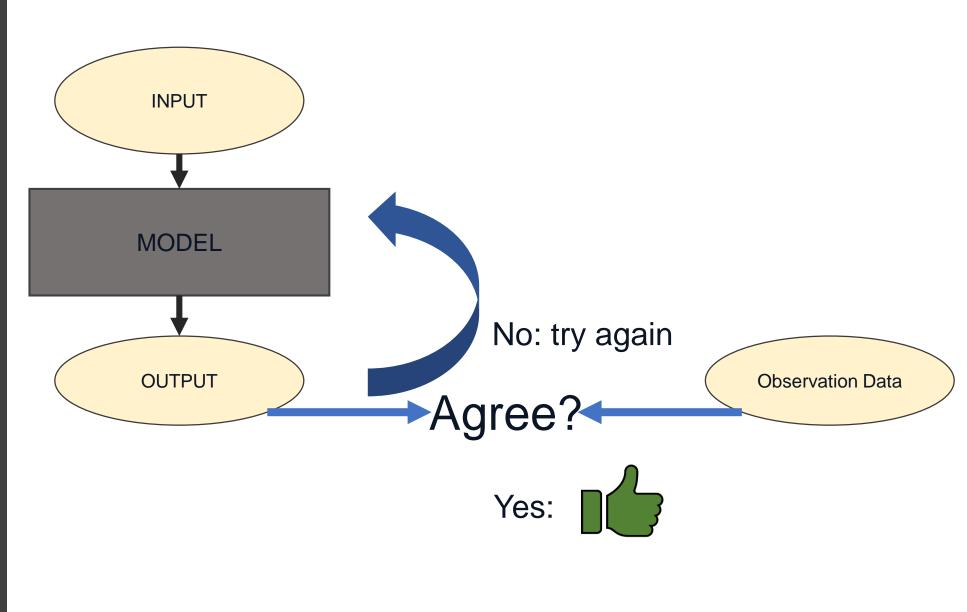




#### 'Reality Check'

Observation data:

- *Not* for defining model structure
- *Not* for defining boundary conditions
- History-matching (calibration)

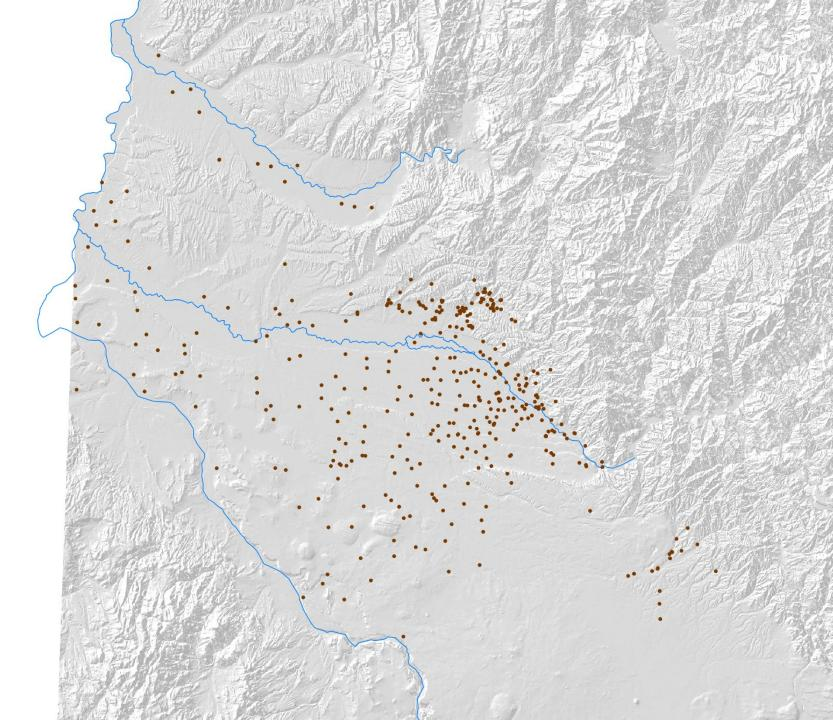




# Hydraulic heads

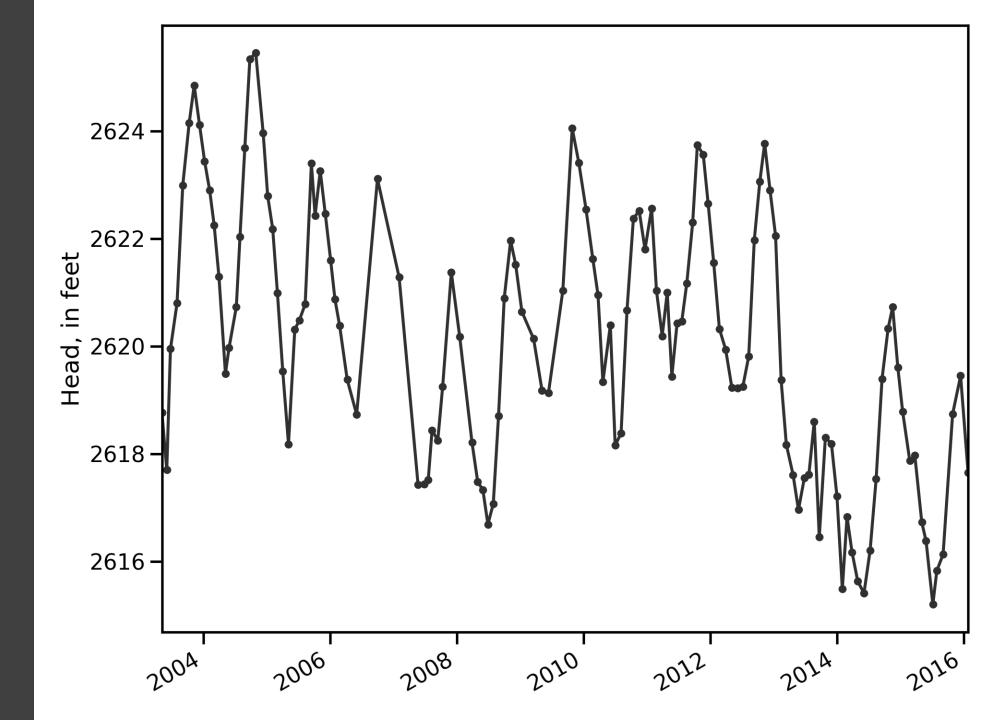


#### Hydraulic heads





#### Hydraulic heads

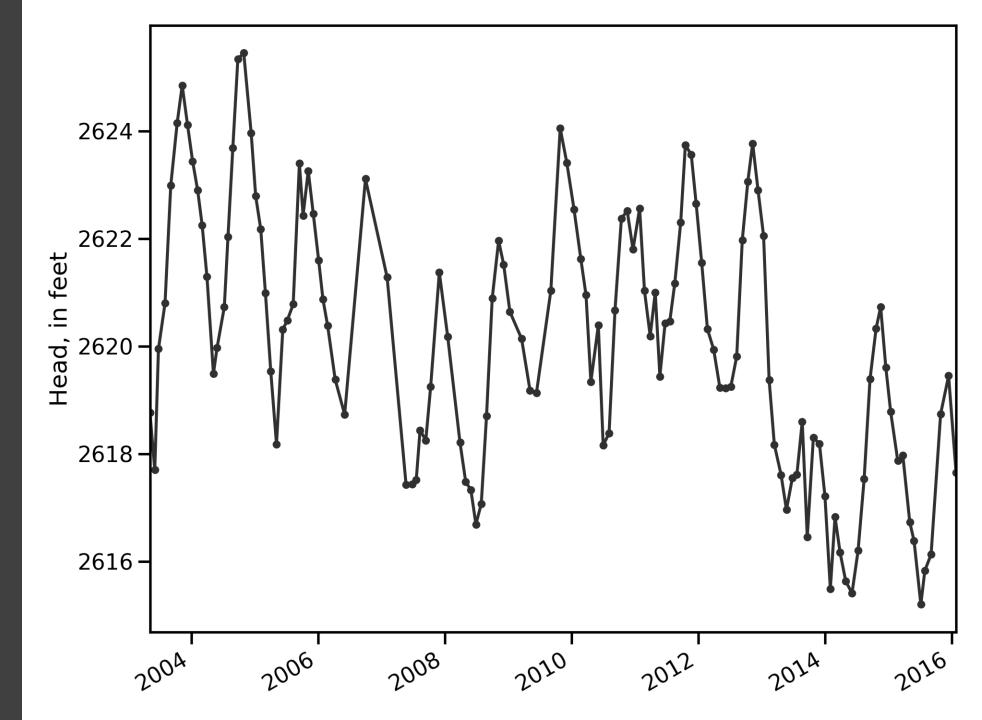




# Temporal head differences

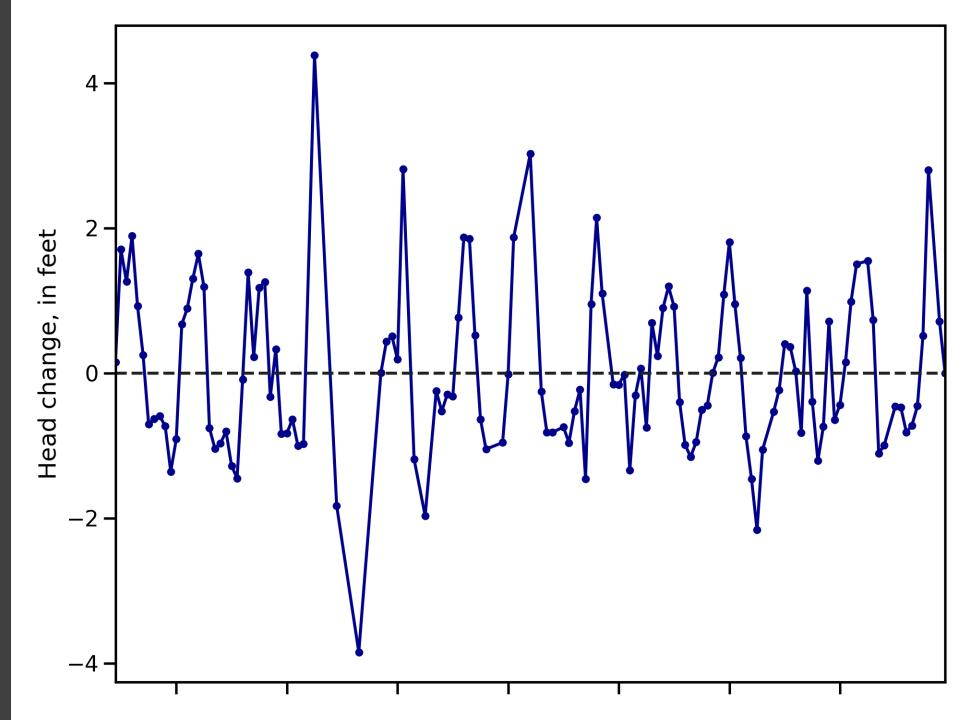


#### Temporal differences in heads



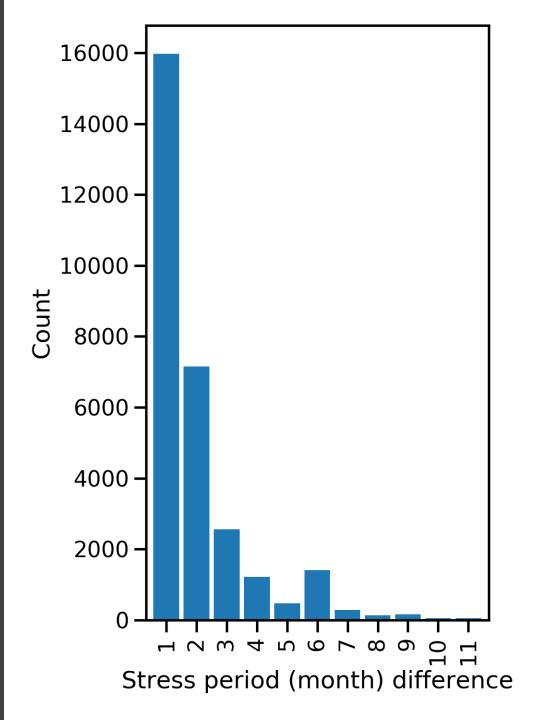


#### Temporal differences in heads



Science for a changing world

#### Temporal differences in heads

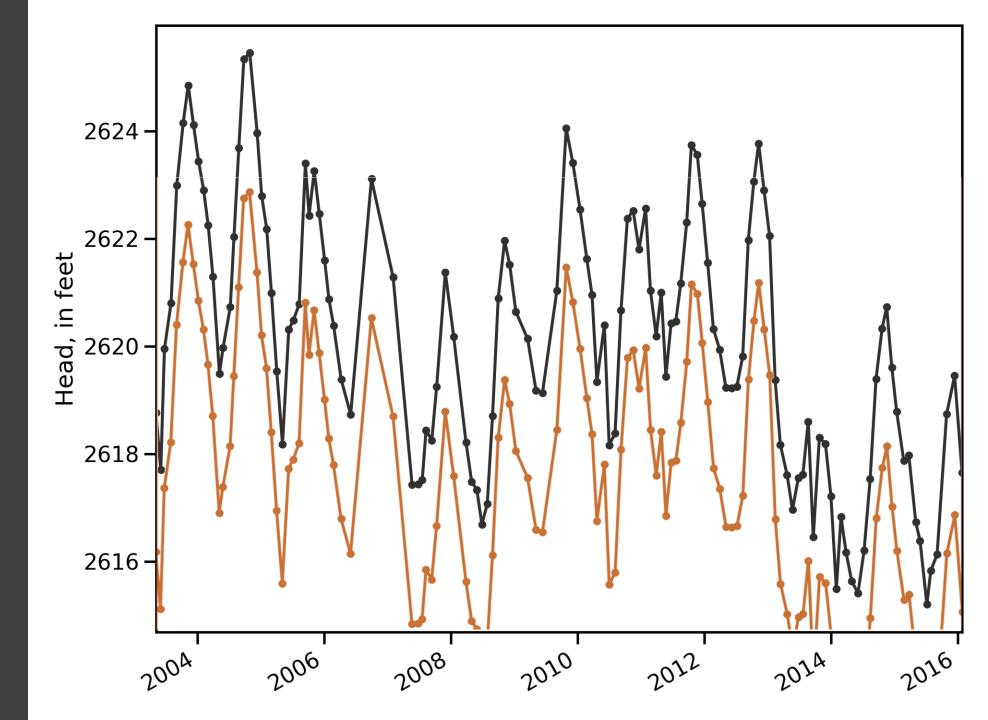




# Vertical head differences

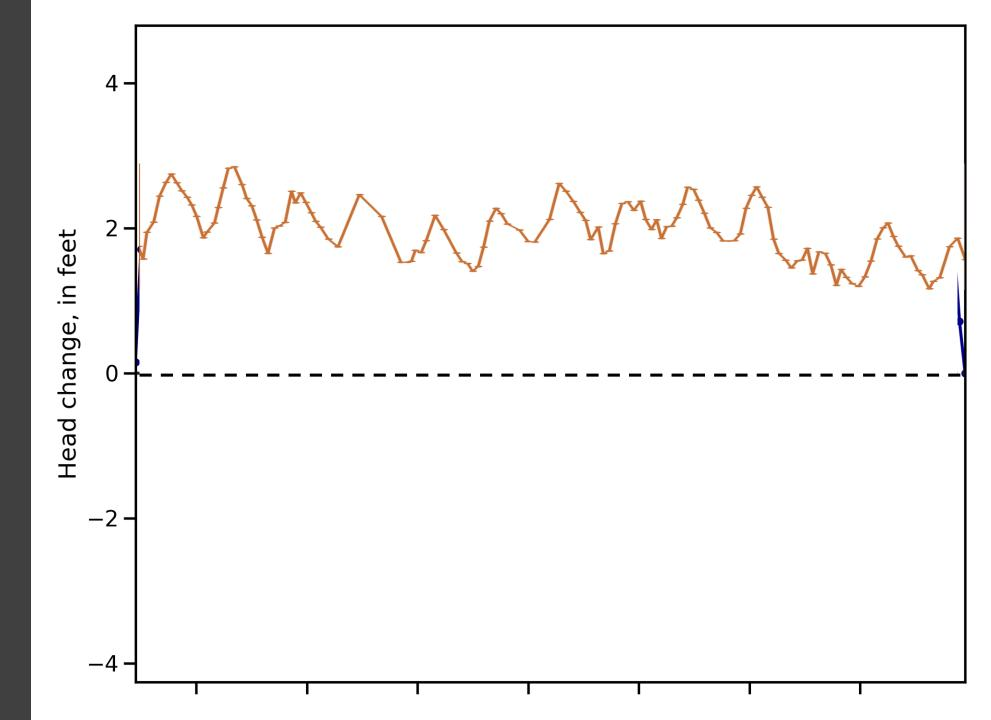


# Vertical head difference

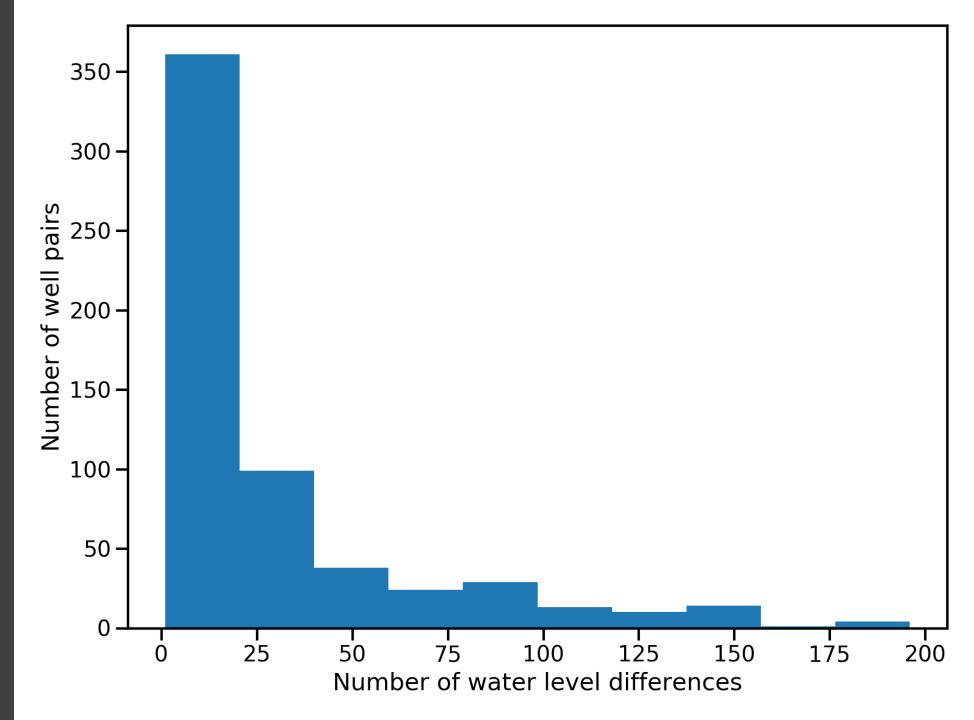




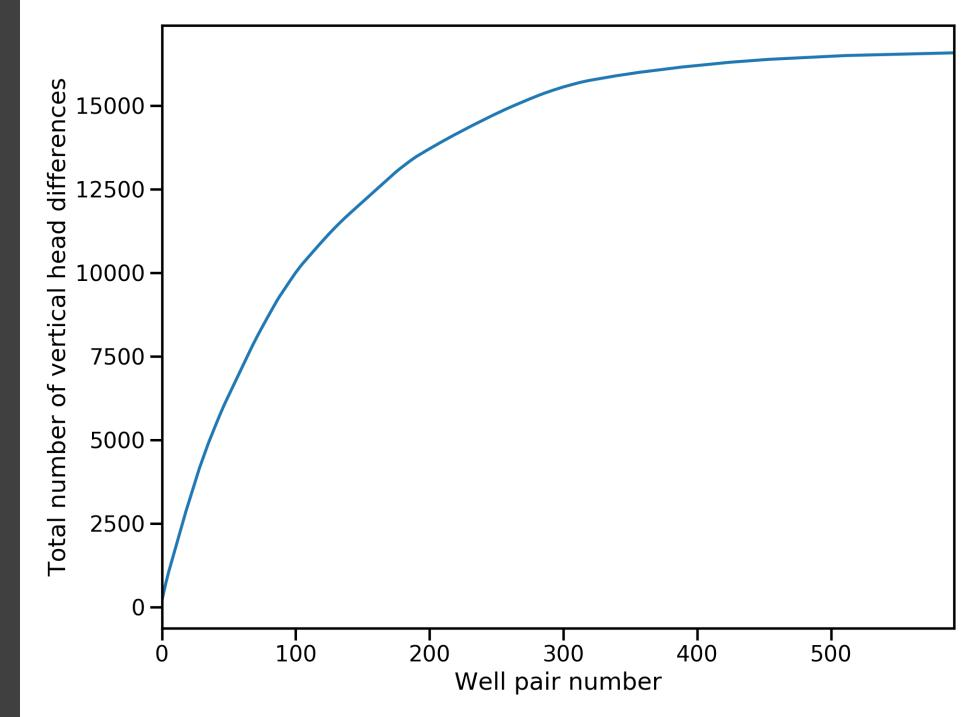
#### Vertical head difference



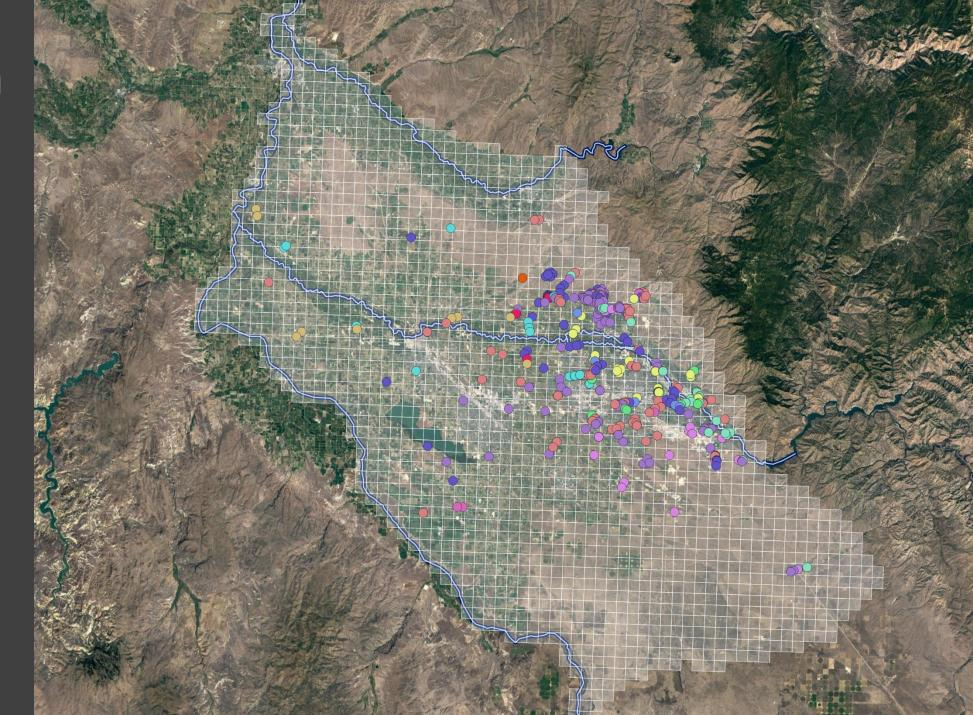




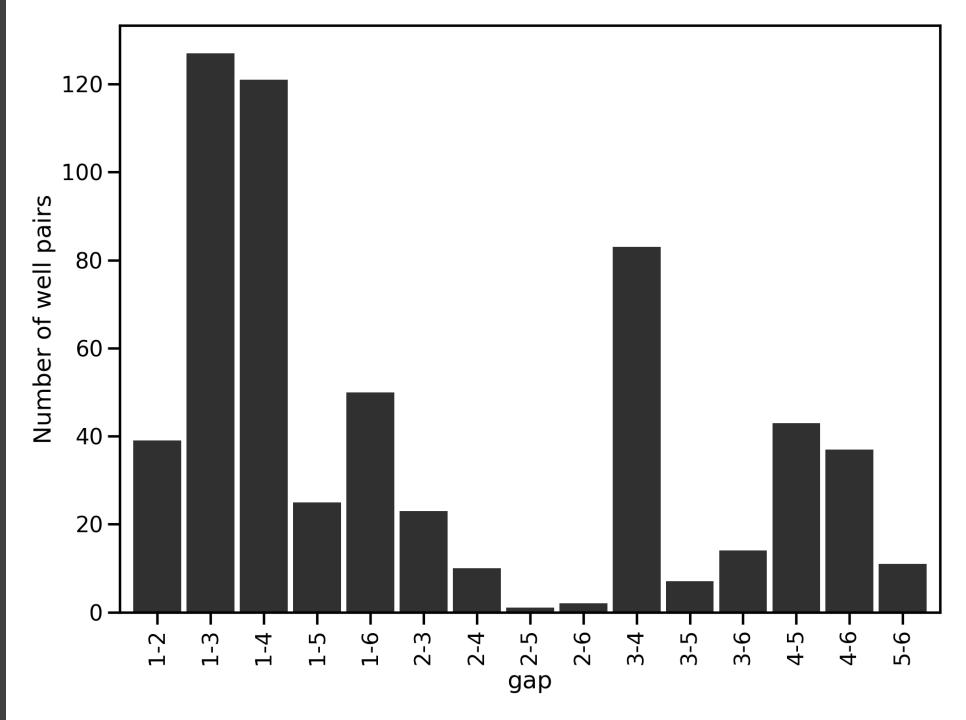
science for a changing world



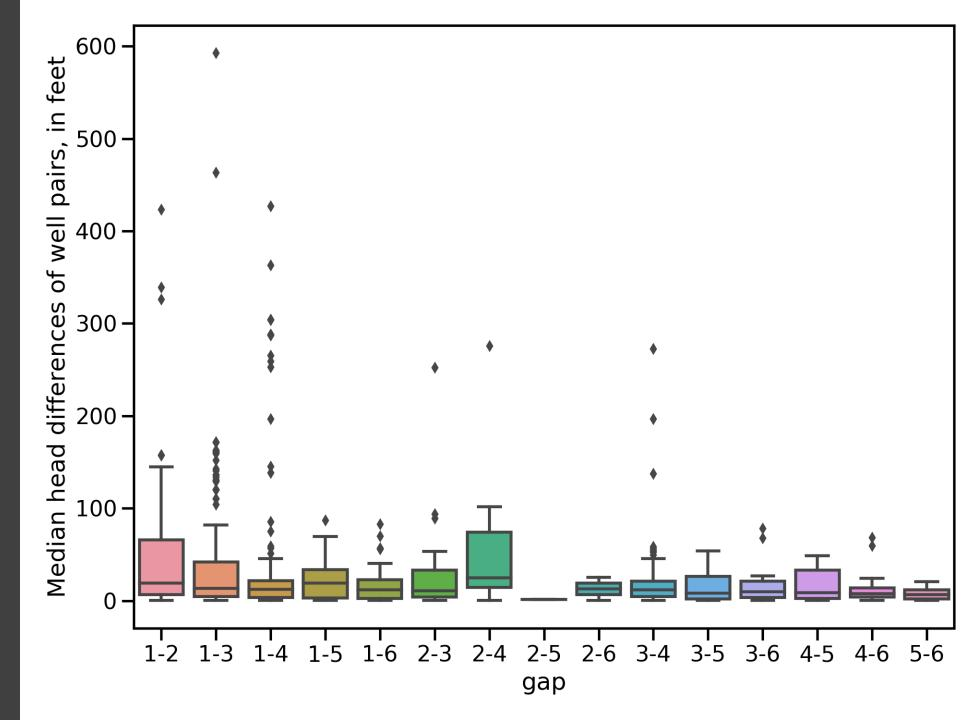
science for a changing world







science for a changing world

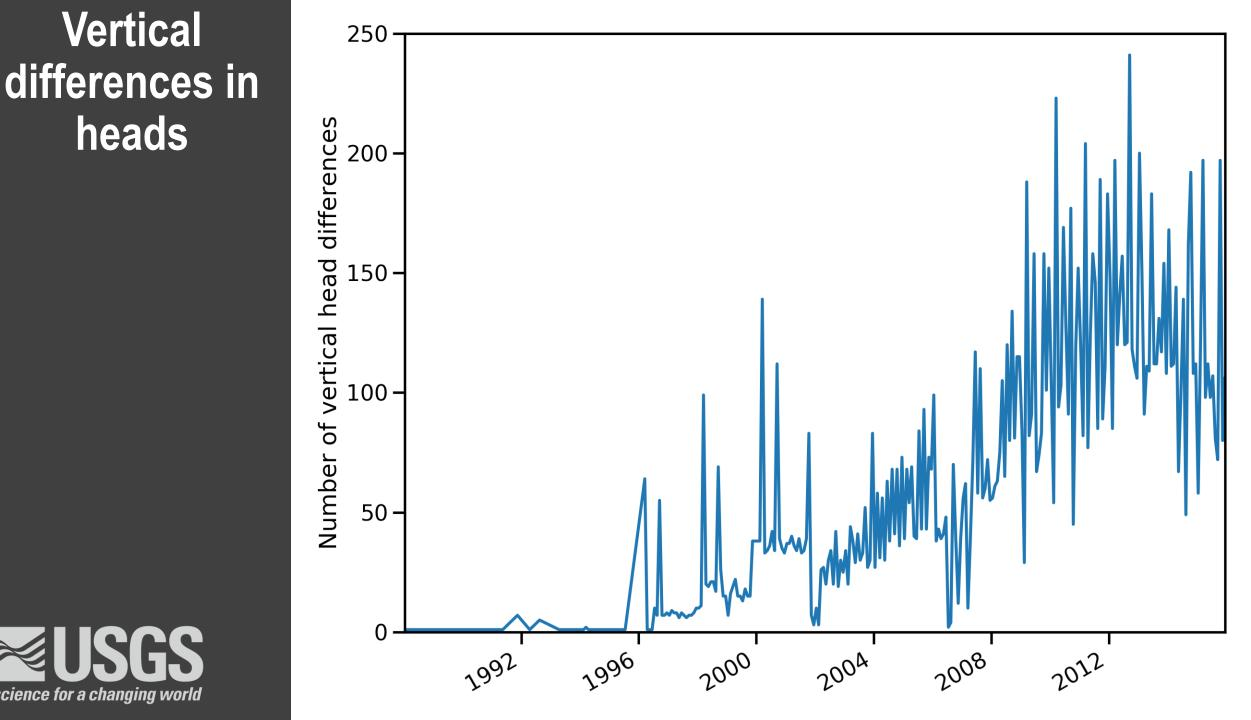


Science for a changing world



**Vertical** 

heads

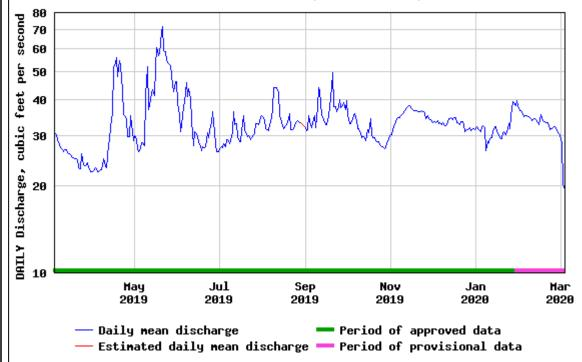


# **Drain Flux**



#### Drain discharge **Euses**

#### USGS 13210824 N MIDDLETON DRAIN (MILL SLOUGH) AT MIDDLETON ID







# Lake Lowell Flux



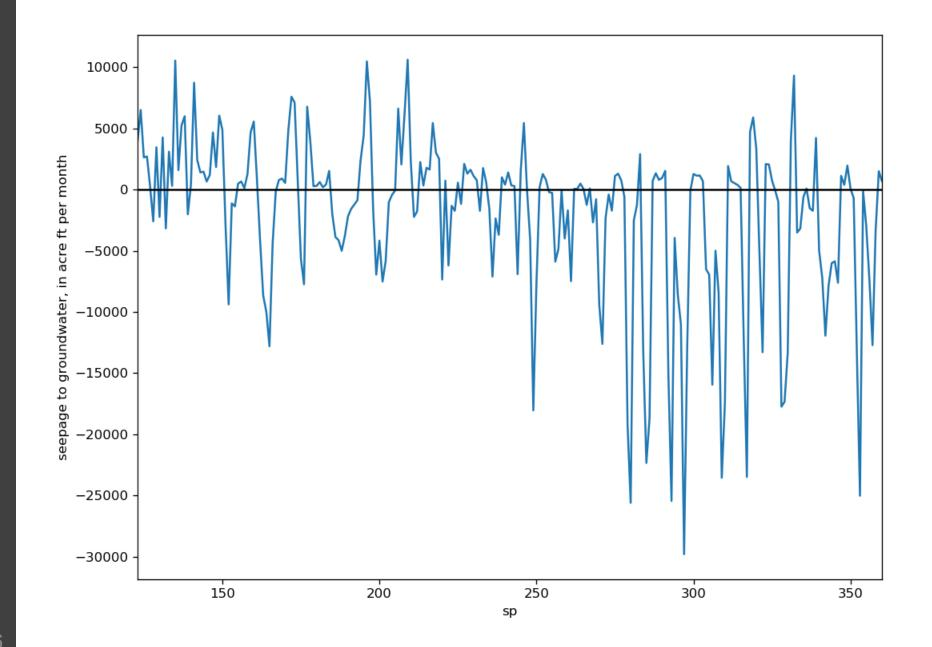
#### Lowell Seepage

Lake Lowell water budgets from Boise Project BOC

ET and seepage were lumped – ET calculated from water area and met data

- Seepage

science for a changing world



# **Others?**



### **Others??**

Calibration is iterative process

May add others if needed

#### **River fluxes**

Temporal differencing flux observations

Spatial differencing flux observations

Longer term trends



## Thanks for listening!

